

# Certification Page Regular and Emergency Rules

Revised June 2013

■ Emergency Rules (After completing all of Sections 1 and 2, proceed to Section 5 below)
▼ Regular Rules

30 Energy Lane	c. Ci	ty sper		d. Zip Code 82604	
Name of Contact Person		ntact Telephone Numb	er	02004	-
like Choma		7-473-3417	-		
Contact Email Address	*	h. Adoption			
Program		April 22, 20	114		
ame and Fish Commissio	n - Hunting				
Rule Type and Informa	ttion: For each chapter listed, indicate if the rule is New, Ame	ended, or Repealed.			No.
	ed Act numbers and years enacted: CH 15 - H	A	2013		
	Short Title, and Rule Type of Each Chapter being Creat				
•	official form for more than 10 chapters, and attach it to this	•			
Chapter Number:	Short Title:		☐ New	✓ Amended	Repealed
2	General Hunting Regulation				
Chapter Number: 5	Short Title: Antelope Hunting Seasons		☐ New	✓ Amended	Repealed
Chapter Number:	Short Title:		New	✓ Amended	Repealed
6	Deer Hunting Seasons	I Lavido			
Chapter Number:	Short Title:		New	✓ Amended	Repealed
7	Elk Hunting Seasons				
Chapter Number:	Short Title:		☐ New	✓ Amended	Repealed
8 Chapter Number:	Moose Hunting Seasons Short Title:		New	✓ Amended	Repealed
9	Bighorn Sheep and Mountain Goat H	unting Seasons	☐ IdeM	Amended	☐ Kehesier
Chapter Number:	Short Title:		☐ New	✓ Amended	Repealed
11	Upland Game Bird and Small Game I	lunting Seasons	1000		
Chapter Number:	Short Title:		☐ New	☐ Amended	Repealed
12	Blue and Ruffed Grouse Hunting Sea	sons		T A seeded	[7] Consoled
Chapter Number: 13	Short Title: Partridge Hunting Seasons		☐ New	☐ Amended	
			✓ New	✓ Amended	Repealed
Chapter Number:	Short Title:				

3. State Government Notice of In	tended Rulemakii	ng						
Date on which the Notice of Intent containing a     W.S. 16-3-103(a) was filed with the Secretary		February 14, 2	014					
b. Date on which the Notice of Intent and proposed rules in strike and underscore format and a clean copy were provided to the Legislative Service Office:  February 14, 2014								
c. Date on which the Notice of Intent and proposed rules in strike and underscore format and a clean copy were provided to the Attorney General:  February 14, 2014								
4. Public Notice of Intended Rule	making							
a. Notice was mailed 45 days in advance to all pe	ersons who made a timely r	request for advance notice. V Yes	No □ N/A					
b. A public hearing was held on the proposed rule	es. 🗸 Yes 🔲 No							
Date: See attached.	Time: C	Dity:	Location:					
5. Final Filing of Rules								
Date on which the Certification Page with origin     Attorney General's Office for the Governor'	_	es were sent to the April 28, 20	14					
b. Date on which final rules were sent to the Legi	slative Service Office:	April 28,	2014					
c. Date on which a PDF of the final rules was elec	ctronically sent to the Secre	etary of State: April 28,	2014					
6. Agency/Board Certification								
The undersigned certifies that the foregoing	information is correct.							
Signature of Authorized Individual (Blue ink as per Rules on Rules, Section 7)	Reclared to	Loude						
Printed Name of Signatory	Richard Kloud	da						
Signatory Title	President							
Date of Signature	April 22, 2014	ŀ						
7. Governor's Certification								
Are within the scope of the statute     Appear to be within the scope of     Are necessary and that I concur in	ory authority delegated to the legislative purpose o	of the statutory authority; and, if emerg	ency rules,					
Therefore, I approve the same.								
Governor's Signature								
Date of Signature		U. 77 100 400 4						

Attorney General: 1. Statement of Reasons; 2. Original Certification Page; 3. Summary of Comments (regular rules); 4. Hard copy of rules: clean and strike/underscore; and 5. Memo to Governor documenting emergency (for emergency rules only).

<u>LSO</u>: 1. Statement of Reasons; 2. Copy of Certification Page; 3. Summary of Comments (regular rules); 4. Hard copy of rules: clean and strike/underscore; 5. Electronic copy of rules: clean and strike/underscore; and 6. Memo to Governor documenting emergency (for emergency rules only).

SOS: 1. PDF of clean copy of rules; and 2. Hard copy of Certification Page as delivered by the AG.



### **Additional Rule Information**

Revised June 2013

. General Information					
	epartment				
Agency/Board Address 1030 Energy Lane		c. City Casper		d. Zip Code 82604	
Name of Contact Person			ber	1.	y Daniel
		307-473-3417	0		I more V
	2				
Same and Fish Commission - Hu	ınting				
. Rule Information, Cont.					
METER CONTROL OF	And the second second second second	ng Created/Amended/Reper			100111
Chapter Number: 17	Short Title: Small Game Hunting Seasor	is	☐ New	Amended	■ Repealed
Chapter Number: 18	Short Title: Pheasant Hunting Seasons		☐ New	☐ Amended	Repealed
Chapter Number: 19	Short Title: Sharp-Tailed Grouse Hunting	g Seasons	New	Amended	■ Repealed
Chapter Number: 20	Short Title: Wild Turkey Fall and Spring I	Hunting Seasons	New	Amended	Repealed
Chapter Number: 24	Short Title: Mountain Goat Hunting Seas	ons	New	Amended	■ Repealed
Chapter Number: 39	Short Title:		New	Amended	Repealed
Chapter Number: 48	Short Title:		New	Amended	Repealed
Chapter Number:	Short Title:		☐ New	☐ Amended	Repealed
Chapter Number:	Short Title:		New	Amended	Repealed
Chapter Number:	Short Title:		New	Amended	Repealed
Chapter Number:	Short Title:	7	New	☐ Amended	Repealed
Chapter Number:	Short Title:		New	☐ Amended	Repealed
Chapter Number:	Short Title:		New	☐ Amended	Repealed
Chapter Number:	Short Title:		☐ New	☐ Amended	Repealed
Chapter Number:	Short Title:		New	☐ Amended	Repealed
Chapter Number:	Short Title:		New	☐ Amended	Repealed
Chapter Number:	Short Title:		New	Amended	Repealed
Chapter Number:	Short Title:		☐ New	☐ Amended	Repealed
Chapter Number:	Short Title:		☐ New	Amended	Repealed
Chapter Number:	Short Title:	. 900.7400	☐ New	Amended	Repealed
	Agency/Board Name Vyorning Garne and Fish D Agency/Board Address 1030 Energy Lane Name of Contact Person Aike Chorna Contact Email Address  Program Barne and Fish Commission - Ha Rule Information, Cont.  Provide the Chapter Number, Short Chapter Number: 17 Chapter Number: 18 Chapter Number: 19 Chapter Number: 20 Chapter Number: 39 Chapter Number: 48 Chapter Number: 48 Chapter Number: 48 Chapter Number: Chapter Number: 48 Chapter Number: 48 Chapter Number:	Agency/Board Name Wyoming Garme and Fish Department Agency/Board Address (030 Energy Lane Name of Contact Person Alike Choma Contact Email Address  Program Bame and Fish Commission - Hunting Provide the Chapter Number, Short Title, and Rule Type of Each Chapter bei Chapter Number: Short Title: Small Garme Hunting Seasons Chapter Number: Short Title: Pheasant Hunting Seasons Chapter Number: Short Title: Short Title: Wild Turkey Fall and Spring I Chapter Number: Short Title: Wild Turkey Fall and Spring I Chapter Number: Short Title: Wild Turkey Fall and Spring I Chapter Number: Short Title: Short Title: Short Title: Chapter Number: Short Title: Short Title: Short Title: Chapter Number: Short Title:	Agency/Board Name Vyoming Garme and Fish Department Agency/Board Address 030 Energy Lane Name of Contact Person Agency/Board Address Contact Email Address Program Same and Fish Commission - Hunting Provide the Chapter Number, Short Title, and Rule Type of Each Chapter being Created/Amended/Repei Chapter Number: Short Title: Short Title: Pheasant Hunting Seasons Chapter Number: Short Title: Short Title: Short Title: Chapter Number: Short Title: Agency Mountain Goat Hunting Seasons Chapter Number: Short Title:	Agency/Board Name Vyorning Game and Fish Department Agency/Board Address U30 Energy Lane Name of Contact Person Nike Choma Strike Chapter Number, Short Title, and Rule Type of Each Chapter being Created/Amended/Repealed  Chapter Number: Short Title: Sh	Agency Board Name   Vyyorning Game and Fish Department   Agency Board Address   C. City   Casper   S2604

### 2014 SEASON SETTING OPEN HOUSE AND PUBLIC INFORMATION GATHERING MEETING SCHEDULE

CITY	DATE	TIME	LOCATION	REGION	ТҮРЕ
Pinedale	March 20	6:00 p.m.	Pinedale Regional Office	Pinedale	PIGM
Rawlins	March 24	6:00 p.m.	Jeffrey Center Sheridan Regional Office Thayne Elementary School County Library	Lander	Open House
Sheridan	March 24	4:00 p.m.		Sheridan	Open House
Thayne	March 24	6:00 p.m.		Jackson	Open House
Wheatland	March 24	6:00 p.m.		Laramie	Open House
Buffalo	March 25	4:00 p.m.	Johnson County Public Library Headwaters Arts and Conference Center	Sheridan	Open House
Dubois	March 25	6:00 p.m.		Lander	Open House
Jackson	March 25	6:30 p.m.	Jackson Regional Office Fire Hall Conservation District Office U.S. Forest Service Office	Jackson	PIGM
Lovell	March 25	6:00 p.m.		Cody	Open House
Meeteetse	March 25	6:00 p.m.		Cody	Open House
Newcastle	March 25	7:00 p.m.		Casper	Open House
Powell	March 25	6:00 p.m.	Park County Fairgrounds Crook County Courthouse - Basement	Cody	Open House
Sundance	March 25	4:00 p.m.		Casper	Open House
Torrington	March 25	6:00 p.m.	Platte Valley Bank	Laramie	Open House
Cody Douglas	March 26 March 26	6:00 p.m. 6:00 p.m.	Bighorn Federal - Basement Converse County Courthouse Basement	Cody Casper	Open House Open House
Gillette	March 26	4:00 p.m.	Campbell County Public Library - Wyoming Room	Sheridan	Open House
Greybull	March 26	6:00 p.m.	Town Hall Fire Hall Niobrara County Courthouse Commission Room	Cody	Open House
Jeffrey City	March 26	6:00 p.m.		Lander	Open House
Lusk	March 26	5:00 p.m.		Casper	Open House
Saratoga	March 26	6:00 p.m.	Town Hall Cultural and Historical Center	Laramie	Open House
Thermopolis	March 26	6:00 p.m.		Cody	Open House
Casper	March 27	7:00 p.m.	Casper Regional Office	Casper	PIGM
Laramie	March 27	6:00 p.m.	Fire Hall #3	Laramie	Open House
Riverton	March 27	6:00 p.m.	Fire Academy	Lander	Open House
Worland	March 27	6:00 p.m.	Washakie County Fairgrounds	Cody	PIGM
Cheyenne	March 31	6:00 p.m.	Game and Fish Headquarters Green River Regional Office Lander Regional Office Sheridan College - Whitney Building Whitney Presentation Hall	Laramie	PIGM
Green River	March 31	7:00 p.m.		Green River	PIGM
Lander	March 31	6:00 p.m.		Lander	PIGM
Sheridan	March 31	7:00 p.m.		Sheridan	PIGM

### Additional Public Meetings

CITY		DATE	TIME	<u>LOCATION</u>	REGION	TYPE
Bagg	S	March 24	6:30 p.m.	Valley Community Center	Green River	Open House
Kemi	nerer	March 24	6:30 p.m.	Public Library	Green River	Open House
Coke	ville	March 25	6:30 p.m.	Town Hall	Green River	Open House
Greei	n River	March 26	4:00 p.m.	Regional Office	Green River	Open House
Evans	ston	March 26	6:30 p.m.	Public Library	Green River	Open House
Mour	ntain View	March 27	6:30 p.m	Mountain View School	Green River	Open House
				District Building		

### STATEMENT OF REASONS WYOMING GAME AND FISH COMMISSION

W.S. §23-1-302 directs and empowers the Commission to fix seasons and bag limits, open, shorten or close seasons on any species or sex of wildlife except predatory animals, predacious birds, protected animals and protected birds.

W.S. §23-2-107 empowers the Commission to promulgate reasonable rules and regulations regulating wild bison licenses and the management of wild bison.

The Commission proposes to amend Wyoming Game and Fish Commission Regulations listed below to establish annual hunting seasons, limitations and bag limits for the 2014 hunting seasons. The 2013 big game harvest information is not available at the time these draft regulations are filed and made available for public comment. Any additional proposed changes to season dates, numbers of limited quota licenses, types of licenses, hunt area boundaries or other hunting provisions will be made available for public comment during all public meetings held around the state.

- Chapter 2, General Hunting Regulation
- Chapter 5, Antelope Hunting Seasons
- Chapter 6, Deer Hunting Seasons
- Chapter 7, Elk Hunting Seasons
- Chapter 8, Moose Hunting Seasons
- Chapter 9, Bighorn Sheep Hunting Seasons
- Chapter 11, Sage Grouse Hunting Seasons
- Chapter 12, Blue and Ruffed Grouse Hunting Seasons
- Chapter 13, Partridge Hunting Seasons
- Chapter 15, Wild Bison Recreational Hunting Season
- Chapter 17, Small Game Hunting Seasons
- Chapter 18, Pheasant Hunting Seasons
- Chapter 19, Sharp-Tailed Grouse Hunting Seasons
- Chapter 20, Wild Turkey Fall And Spring Hunting Seasons
- Chapter 24, Mountain Goat Hunting Seasons
- Chapter 39, Early Migratory Game Bird Hunting Seasons
- Chapter 48, Light Goose Conservation Order

Chapter 2, General Hunting Regulation, Section 4. The Department is currently evaluating the number of doe/fawn licenses a person may apply for and receive for certain Hunt Areas. The 2013 harvest data is not available in time to identify exact proposed changes for the draft 2014 deer, elk and antelope hunting season regulations. Numerous defined terms are being added to this regulation which previously had been duplicated in other regulations. This action will cut down on redundancy within regulations.

Chapter 5, Antelope Hunting Seasons. Antelope Hunt Areas 34, 35 and 36 are being combined into a new Hunt Area 34. Hunt Areas 38, 39, 40 and 104 are being combined into a new Hunt Area 38. New boundary descriptions for Hunt Areas 34 and 38 are being provided.

Chapter 6, Deer Hunting Seasons. Deer Hunt Areas 15, 16, 55 and 57 are being combined into a new Hunt Area 15. A new boundary description for Hunt Area 15 is being provided.

Chapter 7, Elk Hunting Seasons. Elk Hunt Areas 5 and 6 are being combined into a new Hunt Area 6. Elk Hunt Areas 50, 52, 65 and 121 are being combined into new Hunt Areas 51, 53 and 54. New boundary descriptions for Hunt Area 6, 51, 53 and 54 are being provided.

Chapter 8, Moose Hunting Seasons. Moose Hunt Area 33 will be opened for the 2014 hunting season and will be hunted in combination with Hunt Areas 36 and 40.

Chapter 9, Bighorn Sheep Hunting Seasons, has been combined with Chapter 24, Mountain Goat Hunting Seasons, resulting in one regulation governing Bighorn Sheep and Mountain Goat Hunting Seasons. This is in response to the Governor's initiative to streamline government regulations and reduce the overall size of regulations. Separate hunting seasons have been maintained for these species. Once these regulations are combined, the old Chapter 24 will be repealed. Bighorn Sheep Hunt Area 21 will be opened for the 2014 hunting season and will be hunted in combination with Hunt Area 18.

Chapter 11, Sage Grouse Hunting Seasons, has been combined with Chapter 12, Blue and Ruffed Grouse Hunting Seasons; Chapter 13, Partridge Hunting Seasons; Chapter 17, Small Game Hunting Seasons; Chapter 18, Pheasant Hunting Seasons; and, Chapter 19, Sharp-Tailed Grouse Hunting Seasons, resulting in one regulation governing Upland Game Bird and Small Game Hunting Seasons. Combining these regulations is in response to the Governor's initiative to streamline government regulations and reduce the overall size of regulations. Once these regulations are combined, the previous Chapters 12, 13, 17, 18 and 19 will be repealed.

Chapter 15, Wild Bison Recreational Hunting Season. Numerous edits have been proposed for this regulation which will remove the Wild Bison Priority List and allow the Department to conduct a limited quota license drawing for wild bison licenses. Sections 4, 5, 6, 7, 8 and 10 are being removed to allow for this change. The new Section 11, Mandatory Reporting, is being revised to assure wild bison hunter success is adequately reported. Edits have been made to comply with HEA 117 – 2013, W.S. §23-2-107, limiting the number of wild bison licenses a person may obtain and gender specific wild bison harvest.

Chapter 20, Wild Turkey Fall and Spring Hunting Seasons. Edits have been made to reduce the length of this regulation. Some of this deleted language already exists in other Commission regulations.

Chapter 39, Early Migratory Game Bird Hunting Seasons. Edits have been made to the process of applying for or receiving Limited Quota Sandhill Crane Permits and General Sandhill Crane Permits.

Chapter 48, Light Goose Conservation Order. Edits have been made to the process of applying for or receiving Conservation Order Special Management Permits.

Several regulation Sections have been deleted as a result of the Governor's initiative to streamline government regulations and reduce the overall size of regulations. The removal of these Sections does not change the original intent or meaning of these regulations. In several regulations, defined terms and general information has been removed as being duplicative since this information is already available in state statute or in other Commission Regulations.

Hunt Areas and boundary descriptions may be modified, realigned or updated for clarity or management purposes. The realignment of some hunt area boundary lines may move a portion of a Hunt Area from limited quota to general license hunting, or general license to limited quota license hunting.

Minor grammatical and formatting edits have also been incorporated in the above regulations that do not change the intent of these regulations.

#### WYOMING GAME AND FISH COMMISSION

#### **CHAPTER 2**

#### GENERAL HUNTING REGULATION

**Section 1. Authority.** This regulation is promulgated by authority of W.S. §23-1-103, §23-1-302, §23-1-703, §23-2-101, §23-2-106, §23-3-104, §23-3-111, §23-3-304, §23-3-305, §23-3-306 and §23-3-308.

- Section 2. Definitions. For the purpose of all hunting and trapping regulations, definitions shall be as set forth in Title 23, Wyoming Statutes, Commission regulations and the Commission also adopts the following definitions:
- (a) "Antlered" means a deer, elk, or moose that has visible antler growth plainly protruding from the skull. Where a minimum number of antler points are specified, points shall be counted on the side with the greater number of points.
- (b) "Antlerless" means a deer, elk, or moose that has no antler growth plainly protruding from the skull. Females and young-of-the-year without visible antlers are antlerless big game animals.
- (c) "Approved Landfill" means a municipal or county landfill permitted by the State of Wyoming Department of Environmental Quality Solid Waste Rules and Regulations, Chapter 2 revised as of October 15, 1998, which does not include any later amendments or additions of the incorporated matter. A copy of State of Wyoming Department of Environmental Quality Solid Waste Rules and Regulations can be viewed at any Department Regional Office or the Headquarters Office.
- (d) "Archery Equipment" means crossbows, longbows, recurve bows, compound bows and arrows.
- (e) "Artificial Light or Lighting Device" means any man-made light or lighting device which projects a light visible to the unaided eye outside of the device, or any battery-powered device that provides an enhanced ability to see in the dark.
- (f) "Bag Limit" means the maximum number of big game or trophy game animals that may be taken by an individual possessing a proper license.
- (g) "Buck Antelope" means male antelope with visible horns and a dark cheek patch at the base of the ear.
- (h) "Bureau of Land Management (B.L.M.)" means the land management agency administered by the U.S. Department of the Interior.
- (i) "Bureau of Reclamation land" means lands administered by the U.S. Department of the Interior Bureau of Reclamation.
  - (j) "Calf" means young-of-the-year elk or young-of-the-year moose.
- (k) "Central Flyway" means that portion of Wyoming east of the Continental Divide, excluding the Great Divide Basin.
  - (l) "Cow" means an adult female elk or an adult female moose.

- (m) "Daily Bag Limit" means the maximum number of game birds, migratory game birds, waterfowl or small game animals that may be legally taken in a single day.
  - (n) "Dark Geese" means Canada goose, cackling goose, white-fronted goose and brant.
  - (o) "Doe" means an adult female antelope or adult female deer.
- (p) "Drainage" means all lands within the watershed of a named river or stream, including all tributaries and standing waters, which drain into that river or stream.
- (q) "Edible portion of big game animal" means the meat of the front quarters as far down as the knees, meat of the hindquarters as far down as the hocks, and the meat along the backbone between the neck and hindquarters including the loins and tenderloins, excluding meat on the ribs and neck.
  - (r) "Ewe" means an adult female bighorn sheep.
  - (s) "Fawn" means young-of-the-year antelope or young-of-the-year deer.
  - (t) "Federal Duck Stamp" means Federal Migratory Bird Hunting and Conservation Stamp.
- (u) "Handgun" means a firearm that has a barrel length of less than sixteen (16) inches, has a short stock, and is designed to be fired by the use of a single hand without shoulder support.
  - (v) "Hunt Area" means the geographic boundaries within which a license shall be valid.
- (w) "Irrigated land" means agricultural lands that are supplied with supplemental water by ditches, pipes, flooding or spraying.
  - (x) "Lamb" means a young-of-the-year bighorn sheep.
  - (y) "Light Geese" means snow goose, blue goose and Ross' goose.
  - (z) "Motorized vehicle" means any vehicle powered by an internal combustion or electric engine.
- (aa) "Muzzle-loading firearm" means a muzzle-loading rifle or muzzle loading handgun of at least .40 caliber and using a lead or expanding point bullet using a charge of at least fifty (50) grains of black powder or its equivalent.
- (bb) "National Elk Refuge Permit" means a permit that allows a properly licensed elk hunter to access the National Elk Refuge to take an elk.
  - (cc) "Nontoxic Shot" means steel or any federally-approved nontoxic shot.
  - (dd) "Off National Forest" means lands other than those administered by the U.S. Forest Service.
  - (ee) "On National Forest" means lands administered by the U.S. Forest Service.
- (ff) "Pacific Flyway" means that portion of Wyoming west of the Continental Divide, including the Great Divide Basin.
- (gg) "Park Permit" means a permit issued by Grand Teton National Park that allows a properly licensed elk hunter to take an elk within Grand Teton National Park.
  - (hh) "Partridge" means chukar partridge and gray partridge.

- (ii) "Point" means any protrusion from an antler one (1) inch or more in length.
- (jj) "Possession Limit" means the maximum number of migratory game birds, waterfowl or small game animals that may be legally in possession. Wildlife in transit or storage shall be considered in possession. For migratory game birds, when a person hunts in more than one (1) state flyway or zone, the person's total possession limit shall not exceed the largest possession limited prescribed for any one of the states, flyways or zones in which the hunting takes place.
- (kk) "Private Land" means all fee title/deeded lands owned by a private individual, partnership, or corporation.
- (ll) "Processor" means a custom meat processor licensed by the Wyoming Department of Agriculture.
- (mm) "Public Road or Highway" means any roadway that is open to vehicular travel by the public. The road surface, the area between the fences on a fenced public road or highway, and an area thirty (30) feet perpendicular to the edge of the road surface on an unfenced public road or highway shall be considered the public road or highway. Two-track trails on public lands are not public roads.
  - (nn) "Ram" means a male bighorn sheep that is one (1) year or older.
- (00) "Regular Hunting Seasons" mean seasons which delineate the dates and hunt areas for the taking of big game or trophy game animals with legal weapons in accordance with the license types and limitations as set forth in Section 2 of Chapters 5 (Antelope), 6 (Deer), 7 (Elk), 8 (Moose), Sections 3 and 8 of Chapter 9 (Bighorn Sheep and Mountain Goat), Section 10 of Chapter 3 (Black Bear) and Section 4 of Chapter 42 (Mountain Lion) of the Commission regulations.
- (pp) "Season Bag Limit" means the total number of pheasants that may be legally taken from a particular hunt area during an entire season.
- (qq) "Season Limit" means the maximum number of migratory game birds or waterfowl that may be legally taken during the entire season.
  - (rr) "Site of the Kill" means the location where the harvested animal died.
- (ss) "Special Archery Seasons" mean seasons that delineate the dates and hunt areas for the taking of big game or trophy game animals with legal archery equipment, in which a hunter with the proper hunting license and an archery license may hunt in addition to the regular hunting seasons in accordance with the limitations as set forth in Section 3 of Chapters 5 (Antelope), 6 (Deer), 7 (Elk), 8 (Moose), Sections 3 and 8 of Chapter 9 (Bighorn Sheep and Mountain Goat) and Section 11 of Chapter 3 (Black Bear).
  - (tt) "Spike Elk" means an elk with antlers consisting of a single unbranched beam on both sides.
  - (uu) "State Trust land" means lands administered by the Office of State Land and Investments.
- (vv) "Type" means a limitation on a license in a particular hunt area for the sex of animal, the species of animal, the length of the season, the type of weapon or a portion of the hunt area in which the license shall be valid.
- (ww) "Upland Game Birds" means any sage grouse, blue grouse, ruffed grouse, partridge, sharp-tailed grouse or pheasant.

- (xx) "Waste" means to leave, abandon or allow to spoil, any edible portion of meat from a big game animal game bird, game fish or small game animal.
  - (yy) "Waterfowl" means ducks, geese, coots and mergansers.
- Section 3. Bag Limits and Numbers of Licenses. No person shall apply for or receive more than one (1) license for each big game species during any one (1) calendar year, except as otherwise provided in Commission Regulations. The maximum bag limit for big game animals and trophy game animals for any person with the proper licenses and permits shall not exceed the following number of animals: one (1) elk per license; one (1) moose per license; one (1) bighorn sheep per license; one (1) mountain goat per license; one (1) antelope per license; one (1) deer per license; one (1) black bear per license; one (1) mountain lion per license; one (1) gray wolf per license. Section 4 of this Chapter and Chapter 34, Depredation Prevention Hunting Seasons and other Commission regulations may provide for taking additional game animals with the proper licenses.

### Section 4. Issuance of Deer and Antelope Limited Quota Licenses, Reduced Price Doe/Fawn Licenses, Elk Limited Quota Licenses, and Reduced Price Cow/Calf Licenses.

- (a) For deer, no person shall apply for and receive more than one (1) full price deer license (General, Type 0, 1, 2, 3, 4, 5 or 9) through the initial drawing. After the initial drawing is completed, any person may apply for and receive up to two (2) full price deer licenses provided that at least one (1) license is a Limited Quota Type 3 any white-tailed deer license. However, no person shall apply for and receive more than a total of two (2) deer licenses valid for the taking of antlered or any deer, of which not more than one (1) shall be valid for antlered or any mule deer.
- (b) For deer, any person may apply for and receive a maximum of two (2) limited quota reduced price doe/fawn deer licenses (Type 6, 7 or 8) through the initial drawing. After the initial drawing is completed, any person may purchase up to four (4) limited quota reduced price doe/fawn deer licenses. However, no person shall apply for and receive more than a total of four (4) limited quota reduced price doe/fawn deer licenses. In Hunt Areas 24, 27, 29, 30, 32, 33 or 163 after the initial drawing is completed, any person may purchase an unlimited number of limited quota reduced price doe/fawn deer licenses.
- (c) For antelope, no person shall apply for and receive more than one (1) full price antelope license (Type 0, 1, 2, 3, 4, 5 or 9) through the initial drawing. After the initial drawing is completed, any person may apply for and receive up to two (2) full price antelope licenses. However, no person shall apply for and receive more than a total of two (2) full price antelope licenses.
- (d) For antelope, any person may apply for and receive a maximum of two (2) limited quota reduced price doe/fawn antelope licenses (Type 6, 7 or 8) through the initial drawing. After the initial drawing is completed, any person may purchase up to four (4) limited quota reduced price doe/fawn antelope licenses. However, no person shall apply for and receive more than a total of four (4) limited quota reduced price doe/fawn antelope licenses.
- (e) For elk, any person may apply for and receive up to one (1) full price elk license (General, Type 0, 1, 2, 3, 4, 5 or 9) and one (1) limited quota reduced price cow/calf elk license (Type 6, 7 or 8) through the initial drawing. After the initial drawing is completed, any person may purchase up to two (2) limited quota reduced price cow/calf elk licenses valid for any hunt area of the state. Any person may receive a third elk license provided that it is a reduced price cow/calf elk license and is issued for one of the following hunt areas: 3, 6-10, 12, 19, 21, 23, 33-35, 47-49, 61, 63, 64, 66, 69, 92-94, 104, 106, 108, 111, 114, 116, 117, 120, 122, 125 or 129. However, no person shall apply for and receive more than a total of three (3) elk licenses in a single season.

- (f) For bighorn sheep, any person may apply for and receive a maximum of one (1) limited quota full price bighorn sheep license (Type 1) and one (1) limited quota reduced price ewe/lamb license (Type 6).
- (g) It is a violation to apply for and receive more than the specified number of licenses allowed by Commission regulations.

## Section 5. Open Hours for Taking Big Game, Small Game, Trophy Game, Upland Game Birds and Wild Turkey.

- (a) Big game, trophy game and small game animals may only be taken from one-half (1/2) hour before sunrise to one-half (1/2) hour after sunset.
- (b) Except as otherwise provided, upland game birds and wild turkey may only be taken from one-half (1/2) hour before sunrise to sunset.
- Section 6. Retention of Evidence to Identify Sex, Species and Horn or Antler Development of Big Game Animal Harvested. Any person who takes any big game animal in a hunt area where the taking of either sex, species, or antler or horn development is controlled or prohibited by regulation shall comply with this section while said animal is in transportation from the site of the kill to the residence of the person taking the animal, or delivered to a processor for processing.
- (a) In hunt areas where the taking of any big game animal is restricted to antler point or horn size by regulation, the antlers or horns shall accompany the animal as a whole, or edible portion thereof.
- (b) In hunt areas where the taking of any big game animal is restricted to a specific sex of animal by regulation, either the visible external sex organs, head or antlers shall accompany the animal as a whole, or edible portion thereof.
- (c) In hunt areas where the taking of a species of deer is controlled or prohibited by regulation, either the head or the tail of the deer shall accompany the animal, or edible portion thereof as evidence of the species taken.

### Section 7. Dating and Display of Game Animal/Wild Turkey/Sandhill Crane Carcass Coupons.

- (a) When dating a carcass coupon, the entire day and month of the kill shall be completely cut out and removed.
- (b) The carcass coupon shall be signed, dated and attached to the carcass of any big game or wild turkey or the carcass or hide of any trophy game animal in such a manner as to be plainly visible before leaving the site of the kill. The carcass coupon shall be attached to the carcass of any sandhill crane taken in limited quota areas in such a manner as to be plainly visible. When the animal is in transportation, the carcass coupon may be carried by the person accompanying the carcass so that the coupon shall not be lost. While quarters or pieces of an animal are being packed from the field, the carcass coupon shall remain with the person transporting the animal.
  - (c) Subsections 7(a) and (b) shall be in addition to the requirements in W.S. §23-3-104.
- Section 8. Emergency Closure. Big game hunting seasons may be closed because of an emergency upon forty-eight (48) hours notice. Trophy game hunting seasons may be closed upon immediate notice.

- Section 9. Established Check Stations, Mandatory Reporting. Every hunter, angler, or trapper of furbearing animals shall stop and report at every check station on route to or from the hunting, fishing or trapping area regardless if the person has wildlife in possession. Upon request of any authorized Department representative, anyone who has been hunting, fishing, or trapping shall produce a valid license and conservation stamp, if required and special management permit, if required, for game animals, game birds, furbearing animals or fish. Even if the game meat or fish in possession has been cut and wrapped or processed, the person transporting shall stop and report at the check station. Any person transporting wildlife harvested in another state or country shall stop at check stations on their route.
- (a) Check stations shall be signed and established at a point on a highway or road clearly visible at a distance of not less than two hundred (200) yards in either direction.
- (b) Check stations shall be at a point where flashing warning lights shall be visible to oncoming traffic for a distance of not less than two hundred (200) yards. The emergency warning lights on a marked law enforcement vehicle or a yellow flashing light on a marked Department non-enforcement vehicle shall be in operation.
  - (c) At least one (1) person working the check station shall be in Department uniform.
- Section 10. Placement of Name of Outfitter and Outfitter's License Number on Back of License. Any big or trophy game hunter utilizing the services of an outfitter shall legibly print the name of the outfitter, the outfitter's license number and the type of outfitter license on the back of the licensee's big or trophy game license.
- Section 11. Archery Hunting. No person shall hunt big game or trophy game animals with archery equipment during a special archery hunting season without first obtaining an archery license and the applicable hunting license. An archery license shall not be required in addition to a limited quota (Type 9) license to participate in a limited quota archery only season. Legal archery equipment and firearms may be used to hunt big game or trophy game animals during the regular hunting seasons as set forth in Commission regulations.
- Section 12. Use of Aircraft to Spot or Locate Wildlife. No person shall use any aircraft to aid in the taking of any Wyoming wildlife, except predatory animals, whether by spotting or locating the wildlife, communicating with any person attempting to take the wildlife, or by providing other aid to any person taking the wildlife within twenty-four (24) hours of being airborne. Nothing in this Section shall apply to commercial, commuter or other aircraft used for the sole purpose of passenger transport.

#### Section 13. Retrieval of Edible Portions of Game Meat from the Field.

- (a) The Department may require substantive proof from any person who fails to retrieve from the site of kill all edible portions of a big game animal as to why the edible portions were not removed from the field.
- (b) Wounding and Retrieving. No person shall wound or kill any migratory game bird without making a reasonable effort to retrieve it and reduce it to possession.
- Section 14. Baiting of Big Game Animals Prohibited Except by Qualified Persons. Any legally blind person, person confined to a wheelchair, person hunting with a permit issued pursuant to W.S. § 23-3-304(d)(iv) or any person hunting with a license issued pursuant to W.S. §23-1-705 (j) may place a bait for big game or take a big game animal by the use of bait.
- Section 15. Transportation and Disposal of Deer, Elk and Moose Taken from Chronic Wasting Disease (CWD) Hunt Areas within Wyoming. It shall be the purpose of this section to regulate the transportation and disposal of potentially CWD infected deer, elk and moose carcasses to areas outside

of the hunt areas with CWD and potentially reduce the spread of the disease to other areas in and outside of Wyoming. Hunters may obtain current CWD information on the Department's website at <a href="http://wgfd.wyo.gov">http://wgfd.wyo.gov</a>.

- (a) No deer, elk or moose taken or possessed from any hunt area shall be transported to any other hunt area within Wyoming or to any other state, province or country except as provided in this section.
- (b) Deer, elk and moose carcasses harvested from any hunt area in Wyoming may be transported within Wyoming to a camp, a private residence for processing, a taxidermist, a processor, or a CWD sample collection site in Wyoming, provided the head and all portions of the spinal column remain at the site of the kill or such parts are disposed of in any approved landfill in Wyoming.
- (c) Except as provided in subsection (b) of this section, only the following parts of any deer, elk or moose harvested from any hunt area in Wyoming may be transported to any other hunt area in Wyoming: edible portions with no part of the spinal column or head attached; cleaned hide without the head; skull plate or antlers that have been cleaned of all meat and brain tissue; teeth; or finished taxidermy mounts.
- (d) Only the following parts of any deer, elk or moose harvested from any hunt areas in Wyoming may be transported to other states, provinces or countries: edible portions with no part of the spinal column or head attached; cleaned hide without the head; skull plate or antiers that have been cleaned of all meat and brain tissue; teeth; or finished taxidermy mounts. Whole deer, elk and moose carcasses harvested from any area shall not be transported out of Wyoming.
- (e) Nothing in this section shall allow for the removal of evidence of sex or species required by Section 6 of this regulation.
- (f) Nothing in this section shall apply to the transportation or disposal of deer, elk and moose carcasses by any governmental agency or educational institution.

# Section 16. Importation or Transportation of Deer, Elk or Moose Taken From Identified CWD Areas Outside of Wyoming.

- (a) No deer, elk or moose taken from within any other state, province or country within areas designated by the appropriate jurisdictional agency as positive for CWD in either deer, elk or moose shall be imported into Wyoming except harvested deer, elk or moose carcasses may be imported or transported into Wyoming to a private residence for processing, to a taxidermist, to a processor or to a CWD sample collection site in Wyoming provided the head and all portions of the spinal column are disposed of in an approved landfill.
- (b) Except as provided in subsection (a) of this Section, only the following parts of any deer, elk or moose harvested may be imported: edible portions with no part of the spinal column or head attached; cleaned hide without the head; skull plate or antiers cleaned of all meat and brain tissue; teeth; or finished taxidermy mounts that have been cleaned of all meat and brain tissue.

#### Section 17. Hunter Mentor Program.

(a) Any person born on or after January 1, 1966, who has not received a certificate of competency and safety in the use and handling of firearms may apply to the Department for a special authorization to take wildlife with the use of a firearm while being accompanied by a mentor. A special authorization issued to an individual shall be in the possession of the recipient at all times while in the field. The applicant shall apply on the Department's website at <a href="http://wgfd.wyo.gov">http://wgfd.wyo.gov</a>.

(b) Any person acting as a mentor to a mentee with a special authorization pursuant to this section shall accompany the mentee at all times to provide constant supervision.

WYOMING GAME AND FISH COMMISSION

By: 47 0

Richard Klouda, President

Dated: April 22, 2014

#### **DRAFT 4-21-14.7**

#### WYOMING GAME AND FISH COMMISSION

#### **CHAPTER 2**

#### GENERAL HUNTING REGULATION

**Section 1. Authority.** This regulation is promulgated by authority of W.S. §23-1-103, §23-1-302, §23-1-703, §23-2-101, §23-3-104, §23-3-111, §23-3-304, §23-3-305, §23-3-306 and §23-3-308.

- **Section 2. Definitions.** For the purpose of this regulationall hunting and trapping regulations, definitions shall be as set forth in Title 23, Wyoming Statutes, <u>Commission regulations</u> and the Commission also adopts the following definitions:
- (a) "Antlered" means a deer, elk, or moose that has visible antler growth plainly protruding from the skull. Where a minimum number of antler points are specified, points shall be counted on the side with the greater number of points.
- (b) "Antlerless" means a deer, elk, or moose that has no antler growth plainly protruding from the skull. Females and young-of-the-year without visible antlers are antlerless big game animals.
- (c) "Approved Landfill" means a municipal or county landfill permitted by the State of Wyoming Department of Environmental Quality Solid Waste Rules and Regulations, Chapter 2 revised as of October 15, 1998, which does not include any later amendments or additions of the incorporated matter. A copy of State of Wyoming Department of Environmental Quality Solid Waste Rules and Regulations can be viewed at any Department Regional Office or the Headquarters Office.
- (d) "Archery Equipment" means crossbows, longbows, recurve bows, compound bows and arrows.
- (e) "Artificial Light or Lighting Device" means any man-made light or lighting device which projects a light visible to the unaided eye outside of the device, or any battery-powered device that provides an enhanced ability to see in the dark.
- (f) "Bag Limit" means the maximum number of big game or trophy game animals that may be taken by an individual possessing a proper license.
- (g) "Buck Antelope" means male antelope with visible horns and a dark cheek patch at the base of the ear.
- (h) "Bureau of Land Management (B.L.M.)" means the land management agency administered by the U.S. Department of the Interior.
- (i) "Bureau of Reclamation land" means lands administered by the U.S. Department of the Interior Bureau of Reclamation.
  - (j) "Calf" means young-of-the-year elk or young-of-the-year moose.
- (k) "Central Flyway" means that portion of Wyoming east of the Continental Divide, excluding the Great Divide Basin.

(kl) "Cow" means an adult female elk or an adult female moose.

# (m) "Daily Bag Limit" means the maximum number of game birds, migratory game birds, waterfowl or small game animals that may be legally taken in a single day.

#### (n) "Dark Geese" means Canada goose, cackling goose, white-fronted goose and brant.

- (10) "Doe" means an adult female antelope or adult female deer.
- (mp) "Drainage" means all lands within the watershed of a named river or stream, including all tributaries and standing waters, which drain into that river or stream.
- (ng) "Edible portion of big game animal" means the meat of the front quarters as far down as the knees, meat of the hindquarters as far down as the hocks, and the meat along the backbone between the neck and hindquarters including the loins and tenderloins, excluding meat on the ribs and neck.
  - (or) "Ewe" means an adult female bighorn sheep.
  - (ps) "Fawn" means young-of-the-year antelope or young-of-the-year deer.

# (t) "Federal Duck Stamp" means Federal Migratory Bird Hunting and Conservation Stamp.

- (qu) "Handgun" means a firearm that has a barrel length of less than sixteen (16) inches, has a short stock, and is designed to be fired by the use of a single hand without shoulder support.
  - (FV) "Hunt Area" means the geographic boundaries within which a license shall be valid.
- $(\underline{sw})$  "Irrigated land" means agricultural lands that are supplied with supplemental water by ditches, pipes, flooding or spraying.
  - (tx) "Lamb" means a young-of-the-year bighorn sheep.

#### (y) "Light Geese" means snow goose, blue goose and Ross' goose.

- $(\mathbf{u}\mathbf{z})$  "Motorized vehicle" means any vehicle powered by an internal combustion or electric engine.
- (<u>vaa</u>) "Muzzle-loading firearm" means a muzzle-loading rifle or muzzle loading handgun of at least .40 caliber and using a lead or expanding point bullet using a charge of at least fifty (50) grains of black powder or its equivalent.
- (wbb) "National Elk Refuge Permit" means a permit that allows a properly licensed elk hunter to access the National Elk Refuge to take an elk.

#### (cc) "Nontoxic Shot" means steel or any federally-approved nontoxic shot.

- $(*\underline{dd})$  "Off National Forest" means lands other than those administered by the U.S. Forest Service.
  - (yee) "On National Forest" means lands administered by the U.S. Forest Service.

# (ff) "Pacific Flyway" means that portion of Wyoming west of the Continental Divide, including the Great Divide Basin.

(**zgg**) "Park Permit" means a permit issued by Grand Teton National Park that allows a properly licensed elk hunter to take an elk within Grand Teton National Park.

#### (hh) "Partridge" means chukar partridge and gray partridge.

- (aaii) "Point" means any protrusion from an antler one (1) inch or more in length.
- (jj) "Possession Limit" means the maximum number of migratory game birds, waterfowl or small game animals that may be legally in possession. Wildlife in transit or storage shall be considered in possession. For migratory game birds, when a person hunts in more than one (1) state flyway or zone, the person's total possession limit shall not exceed the largest possession limited prescribed for any one of the states, flyways or zones in which the hunting takes place.
- (bbkk) "Private Land" means all fee title/deeded lands owned by a private individual, partnership, or corporation.
- (ee<u>II</u>) "Processor" means a custom meat processor licensed by the Wyoming Department of Agriculture.
- (ddmm) "Public Road or Highway" means any roadway that is open to vehicular travel by the public. The road surface, the area between the fences on a fenced public road or highway, and an area thirty (30) feet perpendicular to the edge of the road surface on an unfenced public road or highway shall be considered the public road or highway. Two-track trails on public lands are not public roads.
  - (eenn) "Ram" means a male bighorn sheep that is one (1) year or older.
- (ffoo) "Regular Hunting Seasons" mean seasons which delineate the dates and hunt areas for the taking of big game or trophy game animals with legal weapons in accordance with the license types and limitations as set forth in Section 32 of Chapters 5 (Antelope), 6 (Deer), 7 (Elk), 8 (Moose), Sections 3 and 8 of Chapter 9 (Bighorn Sheep), 24 (and Mountain Goat), Section 10 of Chapter 3 (Black Bear) and Section 4 of Chapter 42 (Mountain Lion) of the Commission regulations.
- (pp) "Season Bag Limit" means the total number of pheasants that may be legally taken from a particular hunt area during an entire season.
- (qq) "Season Limit" means the maximum number of migratory game birds or waterfowl that may be legally taken during the entire season.
  - (ggrr) "Site of the Kill" means the location where the harvested animal died.
- (hhss) "Special Archery Seasons" mean seasons that delineate the dates and hunt areas for the taking of big game or trophy game animals with legal archery equipment, in which a hunter with the proper hunting license and an archery license may hunt in addition to the regular hunting seasons in accordance with the limitations as set forth in Section 43 of Chapters 5 (Antelope), 6 (Deer), 7 (Elk), 8 (Moose), Sections 3 and 8 of Chapter 9 (Bighorn Sheep) and 24 (and Mountain Goat) and Section 11 of Chapter 3 (Black Bear).
  - (iitt) "Spike Elk" means an elk with antlers consisting of a single unbranched beam on both sides.
  - (ijuu) "State Trust land" means lands administered by the Office of State Land and Investments.

(kkvv) "Type" means a limitation on a license in a particular hunt area for the sex of animal, the species of animal, the length of the season, the type of weapon or a portion of the hunt area in which the license shall be valid.

### (ww) "Upland Game Birds" means any sage grouse, blue grouse, ruffed grouse, partridge, sharp-tailed grouse or pheasant.

(<u>Hxx</u>) "Waste" means to leave, abandon or allow to spoil, any edible portion of meat from a big game animal game bird, game fish or small game animal.

#### (yy) "Waterfowl" means ducks, geese, coots and mergansers.

**Section 3. Bag Limits and Numbers of Licenses.** No person shall apply for or receive more than one (1) license for each big game species during any one (1) calendar year, except as otherwise provided in Commission Regulations. The maximum bag limit for big game animals and trophy game animals for any person with the proper licenses and permits shall not exceed the following number of animals: one (1) elk per license; one (1) moose per license; one (1) bighorn sheep per license; one (1) mountain goat per license; one (1) antelope per license; one (1) deer per license; one (1) black bear per license; one (1) mountain lion per license; one (1) gray wolf per license. Section 4 of this Chapter and Chapter 34, Depredation Prevention Hunting Seasons and other Commission regulations may provide for taking additional game animals with the proper licenses.

# Section 4. Issuance of Deer and Antelope Limited Quota Licenses, Reduced Price Doe/Fawn Licenses, Elk Limited Quota Licenses, and Reduced Price Cow/Calf Licenses.

- (a) For deer, no person shall apply for and receive more than one (1) full price deer license (General, Type 0, 1, 2, 3, 4, 5 or 9) through the initial drawing. After the initial drawing is completed, any person may apply for and receive up to two (2) full price deer licenses provided that at least one (1) license is a Limited Quota Type 3 any white-tailed deer license. However, no person shall apply for and receive more than a total of two (2) deer licenses valid for the taking of antlered or any deer, of which not more than one (1) shall be valid for antlered or any mule deer.
- (b) For deer, any person may apply for and receive a maximum of two (2) limited quota reduced price doe/fawn deer licenses (Type 6, 7 or 8) through the initial drawing. In Hunt Areas 1 6, 8 20, 22, 23, 26, 32, 34, 37, 40, 41, 47, 51, 55, 57, 65, 66, 70, 88, 89, 109, 111, 112, 116, 120 122, 124, 125, 127, 157, 164, 165, 170 or 171, after After the initial drawing is completed, any person may purchase up to four (4) limited quota reduced price doe/fawn deer licenses. However, no person shall apply for and receive more than a total of four (4) limited quota reduced price doe/fawn deer licenses in these Hunt Areas. In Hunt Areas 24, 27, 29, 30, 32, or 33 or 163 after the initial drawing is completed, any person may purchase an unlimited number of limited quota reduced price doe/fawn deer licenses.
- (c) For antelope, no person shall apply for and receive more than one (1) full price antelope license (Type 0, 1, 2, 3, 4, 5 or 9) through the initial drawing. After the initial drawing is completed, any person may apply for and receive up to two (2) full price antelope licenses. However, no person shall apply for and receive more than a total of two (2) full price antelope licenses.
- (d) For antelope, any person may apply for and receive a maximum of two (2) limited quota reduced price doe/fawn antelope licenses (Type 6, 7 or 8) through the initial drawing. After the initial drawing is completed, any person may purchase up to four (4) limited quota reduced price doe/fawn antelope licenses. However, no person shall apply for and receive more than a total of four (4) limited quota reduced price doe/fawn antelope licenses.
- (e) For elk, any person may apply for and receive up to one (1) full price elk license (General, Type 0, 1, 2, 3, 4, 5 or 9) and one (1) <u>limited quota reduced price cow/calf elk license</u> (Type 6, 7 or 8)

through the initial drawing. After the initial drawing is completed, any person may purchase up to two (2) **limited quota** reduced price cow/calf elk licenses valid for any hunt area of the state. Any person may receive a third elk license provided that it is a reduced price cow/calf elk license and is issued for one of the following hunt areas: 3, 56-10, 12, 19, 21, 23, 33, 34, 35,33-35, 47, 48, 4947-49, 61, 63, 64, 66, 69, 92-94, 104, 106, 108, 111, 114, 116, 117, 120, 122, 125 or 129. However, no person shall apply for and receive more than a total of three (3) elk licenses in a single season.

- (f) For bighorn sheep, any person may apply for and receive a maximum of one (1) limited quota full price bighorn sheep license (Type 1) and one (1) limited quota reduced price ewe/lamb license (Type 6).
- (g) It is a violation to apply for and receive more than the specified number of licenses allowed by Commission regulations.

### Section 5. Open Hours for Taking Big Game, <u>Small Game</u>, and Trophy Game, <u>Animals</u>Upland Game Birds and Wild Turkey.

(a) Big game, and trophy game and small game animals may only be taken from one-half (1/2) hour before sunrise to one-half (1/2) hour after sunset.

## (b) Except as otherwise provided, upland game birds and wild turkey may only be taken from one-half (1/2) hour before sunrise to sunset.

Section 6. Retention of Evidence to Identify Sex, Species and Horn or Antler Development of Big Game Animal Harvested. Any person who takes any big game animal in a hunt area where the taking of either sex, species, or antler or horn development is controlled or prohibited by regulation shall comply with this section while said animal is in transportation from the site of the kill to the residence of the person taking the animal, or delivered to a processor for processing.

- (a) In hunt areas where the taking of any big game animal is restricted to antler point or horn size by regulation, the antlers or horns shall accompany the animal as a whole, or edible portion thereof.
- (b) In hunt areas where the taking of any big game animal is restricted to a specific sex of animal by regulation, either the visible external sex organs, head or antlers shall accompany the animal as a whole, or edible portion thereof.
- (c) In hunt areas where the taking of a species of deer is controlled or prohibited by regulation, either the head or the tail of the deer shall accompany the animal, or edible portion thereof as evidence of the species taken.

# Section 7. Dating and Display of Game Animal/Wild Turkey/Sandhill Crane Carcass Coupons.

- (a) When dating a carcass coupon, the entire day and month of the kill shall be completely cut out and removed.
- (b) The carcass coupon shall be <u>signed, dated and</u> attached to the carcass of any big game or wild turkey or the carcass or hide of any trophy game animal in such a manner as to be plainly visible <u>before leaving the site of the kill</u>. The carcass coupon shall be attached to the carcass of any sandhill crane taken in limited quota areas in such a manner as to be plainly visible. When the animal is in transportation, the carcass coupon may be carried by the person accompanying the carcass so that the coupon shall not be lost. While quarters or pieces of an animal are being packed from the field, the carcass coupon shall remain with the person transporting the animal.

- (c) Subsections 7(a) and (b) shall be in addition to the requirements in W.S. §23-3-104.
- **Section 8. Emergency Closure.** Big game hunting seasons may be closed because of an emergency upon forty-eight (48) hours notice. Trophy game hunting seasons may be closed upon immediate notice.
- Section 9. Established Check Stations, Mandatory Reporting. Every hunter, angler, or trapper of furbearing animals shall stop and report at every check station on route to or from the hunting, fishing or trapping area regardless if the person has wildlife in possession. Upon request of any authorized Department representative, anyone who has been hunting, fishing, or trapping shall produce a valid license and conservation stamp, if required and special management permit, if required, for game animals, game birds, furbearing animals or fish. Even if the game meat or fish in possession has been cut and wrapped or processed, the person transporting shall stop and report at the check station. Any person transporting wildlife harvested in another state or country shall stop at check stations on their route.
- (a) Check stations shall be signed and established at a point on a highway or road clearly visible at a distance of not less than two hundred (200) yards in either direction.
- (b) Check stations shall be at a point where flashing warning lights shall be visible to oncoming traffic for a distance of not less than two hundred (200) yards. The emergency warning lights on a marked law enforcement vehicle or a yellow flashing light on a marked Department non-enforcement vehicle shall be in operation.
  - (c) At least one (1) person working the check station shall be in Department uniform.
- Section 10. Placement of Name of Outfitter and Outfitter's License Number on Back of License. Any big or trophy game hunter utilizing the services of an outfitter shall legibly print the name of the outfitter, the outfitter's license number and the type of outfitter license on the back of the licensee's big or trophy game license.
- **Section 11. Archery Hunting.** No person shall hunt big game or trophy game animals with archery equipment during a special archery hunting season without first obtaining an archery license and the applicable hunting license. An archery license shall not be required in addition to a limited quota (<u>Type 9</u>) license to participate in a limited quota archery only season. Legal archery equipment and firearms may be used to hunt big game or trophy game animals during the regular hunting seasons as set forth in Commission regulations.
- **Section 12.** Use of Aircraft to Spot or Locate Wildlife. No person shall use any aircraft to aid in the taking of any Wyoming wildlife, except predatory animals, whether by spotting or locating the wildlife, communicating with any person attempting to take the wildlife, or by providing other aid to any person taking the wildlife within twenty-four (24) hours of being airborne. Nothing in this Section shall apply to commercial, commuter or other aircraft used for the sole purpose of passenger transport.

#### Section 13. Retrieval of Edible Portions of Game Meat from the Field.

- (a) The Department may require substantive proof from any person who fails to retrieve from the site of kill all edible portions of a big game animal as to why the edible portions were not removed from the field.
- (b) Wounding and Retrieving. No person shall wound or kill any migratory game bird without making a reasonable effort to retrieve it and reduce it to possession.
- Section 14. Baiting of Big Game Animals Prohibited Except by Qualified Persons. Any legally blind person, person confined to a wheelchair, person hunting with a permit issued pursuant to W.S.

§ 23-3-304(d)(iv) or any person hunting with a license issued pursuant to W. S. §23-1-705 (j) may place a bait for big game or take a big game animal by the use of bait.

Section 15. Transportation and Disposal of Deer, Elk and Moose Taken from Chronic Wasting Disease (CWD) Hunt Areas within Wyoming. It shall be the purpose of this section to regulate the transportation and disposal of potentially CWD infected deer, elk and moose carcasses to areas outside of the hunt areas with CWD and potentially reduce the spread of the disease to other areas in and outside of Wyoming. Hunters may obtain current CWD information on the Department's website at <a href="http://wgfd.wyo.gov.">http://wgfd.wyo.gov.</a>

- (a) No deer, elk or moose taken or possessed from any hunt area shall be transported to any other hunt area within Wyoming or to any other state, province or country except as provided in this section.
- (b) Deer, elk and moose carcasses harvested from any hunt area in Wyoming may be transported within Wyoming to a camp, a private residence for processing, a taxidermist, a processor, or a CWD sample collection site in Wyoming, provided the head and all portions of the spinal column remain at the site of the kill or such parts are disposed of in any approved landfill in Wyoming.
- (c) Except as provided in subsection (b) of this section, only the following parts of any deer, elk or moose harvested from any hunt area in Wyoming may be transported to any other hunt area in Wyoming: edible portions with no part of the spinal column or head attached; cleaned hide without the head; skull plate or antlers that have been cleaned of all meat and brain tissue; teeth; or finished taxidermy mounts.
- (d) Only the following parts of any deer, elk or moose harvested from any hunt areas in Wyoming may be transported to other states, provinces or countries: edible portions with no part of the spinal column or head attached; cleaned hide without the head; skull plate or antlers that have been cleaned of all meat and brain tissue; teeth; or finished taxidermy mounts. Whole deer, elk and moose carcasses harvested from any area shall not be transported out of Wyoming.
- (e) Nothing in this section shall allow for the removal of evidence of sex or species required by Section 6 of this regulation.
- (f) Nothing in this section shall apply to the transportation or disposal of deer, elk and moose carcasses by any governmental agency or educational institution.

## Section 16. Importation or Transportation of Deer, Elk or Moose Taken From Identified CWD Areas Outside of Wyoming.

- (a) No deer, elk or moose taken from within any other state, province or country within areas designated by the appropriate jurisdictional agency as positive for CWD in either deer, elk or moose shall be imported into Wyoming except harvested deer, elk or moose carcasses may be imported or transported into Wyoming to a private residence for processing, to a taxidermist, to a processor or to a CWD sample collection site in Wyoming provided the head and all portions of the spinal column are disposed of in an approved landfill.
- (b) Except as provided in subsection (a) of this Section, only the following parts of any deer, elk or moose harvested may be imported: edible portions with no part of the spinal column or head attached; cleaned hide without the head; skull plate or antlers cleaned of all meat and brain tissue; teeth; or finished taxidermy mounts that have been cleaned of all meat and brain tissue.

Section 17. Savings Clause. If any provision of this regulation shall be held to be illegal or unconstitutional, such a ruling shall not affect other provisions of this regulation which can be given effect

without the illegal or unconstitutional provision; and, to this end, the provisions of this regulation shall be severable.

### Section 17. Hunter Mentor Program.

- (a) Any person born on or after January 1, 1966, who has not received a certificate of competency and safety in the use and handling of firearms may apply to the Department for a special authorization to take wildlife with the use of a firearm while being accompanied by a mentor. A special authorization issued to an individual shall be in the possession of the recipient at all times while in the field. The applicant shall apply on the Department's website at http://wgfd.wyo.gov.
- (b) Any person acting as a mentor to a mentee with a special authorization pursuant to this section shall accompany the mentee at all times to provide constant supervision.

WYOMING GAME AND FISH COMMISSION

By:		
•	Mike Healy Richard Klouda, President	

Dated: April 25, 201322, 2014

#### WYOMING GAME AND FISH COMMISSION

#### CHAPTER 5

### ANTELOPE HUNTING SEASONS

Section 1. Authority. This regulation is promulgated by authority of W.S. §23-1-302, §23-1-703 and §23-2-104.

### Section 2. Regular Hunting Seasons.

Hunt areas, season dates and limitations.

Hunt		Dates of	f Seasons			
Area	Type	Opens	Closes	Quota	License	Limitations
1	1	Oct. I	Nov. 20	200	Limited quota	Any antelope
1	6	Oct. 1	Nov. 20	100	Limited quota	Doe or fawn
2	1	Oct. I	Nov. 20	100	Limited quota	Any antelope
2	6	Oct. 1	Nov. 20	50	Limited quota	Doe or fawn
3	1	Oct. 1	Nov. 20	100	Limited quota	Any antelope
3	6	Oct. 1	Nov. 20	25	Limited quota	Doe or fawn
4	I	Oct. 1	Nov. 20	100	Limited quota	Any antelope
4	6	Oct. 1	Nov. 20	25	Limited quota	Doe or fawn
5	I	Oct. 1	Nov. 20	100	Limited quota	Any antelope
5	6	Oct. 1	Nov. 20	50	Limited quota	Doe or fawn valid on private land
6	1	Oct. I	Oct. 15	350	Limited quota	Any antelope also valid in Area 8
7	1	Oct. I	Oct. 15	300	Limited quota	Any antelope
8	1	Oct. I	Oct. 15	450	Limited quota	Any antelope also valid in Area 6
9	1	Oct. I	Oct. 31	600	Limited quota	Any antelope also valid in that portion of Area 11 in Converse or Niobrara counties
9	6	Oct. 1	Oct. 31	650	Limited quota	Doe or fawn also valid in that portion of Area 11 in Converse or Niobrara counties
10	I	Oct. 1	Oct. 14	200	Limited quota	Any antelope
10	6	Oct. 1	Oct. 31	300	Limited quota	Doe or fawn
11	1	Oct. I	Oct. 15	350	Limited quota	Any antelope
11	1	Oct. 16	Oct. 31			Unused Area 11 Type 1 licenses valid for doe or fawn
11	6	Oct. I	Oct. 31	200	Limited quota	Doe or fawn

Hunt Area	Туре	Dates of Opens	Seasons	Quota	License	Limitations
15	1	Oct. 1	Oct. 14	500	Limited quota	Any antelope
15	6	Oct. 1	Oct. 31	400	Limited quota	Doe or fawn
16	1	Oct. 1	Oct. 14	500	Limited quota	Any antelope
16	6	Oct. 1	Oct. 31	300	Limited quota	Doe or fawn
17	1	Oct. 1	Oct. 31	1100	Limited quota	Any antelope
17	6	Oct. 1	Oct. 31	400	Limited quota	Doe or fawn
18	1	Oct. 1	Oct. 20	100	Limited quota	Any antelope
19	1	Oct. 1	Oct. 20	250	Limited quota	Any antelope
19	6	Oct. 1	Oct. 20	100	Limited quota	Doe or fawn valid on private land
20	I	Oct. 15	Nov. 15	800	Limited quota	Any antelope
20	6	Oct. 15	Nov. 15	800	Limited quota	Doe or fawn
21	1	Oct. 15	Oct. 31	650	Limited quota	Any antelope
21	6	Oct. 15	Oct. 31	500	Limited quota	Doe or fawn
21	6	Nov. 1	Nov. 15			Unused Area 21 Type 6 licenses valid on private land
22	1	Oct. 1	Oct. 31	1000	Limited quota	Any antelope
22	6	Sep. 1	Sep. 30	800	Limited quota	Doe or fawn valid on private land north of Crazy Woman Creek
22	6	Oct. 1	Oct. 31			Unused Area 22 Type 6 licenses valid in the entire area
23	1	Oct. I	Oct. 31	1750	Limited quota	Any antelope
23	6	Oct. I	Oct. 31	1300	Limited quota	Doe or fawn
24	1	Oct. I	Oct. 31	700	Limited quota	Any antelope
24	6	Oct. I	Oct. 31	400	Limited quota	Doe or fawn
25	1	Oct. 1	Oct. 14	600	Limited quota	Any antelope
25	6	Oct. I	Oct. 14	200	Limited quota	Doe or fawn
26	1	Sep. 24	Oct. 14	900	Limited quota	Any antelope
26	6	Sep. 24	Oct. 14	400	Limited quota	Doe or fawn
27	1	Oct. I	Oct. 15	300	Limited quota	Any antelope
27	7	Oct. I	Oct. 15	75	Limited quota	Doe or fawn valid on private land
29	1	Oct. I	Oct. 15	100	Limited quota	Any antelope
29	2	Oct. I	Oct. 15	500	Limited quota	Any antelope valid on private land
29	6	Oct. 1	Oct. 15	100	Limited quota	Doe or fawn valid on private land
29	7	Oct. 1	Nov. 15	100	Limited quota	Doe or fawn valid south and west of Interstate Highway 25
30	1	Oct. 5	Oct. 31	400	Limited quota	Any antelope
30	6	Oct. 5	Oct. 31	50	Limited quota	Doe or fawn
31	1	Sep. 25	Oct. 31	150	Limited quota	Any antelope
31	6	Sep. 25	Oct. 31	50	Limited quota	Doe or fawn
32	1	Sep. 25	Oct. 31	300	Limited quota	Any antelope
32	6	Sep. 25	Oct. 31	100	Limited quota	Doe or fawn

Hunt Area	Туре	Dates o Opens	f Seasons Closes	Quota	License	Limitations
34	1	Sep. 20	Oct. 14	800	Limited quota	Any antelope
34	6	Sep. 20	Dec. 31	500	Limited quota	Doe or fawn
37	ī	Sep. 20	Oct. 14	225	Limited quota	Any antelope
37	6	Sep. 20	Oct. 14	75	Limited quota	Doe or fawn
38	I	Oct. 5	Oct. 31	1100	Limited quota	Any antelope
38	6	Oct. 5	Oct. 31	875	Limited quota	Doe or fawn
38		Nov. 1	Dec. 31			Unused Area 38 Type 1 and Type 6 licenses valid for doe or fawn
41	I	Sep. 25	Oct. 31	50	Limited quota	Any antelope
41	6	Sep. 25	Oct. 31	50	Limited quota	Doe or fawn
42	1	Sep. 25	Oct. 31	400	Limited quota	Any antelope
42	6	Sep. 25	Oct. 31	50	Limited quota	Doe or fawn
43	1	Sep. 15	Oct. 14	400	Limited quota	Any antelope
43	6	Sep. 15	Oct. 14	450	Limited quota	Doe or fawn
44	1	Sep. 13	Oct. 5	150	Limited quota	Any antelope
44	6	Sep. 13	Oct. 5	150	Limited quota	Doe or fawn
45	1	Sep. 13	Sep. 30	350	Limited quota	Any antelope
45	6	Sep. 13	Sep. 30	350	Limited quota	Doe or fawn
45		Oct. I	Oct. 14	D20		Unused Area 45 Type 1 and Type 6 licenses valid south of Wyoming Highway 130
46	1	Sep. 25	Oct. 31	100	Limited quota	Any antelope
46	2	Oct. 5	Oct. 31	150	Limited quota	Any antelope
46	6	Sep. 25	Oct. 31	75	Limited quota	Doe or fawn
46	7	Oct. 5	Oct. 31	75	Limited quota	Doe or fawn
47	I	Sep. 25	Oct. 31	400	Limited quota	Any antelope
47	2	Oct. 5	Oct. 31	150	Limited quota	Any antelope
47	6	Sep. 25	Oct. 31	75	Limited quota	Doe or fawn
47	7	Oct. 5	Oct. 31	75	Limited quota	Doe or fawn
48	1	Sep. 25	Oct. 31	150	Limited quota	Any antelope
48	2	Oct. 5	Oct. 31	150	Limited quota	Any antelope
48	6	Sep. 25	Oct. 31	50	Limited quota	Doe or fawn
48	7	Oct. 5	Oct. 31	50	Limited quota	Doe or fawn
50	I	Sep. 16	Oct. 31	300	Limited quota	Any antelope
50	6	Sep. 16	Oct. 31	100	Limited quota	Doe or fawn
50	0	Sep. I	Sep. 15	50	Limited quota	Any antelope, muzzle-loading firearms only
51	1	Sep. 16	Nov. 14	50	Limited quota	Any antelope
51	6	Sep. 16	Nov. 14	50	Limited quota	Doe or fawn

Hunt		Dates of	Seasons		J. J. J. J.	
Area	Type	Opens	Closes	Quota	License	Limitations
52	1	Sep. 16	Oct. 31	100	Limited quota	Any antelope
52	2	Sep. 16	Nov. 14	100	Limited quota	Any antelope valid south of North Spring Creek
52	6	Sep. 16	Oct. 31	75	Limited quota	Doe or fawn
52	7	Sep. 16	Nov. 14	100	Limited quota	Doe or fawn valid south of North Spring Creek
53	1	Sep. 20	Oct. 31	100	Limited quota	Any antelope
53	7	Sep. 1	Oct. 31	25	Limited quota	Doe or fawn valid on or within one (1) mile of irrigated land
55	1	Sep. 20	Oct. 31	100	Limited quota	Any antelope
55	6	Sep. 20	Oct. 31	25	Limited quota	Doe or fawn
56	1	Sep. 20	Oct. 31	50	Limited quota	Any antelope
57	1	Sep. 20	Oct. 31	225	Limited quota	Any antelope
57	7	Sep. I	Oct. 31	25	Limited quota	Doe or fawn valid on or within one (1) mile of private land south of Carbon County Road 700 and east of Carbon County Road 730
58	1	Sep. 20	Oct. 31	30	Limited quota	Any antelope
59	1	Sep. 20	Oct. 31	250	Limited quota	Any antelope
60	1	Sep. 20	Oct. 22	50	Limited quota	Any antelope
60	6	Sep. 20	Oct. 22	25	Limited quota	Doe or fawn
61	1	Sep. 13	Oct. 14	150	Limited quota	Any antelope
61	6	Sep. 13	Oct. 14	25	Limited quota	Doe or fawn
62	1	Sep. 13	Oct. 31	40	Limited quota	Any antelope
62	2	Sep. 13	Oct. 31	75	Limited quota	Any antelope valid east of the Continental Divide and north of Wise Dugout Draw
62	7	Aug. 15	Oct. 31	25	Limited quota	Doe or fawn valid on private land in the Muddy Creek drainage
63	1	Sep. 20	Oct. 31	100	Limited quota	Any antelope
63	2	Sep. 20	Oct. 31	200	Limited quota	Any antelope valid east of the Buzzard Road (Natrona County Road 410-Carbon County Road 497)
64	1	Sep. 20	Oct. 22	100	Limited quota	Any antelope
64	6	Sep. 20	Oct. 22	50	Limited quota	Doe or fawn
65	1	Sep. 20	Oct. 22	75	Limited quota	Any antelope
65	6	Sep. 20	Oct. 22	25	Limited quota	Doe or fawn
65	7	Sep. 1	Oct. 31	75	Limited quota	Doe or fawn valid north of the Little Popo Agie River
66	1	Sep. 20	Oct. 22	75	Limited quota	Any antelope
66	6	Sep. 20	Oct. 22	75 .	Limited quota	Doe or fawn
67	1	Sep. 20	Oct. 22	250	Limited quota	Any antelope
67	6	Sep. 20	Oct. 22	25	Limited quota	Doe or fawn

Area	Type	Opens	Seasons Closes	Quota	License	Limitations
68	1	Sep. 20	Oct. 22	250	Limited quota	Any antelope
68	6	Sep. 20	Oct. 22	25	Limited quota	Doe or fawn
69	1	Sep. 15	Oct. 31	75	Limited quota	Any antelope
69	6	Sep. 15	Oct. 31	25	Limited quota	Doe or fawn
70	1	Sep. 15	Oct. 31	100	Limited quota	Any antelope
70	6	Sep. 15	Nov. 30	100	Limited quota	Doe or fawn
71	1	Sep. 15	Oct. 31	100	Limited quota	Any antelope
71	6	Sep. 15	Oct. 31	50	Limited quota	Doe or fawn
72	I	Sep. 15	Oct. 31	400	Limited quota	Any antelope
72	6	Sep. 15	Oct. 31	100	Limited quota	Doe or fawn
73	1 _	Sep. 15	Oct. 31	800	Limited quota	Any antelope
73	6	Sep. 15	Oct. 31	100	Limited quota	Doe or fawn
74	1	Sep. 20	Oct. 22	200	Limited quota	Any antelope
74	6	Sep. 20	Oct. 22	25	Limited quota	Doe or fawn
75	1	Sep. 20	Oct. 22	300	Limited quota	Any antelope
75	6	Sep. 20	Oct. 22	25	Limited quota	Doe or fawn
76	1	Oct. 1	Oct. 31	150	Limited quota	Any antelope
76	2	Aug. 15	Sep. 30	25	Limited quota	Any antelope valid on or within one- half (1/2) mile of irrigated land
76	6	Sep. I	Oct. 31	50	Limited quota	Doe or fawn valid on or within one- half (1/2) mile of irrigated land
77	1	Sep. 20	Oct. 14	75	Limited quota	Any antelope
77	2	Aug. 15	Sep. 19	35	Limited quota	Any antelope valid on or within one- half (1/2) mile of irrigated land
77	6	Aug. 15	Nov. 15	100	Limited quota	Doe or fawn valid on or within one- half (1/2) mile of irrigated land
78	1	Sep. 20	Oct. 31	125	Limited quota	Any antelope
78	6	Aug. 15	Nov. 30	75	Limited quota	Doe or fawn valid on or within one- half (1/2) mile of irrigated land
78	7	Sep. I	Nov. 30	150	Limited quota	Doe or fawn valid in the Shoshone River drainage
79	6	Sep. I	Oct. 31	50	Limited quota	Doe or fawn valid on or within one- half (1/2) mile of irrigated land
79	9	Aug. 15	Sep. 30	30	Limited quota	Any antelope, archery only
80	1	Sep. 1	Sep. 30	75	Limited quota	Any antelope
80	6	Sep. 1	Oct. 31	50	Limited quota	Doe or fawn valid in the Shoshone River drainage
18	I	Oct. I	Nov. 15	125	Limited quota	Any antelope
18	6	Oct. 1	Nov. 15	50	Limited quota	Doe or fawn valid west of Wyoming Highway 120

Hunt		Dates of Seasons		2 - 6		
Area	Type	Opens	Closes	Quota	License	Limitations
82	1	Sep. 20	Oct. 14	150	Limited quota	Any antelope
82	6	Aug. 15	Oct. 31	50	Limited quota	Doe or fawn valid on or within one- half (1/2) mile of irrigated land east of Wyoming Highway 120
82	7	Sep. 20	Oct. 14	75	Limited quota	Doe or fawn valid west of Wyoming Highway 120
82	8	Oct. 15	Nov. 30	50	Limited quota	Doe or fawn valid in Big Horn County
83	1	Sep. 20	Nov. 7	250	Limited quota	Any antelope
83	6	Aug. 15	Nov. 15	100	Limited quota	Doe or fawn valid on or within one- half (1/2) mile of irrigated land
84	1	Sep. 20	Oct. 22	75	Limited quota	Any antelope
84	6	Sep. 20	Oct. 22	75	Limited quota	Doe or fawn
85	1	Sep. 10	Oct. 31	15	Limited quota	Any antelope
86	1	Sep. 10	Oct. 31	50	Limited quota	Any antelope
86	6	Sep. 10	Oct. 31	25	Limited quota	Doe or fawn
87	1	Sep. 10	Oct. 31	200	Limited quota	Any antelope, except that portion of Area 87 within one (1) mile north and one (1) mile west of the junction of U.S. Highway 191 and Wyoming Highway 352 shall be closed
87	2	Sep. 25	Oct. 31	150	Limited quota	Any antelope, except that portion of Area 87 within one (1) mile north and one (1) mile west of the junction of U.S. Highway 191 and Wyoming Highway 352 shall be closed
87	6	Sep. 10	Oct. 31	150	Limited quota	Doe or fawn, except that portion of Area 87 within one (1) mile north and one (1) mile west of the junction of U.S. Highway 191 and Wyoming Highway 352 shall be closed
87	7	Sep. 25	Oct. 31	150	Limited quota	Doe or fawn, except that portion of Area 87 within one (1) mile north and one (1) mile west of the junction of U.S. Highway 191 and Wyoming Highway 352 shall be closed

Hunt		Dates of	Seasons	INCOME.		
Area	Туре	Opens	Closes	Quota	License	Limitations
88	1	Sep. 10	Oct. 31	300	Limited quota	Any antelope, except that portion of Area 88 on B.L.M. land immediately west of and adjacent to the East Green River Road (Sublette County Road 23-110) and west of Sublette County Road 23-179 shall be closed
88	6	Oct. 1	Oct. 31	325	Limited quota	Doe or fawn, except that portion of Area 88 on B.L.M. land immediately west of and adjacent to the East Green River Road (Sublette County Road 23-110) and west of Sublette County Road 23-179 shall be closed
89	I	Sep. 10	Oct. 31	200	Limited quota	Any antelope
89	2	Oct. 10	Oct. 31	125	Limited quota	Any antelope
89	6	Oct. I	Oct. 31	375	Limited quota	Doe or fawn
89	7	Oct. I	Oct. 31	25	Limited quota	Doe or fawn valid south of Wyoming Highway 351 and east of U.S. Highway 189
90	1	Sep. 10	Oct. 31	225	Limited quota	Any antelope valid east of U.S. Highway 191
90	2	Sep. 10	Oct. 31	175	Limited quota	Any antelope valid west of U.S. Highway 191
90	6	Aug. 15	Sep. 9	200	Limited quota	Doe or fawn valid on private land east of U.S. Highway 191
90	6	Sep. 10	Oct. 31			Unused Area 90 Type 6 licenses doe or fawn valid east of U.S. Highway 191
90	7	Sep. 10	Oct. 31	75	Limited quota	Doe or fawn valid west of U.S. Highway 191
91	1	Sep. 10	Oct. 31	400	Limited quota	Any antelope
91	6	Sep. 10	Oct. 31	225	Limited quota	Doe or fawn
91	7	Aug. 15	Oct. 31	125	Limited quota	Doe or fawn valid on private land and Bureau of Reclamation land within Sweetwater County
92	Ī	Sep. 10	Oct. 31	150	Limited quota	Any antelope
92	7	Sep. 10	Oct. 31	50	Limited quota	Doe or fawn valid within the Farson- Eden Irrigation Project
93	I	Sep. I0	Oct. 31	400	Limited quota	Any antelope
93	6	Sep. 10	Oct. 31	25	Limited quota	Doe or fawn
93	7	Sep. 10	Oct. 31	150	Limited quota	Doe or fawn valid north and west of Wyoming Highway 189
94	1	Sep. 10	Oct. 31	450	Limited quota	Any antelope
94	6	Sep. 10	Oct. 31	250	Limited quota	Doe or fawn
94	7	Sep. 10	Oct. 31	200	Limited quota	Doe or fawn valid on or within one (1) mile of irrigated land

Hunt	- 0.00		Seasons			
Area	Type	Opens	Closes	Quota	License	Limitations
95	I	Sep. 10	Oct. 31	325	Limited quota	Any antelope
95	7	Sep. 10	Oct. 31	75	Limited quota	Doe or fawn valid on irrigated land
96	1	Sep. 10	Oct. 31	50	Limited quota	Any antelope
96	7	Sep. 10	Oct. 31	25	Limited quota	Doe or fawn valid within the Farson- Eden Irrigation Project
97, 117	1	Sep. 20	Oct. 22	300	Limited quota	Any antelope
97, 117	2	Aug. 15	Oct. 22	50	Limited quota	Any antelope valid in Area 97 south of U.S. Highway 26 and in all of Area 117
97, 117	6	Sep. 20	Oct. 22	150	Limited quota	Doe or fawn
97, 117	7	Aug. 15	Oct. 22	75	Limited quota	Doe or fawn valid in Area 97 south of U.S. Highway 26 and in all of Area 117
98	1	Sep. 10	Oct. 31	200	Limited quota	Any antelope
98	6	Sep. 10	Oct. 31	300	Limited quota	Doe or fawn
99	1	Sep. 10	Oct. 31	225	Limited quota	Any antelope
99	6	Sep. 10	Oct. 31	400	Limited quota	Doe or fawn
99	7	Sep. 10	Oct. 31	50	Limited quota	Doe or fawn valid north and west of Wyoming Highway 410 and west of Uinta County Road 271
99	0	Sep. 1	Oct. 31	50	Limited quota	Any antelope, muzzle-loading firearms only
100	1	Sep. 10	Oct. 31	200	Limited quota	Any antelope
100	6	Sep. 10	Oct. 31	150	Limited quota	Doe or fawn
100	7	Sep. 10	Oct. 31	100	Limited quota	Doe or fawn valid west of the Bear River Divide
102	1	Oct. 15	Nov. 15	500	Limited quota	Any antelope
102	6	Sep. 1	Sep. 30	500	Limited quota	Doe or fawn valid on private land
102	6	Oct. 15	Nov. 15			Unused Area 102 Type 6 licenses valid in the entire area
103	1	Oct. 5	Oct. 31	375	Limited quota	Any antelope
103	6	Oct. 5	Dec. 31	250	Limited quota	Doe or fawn
103	7	Oct. 5	Dec. 31	175	Limited quota	Doe or fawn valid south of Cottonwood Creek
106	1	Sep. 20	Oct. 22	100	Limited quota	Any antelope
106	6	Sep. 20	Oct. 22	25	Limited quota	Doe or fawn
107	Ī	Sep. 10	Oct. 22	50	Limited quota	Any antelope
107	6	Sep. 10	Oct. 22	50	Limited quota	Doe or fawn
107	0	Aug. 20	Sep. 9	50	Limited quota	Any antelope, muzzle-loading firearms and handguns only
108	1	Sep. 20	Oct. 31	75	Limited quota	Any antelope
108	6	Sep. 20	Oct. 31	50	Limited quota	Doe or fawn

Hunt		Dates of	Seasons		2017017	
Area	Type	Opens	Closes	Quota	License	Limitations
109	I	Sep. 15	Nov. 30	350	Limited quota	Any antelope
109	6	Sep. 15	Nov. 30	300	Limited quota	Doe or fawn
110	1	Sep. 20	Oct. 14	100	Limited quota	Any antelope
110	6	Sep. 20	Oct. 14	25	Limited quota	Doe or fawn
111	1	Sep. 20	Oct. 14	100	Limited quota	Any antelope
111	6	Sep. 20	Oct. 14	50	Limited quota	Doe or fawn
111		Nov. 15	Dec. 31			Unused Area 111 Type 1 and Type 6 licenses valid for doe or fawn
I 12	I	Sep. 20	Oct. 31	100	Limited quota	Any antelope
I 13	1	Oct. I	Oct. 31	200	Limited quota	Any antelope
113	2	Oct. 11	Oct. 31	200	Limited quota	Any antelope
113	6	Oct. 1	Oct. 31	350	Limited quota	Doe or fawn
114	1	Oct. 1	Oct. 31	50	Limited quota	Any antelope
114	2	Aug. 15	Sep. 30	50	Limited quota	Any antelope valid on or within one- half (1/2) mile of irrigated land
I 14	6	Aug. 15	Nov. 30	200	Limited quota	Doe or fawn valid on or within one- half (1/2) mile of irrigated land
115	Ī	Oct. 1	Oct. 31	150	Limited quota	Any antelope
115	6	Sep. I	Oct. 31	200	Limited quota	Doe or fawn valid east of the Nowood River or south and west of Cornell Gulch or Nowater Stock Trail (B.L.M. Road 1404)

Section 3. Special Archery Seasons. Hunt Areas listed in this section shall have special archery hunting seasons starting on the dates as specified in this Section. Special archery seasons close when the earliest any antelope season for the Hunt Area opens as listed in Section 2 of this Chapter. Archers shall possess a limited quota antelope license in addition to an archery license in order to hunt antelope during any special archery season.

Archers shall only hunt in the Hunt Area(s) and for the sex of antelope set forth by the limitations of their license as specified in Section 2 of this Chapter.

Hunt Area	Opening Date	Limitations
1-5, 17	Sep. 1	Refer to Section 2 of this Chapter
6-11, 15, 16, 18-27, 29-32, 34, 37, 38, 41-48, 50-53, 55-78, 80-100, 102, 103,106-115, 117	Aug. 15	Refer to Section 2 of this Chapter

Section 4. Disabled Hunter Season Extension.

Any person qualified for and in possession of a Disabled Hunter Permit issued by the Department in accordance with Commission regulation may hunt antelope five (5) days prior to the earliest opening date in the Hunt Area(s) and for the sex of antelope set forth by the limitations of their license as specified in Section 2 of this Chapter.

#### Section 5. Hunt Area Descriptions.

Area and Number.

- Area 1. Crook. Beginning where Wyoming Highway 112 crosses the Wyoming-Montana state line; southwesterly along said highway to Wyoming Highway 24 in the town of Hulett; southerly along said highway to U.S. Highway 14; westerly along said highway to the Cabin Creek Road (Crook County Road 116); northwesterly along said road to the Oshoto Road (Crook County Road 263); westerly along said road to the "D" Road (Crook County Road 68); northerly along said road to the Rocky Point Road in Campbell County (Campbell County Road 85); northerly along said road to the Wyoming-Montana state line; easterly along said line to Wyoming Highway 112.
- Area 2. Bearlodge. Beginning where Wyoming Highway 112 crosses the Wyoming-Montana state line; easterly along said line to the Wyoming-South Dakota state line; southerly along said line to Interstate Highway 90; westerly along said Interstate Highway to the town of Sundance and U.S. Highway 14; northwesterly along said highway to Wyoming Highway 24; northerly along said highway to Wyoming Highway 112 in the town of Hulett; northeasterly along said highway to the Wyoming-Montana state line.
- Area 3. Keyhole. Beginning where Interstate Highway 90 intersects U.S. Highway 14 in the town of Sundance; southerly and westerly along Interstate Highway 90 to its intersection with the "D" Road (Crook County Road 68); northerly along said road to the Oshoto Road (Crook County Road 263); easterly along said road to the Cabin Creek Road (Crook County Road 116); southerly and easterly along said road to U.S. Highway 14; easterly and southerly along said highway to Interstate Highway 90 in the town of Sundance.
- Area 4. Arch Creek. Beginning in the town of Upton at the junction of U.S. Highway 16 and Wyoming Highway 116; westerly and northerly along U.S. Highway 16 to Interstate Highway 90 at the town of Moorcroft; easterly along said Interstate Highway to the town of Sundance and Wyoming Highway 116; southerly and westerly along said highway to its junction with U.S. Highway 16 in the town of Upton.
- Area 5. Inyan Kara. Beginning where Interstate Highway 90 crosses the Wyoming-South Dakota state line; southerly along said line to U.S. Highway 16; northerly and westerly along said highway to Wyoming Highway 116 in the town of Upton; northerly and easterly along said highway to the town of Sundance and Interstate Highway 90; easterly along said Interstate Highway to the Wyoming-South Dakota state line.
- Area 6. South Newcastle. Beginning where U.S. Highway 16 intersects the Wyoming-South Dakota state line; southerly along said line to the Dewey Road (Weston County Road 2); northwesterly along said road to U.S. Highway 85; southerly along said highway to Cheyenne River Road (Weston County Road 54); westerly along said road to the Lynch Road (Weston County Road 7A); northerly along said road to Wyoming Highway 450; northeasterly along said highway to U.S. Highway 16; southeasterly along said highway to the Wyoming-South Dakota state line.
- Area 7. South Upton. Beginning where Wyoming Highway 450 intersects U.S. Highway 16; southwesterly along Wyoming Highway 450 to the Keeline Road (U.S.F.S. Road 930); northwesterly along said road to Black Thunder Creek; easterly down said creek to Bacon Creek; northerly up said creek to Newel Prong; northerly up said prong to the divide between the Cheyenne River and Belle Fourche River; northeasterly along said divide to the divide between Four Horse Creek and Raven Creek; northwesterly along said divide to the Belle Fourche River; northeasterly down said river to Interstate Highway 90; easterly along said highway to U.S. Highway 16; southeasterly along said highway to Wyoming Highway 450.
- Area 8. Niobrara. Beginning where the Boner Road (Niobrara County Road 18) crosses the Wyoming-South Dakota state line; westerly along said road to U.S. Highway 85; southerly along said

highway to Wyoming Highway 270; westerly along said highway to Wyoming Highway 272; northerly along said highway to the North Lance Creek Road (Niobrara County Road 14); northerly and westerly along said road to the Niobrara-Converse county line and the Dull Center Road (Converse County Road 38); westerly along said road to the Clareton Road (Converse County Road 39); northerly along said road to the Niobrara-Weston county line and the Lynch Road (Weston County Road 7A); northerly along said road to the Cheyenne River Road (Weston County Road 54); easterly along said road to U.S. Highway 85; northerly along said highway to the Dewey Road (Weston County Road 2); easterly along said road to the Wyoming-South Dakota state line; southerly along said line to the Boner Road (Niobrara County Road 18).

- Area 9. Lance Creek. Beginning where U.S. Highway 20 crosses the Wyoming-Nebraska state line; westerly along said highway to the Twenty Mile Creek Road (Converse County Road 46) at Lost Springs; northerly along said road to the Manning Road (Converse County Road 53); easterly along said road to the Converse-Niobrara county line and the Twenty Mile Road (Niobrara County Road 23); easterly along said road to Wyoming Highway 271; easterly along said highway to the town of Lance Creek and Wyoming Highway 270; northerly and easterly along said highway to U.S. Highway 85; northerly along said highway to the Boner Road (Niobrara County Road 18); easterly along said road to the Wyoming-South Dakota state line; southerly along said line to the Wyoming-Nebraska state line; southerly along said line to U.S. Highway 20.
- Area 10. Lake De Smet. Beginning at the junction of U.S. Highways 14 and 16 at Ucross; southerly along U.S. Highway 16 to Interstate Highway 90; northwesterly along said highway to U.S. Highway 14; southeasterly along said highway to U.S. Highway 16 at Ucross.
- Area 11. Rawhide Butte. Beginning where U.S. Highway 20 intersects the Wyoming-Nebraska state line; southerly along said line to the North Platte River; northwesterly up said river to Glendo Dam; northerly along the eastern shore of Glendo Reservoir to the North Platte River; northwesterly up said river to Interstate Highway 25; northerly along said highway to U.S. Highway 20 at the Orin Junction; easterly along said highway to the Wyoming-Nebraska state line.
- Area 15. Clearmont. Beginning where the Powder River crosses the Wyoming-Montana state line; southerly up said river to U.S. Highway 14; westerly along said highway to Interstate Highway 90; northwesterly along said highway to the Wyoming-Montana state line; easterly along said line to the Powder River.
- Area 16. Ucross. Beginning where U.S. Highway 14 crosses the Powder River; southerly up said river to Interstate Highway 90; northwesterly along said highway to U.S. Highway 16; northeasterly along said highway to U.S. Highway 14; easterly along said highway to the Powder River.
- Area 17. Gillette. Beginning where Wyoming Highway 59 crosses the Wyoming-Montana state line; southerly along said highway to U.S. Highway 14-16; southerly along said highway to Interstate Highway 90 west of the town of Gillette; westerly along said highway to the Powder River; northerly down said river to the Wyoming-Montana state line; easterly along said line to Wyoming Highway 59.
- Area 18. Rockypoint. Beginning where the Rocky Point Road crosses the Wyoming-Montana state line; southerly along said road to the "D" Road; southerly along said road to Cabin Creek; westerly up said creek to the Cabin-Mitchell Creek hydrographic divide; westerly along said divide to Mitchell Creek; westerly down said creek to the Spring Creek Road north of Adon; southerly and westerly along said road to the Cow Creek Road; westerly along said road to Wyoming Highway 59; northerly along said highway to the Wyoming-Montana state line; easterly along said line to the Rocky Point Road.
- Area 19. Rozet. Beginning where the "D" Road crosses Cabin Creek; southerly along said road to Interstate Highway 90; westerly along said highway to U.S. Highway 14-16 west of the city of Gillette; northerly along said highway to Wyoming Highway 59; northerly along said highway to the Cow Creek Road; easterly along said road to the Spring Creek Road north of Adon; northeasterly along said road to

Mitchell Creek; easterly up said creek to the Mitchell Creek-Cabin Creek hydrographic divide; easterly along said divide to Cabin Creek; easterly down said creek to the "D" Road.

- Area 20. Upper Powder River. Beginning at the junction of the Trabing Road (Johnson County Road 13) and Interstate Highway 25; southerly along said highway to Wyoming Highway 191; westerly along said highway to Wyoming Highway 190; southerly along said highway to the town of Barnum and the Barnum Mountain Road; westerly along said road to the Hazelton Road (Washakie County Road 81-Johnson County Road 3); northerly along said road to the Gold Mine Road (U.S.F.S. Road 452); northerly along said road to the Canyon Creek Road (U.S.F.S. Road 25); northerly along said road to U.S. Highway 16; easterly along said highway to the Crazy Woman Canyon Road (Johnson County Road 14); easterly along said road to Wyoming Highway 196; northerly along said highway to the Trabing Road (Johnson County Road 13); easterly along said road to Interstate Highway 25.
- Area 21. Middle Fork. Beginning at the town of Kaycee and Interstate Highway 25; southeasterly along said highway to the Midwest interchange and the Smoky Gap Road (Natrona County Road 115); westerly along said road to the Dead Horse Road (Natrona County Road 114); southwesterly along said road to the Wild Horse Trail (Natrona County Road 113); westerly along said road to the 33 Mile Road (Natrona County Road 110); northwesterly along said road to the Hazelton Road (Washakie County Road 81); northerly along said road to the Barnum Mountain Road; easterly along said road to the town of Barnum and Wyoming Highway 190; northeasterly along said highway to Wyoming Highway 191; easterly along said highway to Interstate Highway 25.
- Area 22. Crazy Woman. Beginning where Interstate Highway 90 crosses the Powder River; southerly up said river to Wyoming Highway 192; westerly along said highway to Interstate Highway 25; northerly along said highway to Interstate Highway 90; southeasterly along said highway to the Powder River.
- Area 23. Pumpkin Buttes. Beginning at the junction of U.S. Highway 14-16 and Wyoming Highway 59 at the city of Gillette; southerly along Wyoming Highway 59 to Wyoming Highway 387 at Reno Junction; southwesterly along Wyoming Highway 387 to Wyoming Highway 192; northwesterly along said highway to the Powder River at Sussex; northerly down said river to Interstate Highway 90; easterly along said highway to U.S. Highway 14-16 at the city of Gillette; easterly along said highway to Wyoming Highway 59.
- Area 24. Thunder Basin. Beginning where Interstate Highway 90 crosses the Belle Fourche River; southwesterly up said river to the divide between Four Horse Creek and Raven Creek; southeasterly along said divide to the divide between the Cheyenne River and Belle Fourche River Divide; southwesterly along said divide to Newel Prong; southerly down said prong to Bacon Creek; southerly down said creek to Black Thunder Creek; westerly up said creek to the Keeline Road (U.S.F.S. Road 930); southeasterly along said road to Wyoming Highway 450; westerly along said highway to Wyoming Highway 59; northerly along said highway to Interstate Highway 90; easterly along said highway to the Belle Fourche River.
- Area 25. Ormsby. Beginning where Wyoming Highway 259 intersects Wyoming Highway 387 at the town of Midwest; northeasterly along Wyoming Highway 387 to the top of Pine Ridge; southerly along the top of Pine Ridge to Blue Hill and the head of the West Fork of Sand Creek; southeasterly down said creek to Sand Creek; southeasterly along said creek to the 55 Ranch Road (Converse County Road 23); southerly along said road to Wyoming Highway 95; southwesterly along said highway to the North Platte River; westerly up said river to Interstate Highway 25 in the city of Casper; northerly along said highway to Wyoming Highway 259; easterly along said highway to Wyoming Highway 387 at the town of Midwest.
- Area 26. Bear Creek. Beginning where Wyoming Highway 387 intersects Wyoming Highway 59 at Reno Junction; southerly along Wyoming Highway 59 to the North Platte River at the town of Douglas; westerly up said river to Wyoming Highway 95; northeasterly along said highway to the 55 Ranch Road (Converse County Road 23); northerly up said road to Sand Creek; northwesterly up said

creek to the West Fork of Sand Creek; northwesterly up said creek to the top of Pine Ridge at Blue Hill; northerly along the top of Pine Ridge to Wyoming Highway 387; northeasterly along said highway to Wyoming Highway 59 at Reno Junction.

Area 27. Bill. Beginning at the junction of Wyoming Highways 59 and 450; easterly along Wyoming Highway 450 to the Lynch Road (Weston County Road 7A); southerly along said road to the Weston-Converse county line and the Clareton Road (Converse County Road 39); southerly along said road to the Dull Center Road (Converse County Road 38); westerly along said road to the Rochelle Hills Road (U.S.F.S. Road 933); northerly along said road to the Cheyenne River; westerly up said river to its confluence with Antelope Creek and the Dry Fork of the Cheyenne River; southwesterly up the Dry Fork of the Cheyenne River to Wyoming Highway 59; northerly along said highway to the junction of Wyoming Highways 59 and 450.

Area 29. Shawnee. Beginning where Interstate Highway 25 crosses the North Platte River immediately south of Orin Junction; westerly and northerly up said river to Wyoming Highway 59 at the town of Douglas; northerly along said highway to the Dry Fork of the Cheyenne River; northeasterly down said fork to its confluence with Antelope Creek and the Cheyenne River; easterly down the Cheyenne River to the Rochelle Hills Road (U.S.F.S. Road 933); southerly along said road to the Dull Center Road (Converse County Road 38); easterly along said road to the Converse-Niobrara county line and the North Lance Creek Road (Niobrara County Road 14); easterly and southerly along said road to Wyoming Highway 272; southerly along said highway to Wyoming Highway 270; southwesterly along said highway to the town of Lance Creek and Wyoming Highway 271; westerly along said highway to the Twenty Mile Road (Niobrara County Road 23); westerly along said road to the Converse-Niobrara County line and the Manning Road (Converse County Road 53); westerly along said road to the Twenty Mile Creek Road (Converse County Road 46); southerly along said road to U.S. Highway 18-20 at the town of Lost Springs; westerly along said highway to Interstate Highway 25 at Orin Junction; southerly along said highway to the North Platte River.

Area 30. LaPrele. Beginning at the confluence of Deer Creek and the North Platte River at the town of Glenrock; easterly and southerly down said river to the Jackalope Warm Springs and the Esterbrook Highway (Wyoming Highway 94); southerly along said highway to the Esterbrook Road (Converse County Road 5); southerly along said road to the town of Esterbrook and U.S.F.S. Road 633; easterly and southerly along said road to the divide between Soldier Creek and Horseshoe Creek; southerly along said divide to the divide between Horseshoe Creek and the North Laramie River; westerly and northerly along said divide to Blacktail Peak and the head of South Fork Creek tributary to LaBonte Creek; northerly down said creek to U.S.F.S. Road 658; westerly along said road to the Old Fort Fetterman Road (Converse County Road 16); northerly along said road to the divide between Corduroy Creek and Rocky Ford Creek; westerly along said divide to the divide between LaPrele Creek and the Little Medicine Bow River; westerly along said divide to the Converse-Albany county line; westerly along said line to the Little Medicine Road (Albany County Road 62); southwesterly along said road to U.S.F.S. Road 660; northwesterly along said road to Curry Creek; northwesterly down said creek to Deer Creek; northerly down said creek to the North Platte River at the town of Glenrock.

Area 31. Hat Six. Beginning where the Casper city limits intersect Wyoming Highway 251 (Casper Mountain Road); easterly and northerly along said city limits to the North Platte River; easterly down said river to Deer Creek at the town of Glenrock; southerly along said creek to Sawmill Creek; southerly and westerly up said creek to the top of Reno Hill and the divide between Soldier Creek and the West Fork of Deer Creek; westerly along said divide to the divide between the East Fork of Bates Creek and the West Fork of Deer Creek; westerly along said divide to the divide between Kerfoot Creek and the West Fork of Deer Creek; westerly along said divide to the divide between the West Fork of Deer Creek, Kerfoot Creek and Smith Creek; northerly and westerly along said divide to the head of Smith Creek; northerly across Muddy Mountain along the divide of Corral Creek and Otter Creek to the divide between Red Creek and the Clear Fork of Muddy Creek; northerly along said divide to the Circle Drive Road

(Natrona County Road 505); northerly along said road to Wyoming Highway 251; northerly along said highway to the Casper city limits.

Area 32. Bates Creek. Beginning where the Pathfinder Dam crosses the North Platte River; easterly and northerly down said river to the Casper city limits; southerly and easterly along said limits to Wyoming Highway 251 (Casper Mountain Road); southerly along said road to the Circle Drive Road (Natrona County Road 505); southerly along said road to the divide between Red Creek and the Clear Fork of Muddy Creek; southerly along said divide to the divide between Corral Creek and Otter Creek; southerly across Muddy Mountain along said divide to the head of Smith Creek; southerly and easterly to the divide between Smith Creek, Kerfoot Creek and the West Fork of Deer Creek; easterly along said divide to the divide between Kerfoot Creek and the West Fork of Deer Creek; easterly along said divide to the divide between Spruce Creek and the West Fork of Deer Creek; easterly along said divide to the divide between the East Fork of Bates Creek and West Fork of Deer Creek; easterly along said divide to the divide between Soldier Creek and the West Fork of Deer Creek; easterly along said divide to Reno Hill and the head of Sawmill Creek; easterly and northerly down said creek to Deer Creek; southerly up said creek to Curry Creek; southeasterly up said creek to U.S.F.S. Road 660; westerly along said road to its termination at the Squaw Springs Trail Road; southwesterly along said road to the Bates Creek Road (Natrona County Road 402); southwesterly along said road to the Spring Creek Road; westerly along said road to the Lone Tree Road (B.L.M. Road 3141); southerly along said road to the Shirley Ridge Road (Carbon County Road 2); southwesterly along said road to Wyoming Highway 77; southerly along said highway to the Chalk Mountain Road (B.L.M. Road 3129); westerly and northerly along said road to the Dry Creek Road (Carbon County Road 103); northwesterly along said road to the south fork of Canyon Creek; westerly and northerly down said fork to Canyon Creek; westerly down said creek to the east shore of Pathfinder Reservoir; northeasterly along said east shore to the Pathfinder Dam and the North Platte River.

Area 34. Goshen Hole. Beginning where Interstate Highway 25 crosses the Laramie River; northeasterly down said river to the North Platte River; southerly down said river to the Wyoming-Nebraska state line; southerly along said line to Interstate Highway 80; westerly along said highway to Interstate Highway 25; northeasterly along said highway to the Laramie River.

Area 37. Harriman. Beginning at the city of Laramie and Interstate Highway 80; southeasterly along said highway to Interstate Highway 25 at the city of Cheyenne; southerly along said highway to the Wyoming-Colorado state line; west along said line to U.S. Highway 287; northerly along said highway to Interstate Highway 80.

Area 38. Iron Mountain. Beginning in the city of Laramie and U.S. Highway 30; northerly along said highway to where U.S. Highway 30 crosses the Laramie River; northeasterly down said river to Interstate Highway 25; southerly along said highway to Interstate Highway 80; westerly along said highway to the city of Laramie.

Area 41. Laramie Peak. Beginning where the Big Laramie River crosses the Dodge Ranch Road; northerly along said road to the Garrett Road (Albany County Road 713); northerly and westerly along said road to the Fetterman Road (Albany County Road 61); southerly along said road to the Mule Creek Road (Albany County Road 64); northwesterly along said road to Albany County Road 610; northerly along said road to Sheep Creek; northerly up said creek to the southern boundary of the Laramie Peak Division of the Medicine Bow National Forest; northwesterly along said boundary to the Albany-Converse county line; east along said line to LaPrele Creek; southerly up said creek to the divide between LaPrele Creek and the Little Medicine Bow River; easterly along said divide to the divide between Corduroy Creek and Rocky Ford Creek; easterly along said divide to the Fetterman Road (Albany County Road 61); southerly along said road to U.S.F.S. Road 658; easterly along said road to South Fork Creek, tributary to LaBonte Creek; southerly up said creek to the divide between Horseshoe Creek and the North Laramie River; southeasterly along said divide to the head of Friend Creek; southerly down said creek to Bear Creek; easterly down said creek to the North Laramie River; easterly down said river to the Cottonwood Park Road (Albany County Road 71); southerly down said road to its junction with the Palmer

Canyon Road (Albany County Road 721); easterly along said road to Ashley Creek; southerly down said creek to Duck Creek; easterly down said creek to the Big Laramie River; southerly and westerly up said river to the Dodge Ranch Road.

- Area 42. Laramie Plains. Beginning at the junction of the Marshall Road (Albany County Road 610) and U.S. Highway 30 north of the town of Rock River; northeasterly along said road to the Mule Creek Road (Albany County Road 64); southerly along said road to the Fetterman Road (Albany County Road 61); northerly along said road to the Garrett Road (Albany County Road 713); southeasterly along said road to the Dodge Ranch Road; southerly along said road to the Big Laramie River; southwesterly up said river to U.S. Highway 30; northwesterly along said highway to the Marshall Road (Albany County Road 610).
- Area 43. Cooper Lake. Beginning at the junction of Wyoming Highway 13 and U.S. Highway 30 north of the town of Rock River; southeasterly along U.S. Highway 30 to Interstate Highway 80; northwesterly along said highway to Rock Creek; northeasterly down said creek to Wyoming Highway 13 west of the town of McFadden; northeasterly along said highway to U.S. Highway 30.
- Area 44. South Laramie. Beginning at the city of Laramie and U.S. Highway 287; southerly along said highway to the Wyoming-Colorado state line; west along said line to Wyoming Highway 230; northeasterly along said highway to U.S. Highway 287.
- Area 45. West Laramie. Beginning at the city of Laramie and Wyoming Highway 230; southwesterly along said highway to the divide between the Laramie River and the North Platte River; northerly along said divide to the divide between the Medicine Bow River and the Laramie River at Medicine Bow Peak; northeasterly along said divide to Deep Creek; northeasterly down said creek to Rock Creek; northeasterly down said creek to Interstate Highway 80 at Arlington; southeasterly along said highway to Wyoming Highway 230.
- Area 46. Kyle. Beginning where U.S. Highway 30 intersects Wyoming Highway 72; easterly along U.S. Highway 30 to Wyoming Highway 13; southwesterly along said highway to Rock Creek west of the town of McFadden; southwesterly up said creek to Interstate Highway 80; northwesterly along said highway to Wyoming Highway 72; northerly along said highway to U.S. Highway 30.
- Area 47. Shirley Basin. Beginning at U.S. Highway 30 in the town of Medicine Bow; westerly along said highway to Wyoming Highway 72; northerly along said highway to the Hanna-Leo Road (Carbon County Road 291); northerly along said road to Troublesome Creek; northerly up said creek to the Troublesome Spring Road on Shirley Mountain; northerly along said road to the B.L.M. Fire Camp Road (B.L.M. Road 3115); northwesterly along said road to the Leo-Shirley Basin Road (Carbon County Road 102) at Pryor Flat; northeasterly along said road to the Dry Creek Road (Carbon County Road 103); northerly along said road to the Chalk Mountain Road (B.L.M. Road 3129); easterly along said road to Wyoming Highway 77; northerly along said highway to the Shirley Ridge Road (Carbon County Road 2), northeasterly along said road to the Lone Tree Road (B.L.M. Road 3141); northerly along said road to the Spring Creek Road; easterly along said road to the Bates Creek Road (Natrona County Road 402); northeasterly along said road to the Squaw Springs Trail Road; northerly along said road to U.S.F.S. Road 660; southeasterly along said road to the Little Medicine Road (Albany County Road 62); northeasterly along said road to the south boundary of the Laramie Peak Division of the Medicine Bow Forest; southerly and easterly along said boundary to Sheep Creek; southerly along said creek to its second crossing with the Marshall Road (Albany County Road 610); southerly along said road to U.S. Highway 30; westerly along said highway to the town of Medicine Bow.
- Area 48. Leo-Hanna. Beginning at the junction of Wyoming Highway 72 and Interstate Highway 80; westerly along Interstate Highway 80 to the North Platte River; northerly down said river to Canyon Creek; easterly up said creek to the south fork of Canyon Creek; southerly and easterly up said fork to the Dry Creek Road (Carbon County Road 103); southerly along said road to the Leo-Shirley Basin

- Road (Carbon County Road 102); southwesterly along said road to Pryor Flat and the B.L.M. Fire Camp Road (B.L.M. Road 3115); southeasterly along said road to the Troublesome Spring Road; southerly along said road to Troublesome Creek; southerly along said creek to the Hanna-Leo Road (Carbon County Road 291); southerly along said road to the town of Hanna and Wyoming Highway 72; southerly along said highway to Interstate Highway 80.
- Area 50. Elk Mountain. Beginning where Interstate Highway 80 crosses the North Platte River; easterly along said highway to Rock Creek at Arlington; southerly up said creek to Deep Creek; southwesterly up said creek to the divide between the Laramie River and the North Platte River; southerly along said divide to Wyoming Highway 230; southwesterly along said highway to the Wyoming-Colorado state line; west along said line to the North Platte River; northerly down said river to Interstate Highway 80.
- Area 51. Big Creek. Beginning where the North Platte River crosses the Wyoming-Colorado state line; west along said line to the Encampment River; northeasterly down said river to the North Platte River; southerly up said river to the Wyoming-Colorado state line.
- Area 52. Spring Creek. Beginning where the Continental Divide crosses the Wyoming-Colorado state line; northerly along said divide to the Sage Creek Road (Carbon County Road 401); northerly along said road to Sage Creek; northeasterly down said creek to the North Platte River; southerly up said river to the Encampment River; southwesterly up said river to the Wyoming-Colorado state line; westerly along said line to the Continental Divide.
- Area 53. Baggs. Beginning at the junction of Wyoming Highway 789 and the Wyoming-Colorado state line; northerly along said highway to Muddy Creek north of Dad; easterly up said creek to the Muddy Creek Road (B.L.M. Road 3306); easterly along said road to the Miller Hill Road (B.L.M. Road 3328); southeasterly along said road to the McCarty Canyon Road (Carbon County Road 503); northeasterly along said road to the Sage Creek Road (Carbon County Road 401); southerly along said road to the Continental Divide at Middlewood Hill; southerly along said divide to the Wyoming-Colorado state line; westerly along said line to Wyoming Highway 789.
- Area 55. Red Rim. Beginning where Wyoming Highway 71 crosses Interstate Highway 80 at the city of Rawlins; southerly along said highway to the divide along Five Mile Ridge; southwesterly along the divide on Five Mile Ridge and Atlantic Rim to the crossing of the Sulphur Springs Ranch Road over Muddy Creek; westerly down said creek to Wyoming Highway 789; northerly along said highway to Interstate Highway 80; easterly along said Interstate to Wyoming Highway 71.
- Area 56. Iron Springs. Beginning where Wyoming Highway 71 crosses Interstate Highway 80 at the city of Rawlins; easterly along said Interstate to the North Platte River; southerly up said river to Sage Creek; southwesterly up said creek to the Sage Creek Road (Carbon County Road 401); northerly along said road to Wyoming Highway 71; northerly along said highway to Interstate Highway 80.
- Area 57. South Wamsutter. Beginning at the junction of Wyoming Highway 789 and the Wyoming-Colorado state line; westerly along said line to the Cow Creek-Powder Wash Road north of Powder Wash, Colorado; northwesterly along said road to the Bitter Creek Road (Sweetwater County Road 19); northwesterly along said road to Interstate Highway 80; easterly along said highway to Creston Junction and Wyoming Highway 789; southerly along said highway to the Wyoming-Colorado state line.
- Area 58. Black Butte-Kenny Rim. Beginning at the junction of Wyoming Highway 430 and the Wyoming-Colorado state line; northwesterly along said highway to Interstate Highway 80 in the town of Rock Springs; easterly along said highway to the Bitter Creek Road (Sweetwater County Road 19); southeasterly along said road to the Carson Springs Junction and the Cow Creek-Powder Wash Road; southeasterly along said road to the Wyoming-Colorado state line; westerly along said line to Wyoming Highway 430.

Area 59. Aspen Mountain. Beginning where Interstate Highway 80 crosses the Green River; easterly along said highway to the town of Rock Springs and Wyoming Highway 430; southeasterly along said highway to the Mud Springs Road (Sweetwater County Road 32); westerly along said road to the Aspen Mountain Road (Sweetwater County Road 27); southerly along said road to the Clay Basin Pipeline Road (Sweetwater County Road 71); southwesterly along said road to the Ramsey Ranch Road (Sweetwater County Road 34); westerly along said road to U.S. Highway 191; westerly along said highway to the Ramsey Ranch Road (Sweetwater County Road 34); northerly along said road to the Sage Creek Road (Sweetwater County Road 36); westerly along said road to Sage Creek; westerly down said creek to Flaming Gorge Reservoir; northerly along the east shore of said reservoir to the Green River; northeasterly then northwesterly up said river to Interstate Highway 80.

Area 60. Table Rock. Beginning at the junction of Wamsutter-Crooks Gap Road (Sweetwater County Road 23) and Interstate Highway 80 at the town of Wamsutter; westerly along said highway to Wyoming Highway 377 at Point of Rocks; northerly along said highway to the Nine Mile Road (Sweetwater County Road 15); northerly along said road to the Bar X Road (Sweetwater County Road 21) at the Bar X Ranch; northwesterly along said road to the Oregon Buttes Road (Sweetwater County Road 74); northerly along said road to the Continental Divide Road; northeasterly along said road to the Sand Creek Road; southeasterly along said road to the Red Creek Road (B.L.M. Road 3219); southeasterly along said road to the Cyclone Rim Road (B.L.M. Road 3216); easterly along said road to the Bison Basin Road (B.L.M. Road 3221); southerly along said road to the Hadsell Road (B.L.M. Road 3217); easterly along said road to the Wamsutter-Crooks Gap Road (Sweetwater County Road 23); southerly along said road to Interstate Highway 80.

Area 61. Chain Lakes. Beginning at the junction of U.S. Highway 287 and Interstate Highway 80 at the city of Rawlins; westerly along said Interstate to the Wamsutter-Crooks Gap Road (Sweetwater County Road 23); northerly along said road to Crooks Gap and the divide along Green Mountain; southeasterly along said divide to Whiskey Peak and the head of Coal Creek; northeasterly down said creek to U.S. Highway 287; southerly along said highway to Interstate Highway 80.

Area 62. South Ferris. Beginning at the junction of U.S. Highway 287 and Interstate Highway 80 at the city of Rawlins; northerly along said highway to Muddy Gap Junction and the divide along the Ferris Mountains; southeasterly along said divide to Ferris Peak and the northeast branch of the Continental Divide; southeasterly along said branch to Bradley Peak and the divide along the Seminoe Mountains; easterly along said divide to Seminoe Dam and the North Platte River; southerly up said river to Interstate Highway 80; westerly along said Interstate to U.S. Highway 287.

Area 63. North Ferris. Beginning at Muddy Gap Junction; northeasterly along Wyoming Highway 220 to the Kortes Road (Natrona County Road 407); southerly along said road to the North Platte River; southerly up said river to Seminoe Dam and the divide along the Seminoe Mountains; westerly along said divide to Bradley Peak and the northeast branch of the Continental Divide; northwesterly along said divide to Ferris Peak and the divide along the Ferris Mountains; northwesterly along said divide to Muddy Gap Junction.

Area 64. Bison Basin. Beginning at the confluence of the Sweetwater River and Alkali Creek southwest of Sweetwater Station; southeasterly along the divide between Alkali Creek and the Sweetwater River to the northeast branch of the Continental Divide; northeasterly along said divide to the Crooks Mountain Road (B.L.M. Road 2409); southeasterly along said road to the Wamsutter-Crooks Gap Road (Fremont County Road 318 and Sweetwater County Road 23); southerly along said road to the Osborne Road (B.L.M. Road 3212); westerly along said road to the Hadsell Road (B.L.M. Road 3217); westerly along said road to the Bison Basin Road (B.L.M. Road 3221); northerly along said road to the Cyclone Rim Road (B.L.M. Road 3216); westerly along said road to the Red Creek Road (B.L.M. Road 3219); northwesterly along said road to the Sand Creek Road; northwesterly along said road to the Harris Slough Road; northerly along said road to the Three Forks-Atlantic City Road (B.L.M. Road 2317); northwesterly

along said road to the Sweetwater River at Phelps-Dodge Bridge; northeasterly down said river to Alkali Creek.

- Area 65. South Pass. Beginning where U.S. Highway 287 crosses the south boundary of the Wind River Reservation; southeasterly along said highway to the Sweetwater River; westerly up said river to Rock Creek; northwesterly up said creek to Granite Peak and the divide between the Sweetwater River and Popo Agie River drainages; northwesterly along said divide to the Continental Divide; northwesterly along said divide to the southern boundary of the Wind River Reservation; easterly along said boundary to U.S. Highway 287.
- Area 66. Lander. Beginning where U.S. Highway 287 crosses the south boundary of the Wind River Reservation at the North Popo Agie River; easterly along said boundary to Wyoming Highway 135; southerly along said highway to U.S. Highway 287; northwesterly along said highway to the south boundary of the Wind River Reservation.
- Area 67. Sand Draw. Beginning where U.S. Highway 20-26 crosses the east boundary of the Wind River Reservation; easterly along said highway to the Castle Gardens Road (Fremont County Road 507); southerly along said road to Wyoming Highway 136 (Gas Hills Road); southeasterly along said road to the Ore Road (Fremont County Road 5); southerly along said road to Beaver Rim; westerly and southerly along said rim to Wyoming Highway 135; northerly along said highway to the Wind River Reservation boundary; easterly and northerly along said boundary to U.S. Highway 20-26.
- Area 68. Split Rock. Beginning at the junction of U.S. Highway 287 and the Ore Road (Fremont County Road 5); northerly along said road to Beaver Rim; northeasterly along said rim to the divide between Deer Creek and Dry Creek; northeasterly along said divide to the Dry Creek Road (Natrona County Road 321); southeasterly along said road to Wyoming Highway 220; southwesterly along said highway to U.S. Highway 287; southerly along said highway to Coal Creek; southwesterly up said creek to Whiskey Peak and the divide along Green Mountain; northwesterly along said divide to Crooks Gap and the Crooks Gap Road (Fremont County Road 318); northerly along said road to U.S. Highway 287.
- Area 69. South Rattlesnake. Beginning where the Dry Creek Road (Natrona County Road 321) intersects Wyoming Highway 220; northwesterly along said road to the Gas Hills Road (Natrona County Road 212); northeasterly along said road to the divide along the Rattlesnake Mountain range; easterly and southerly along said divide to Wyoming Highway 220 at the top of Alcova Hill; westerly along said highway to the Dry Creek Road (Natrona County Road 321).
- Area 70. Kendrick. Beginning at the crossing of the North Platte River by U.S. Highway 20-26 in the city of Casper; southwesterly up said river to the Kortes Road (Natrona County Road 407) below Alcova Dam; northerly along said road to Wyoming Highway 220; westerly along said highway to the divide along the Rattlesnake Mountain range at the top of Alcova Hill; northerly along said divide to the Oregon Trail Road (Natrona County Road 319) at the top of Ryan Hill (Prospect Hill); northeasterly along said road to the Kendrick Canal at the Iron Creek Oil Field; northerly along said canal to U.S. Highway 20-26; easterly along said highway to the North Platte River.
- Area 71. East Poison Spider. Beginning where U.S. Highway 20-26 crosses the Kendrick Canal; southerly along said canal to the Poison Spider Road (Natrona County Road 201); westerly along said road to the Oil Camp Road (Natrona County Road 210); northwesterly along said road to U.S. Highway 20-26 at the town of Powder River; southeasterly along said highway to the Kendrick Canal.
- Area 72. West Poison Spider. Beginning at the intersection of the Gas Hills Road (Natrona County Road 212) and U.S. Highway 20-26 at the town of Waltman; easterly along said highway to the Oil Camp Road (Natrona County Road 210) at the town of Powder River; southeasterly along said road to the Poison Spider Road (Natrona County Road 201); easterly along said road to the Kendrick Canal; southerly along said canal to the Iron Creek Oil Field and the Oregon Trail Road(Natrona County Road 319);

southwesterly along said road to the divide along the Rattlesnake Mountain range at the top of Ryan Hill (Prospect Hill); northerly and westerly along said divide to the Gas Hills Road (Natrona County Road 212); northeasterly along said road to the town of Waltman and U.S. Highway 20-26.

Area 73. North Natrona. Beginning at the intersection of Interstate Highway 25 and U.S. Highway 20-26 in the city of Casper; westerly along U.S. Highway 20-26 to Natrona County Road 104 at Waltman; northerly along said road to Natrona County Road 103; northwesterly along said road to Natrona County Road 101; northeasterly along said road to Badwater Creek; northeasterly along said creek to the divide between Badwater Creek, Deep Creek, and Buffalo Creek; northeasterly along said divide to the divide between the Middle Fork and North Fork of Buffalo Creek; easterly along said divide to the North Fork of Buffalo Creek; northeasterly along said creek to Natrona County Road 109; northeasterly along said road to Washakie County Road 6215; northeasterly along said road to the 33-Mile Road (Natrona County Road 110) at Kidd Flat; southeasterly along said road to Natrona County Road 113; easterly along said road to Natrona County Road 114; northeasterly along said road to Natrona County Road 115; easterly along said road to Wyoming Highway 387; easterly along said highway to Wyoming Highway 259 in the town of Midwest; southerly along said highway to Interstate Highway 25; southerly along said highway to U.S. Highway 20-26 in the city of Casper.

Area 74. Deer Creek. Beginning where the Castle Gardens Road (Fremont County Road 507) intersects U.S. Highway 20-26; easterly along said highway to the town of Waltman and the Gas Hills Road (Natrona County Road 212); southwesterly along said road to the Dry Creek Road (Natrona County Road 321); southeasterly along said road to the divide between Deer Creek and Dry Creek; southwesterly along said divide to Beaver Rim; southwesterly along said rim to the Ore Road; northerly along said road to Wyoming Highway 136 (Gas Hills Road); westerly along said road to the Castle Gardens Road (Fremont County Road 507); northerly along said road to U.S. Highway 20-26.

Area 75. Badwater. Beginning at the town of Shoshoni and U.S. Highway 20-26; westerly along said highway to the east shoreline of Boysen Reservoir; northerly along said shoreline to Boysen Dam and the Wind River; northerly down said river to Gold Creek (excluding Indian tribal trust lands immediately north of U.S. Highway 20-26 near Boysen Reservoir and northeast of Boysen Dam); easterly up Gold Creek to the divide between Buffalo Creek and Badwater Creek on Copper Mountain; easterly along said divide to the divide between Badwater Creek and the Kirby-Nowater-Nowood Creek drainages; northeasterly then southeasterly along said divide to Cottonwood Pass and the divide between Nowood Creek and Badwater Creek; easterly along said divide to the Devil's Slide Road; easterly along said road to Sioux Pass and the Oakie Trail (Natrona County Road 101); easterly along said trail to the Big Horn Trail; easterly along said trail to the divide between Badwater Creek, Deep Creek, and the Middle Fork of Buffalo Creek; southwesterly down Badwater Creek to Natrona County Road 101; southwesterly along said road to Natrona County Road 102; southerly along said road to Natrona County Road 103; southeasterly along said road to Natrona County Road 104; southerly along said road to the town of Waltman and U.S. Highway 20-26; westerly along said highway to the town of Shoshoni.

Area 76. Copper Mountain. Beginning where Gold Creek intersects the east boundary of the Wind River Reservation; northerly and westerly along said boundary to the Big Horn River; northerly down said river to Walters Draw; easterly up said draw to the divide between Nowater Creek and Kirby Creek; easterly along said divide to the Murphy Dome-Mud Creek Road (B.L.M. Road 1409); northeasterly along said road to the Nowater Stock Drive Road (B.L.M. Road 1404); easterly along said road to the divide between the Nowood River and Nowater Creek; southerly along said divide to Hawks Butte and the divide between the Nowood River/Nowater Creek/Kirby Creek and Badwater Creek; westerly along said divide to the divide between Badwater Creek and Buffalo Creek on Copper Mountain; westerly along said divide to the head of Gold Creek; westerly down said creek to the east boundary of the Wind River Reservation.

Area 77. Fifteen Mile Creek. Beginning at the town of Meeteetse; easterly down the Greybull River to the Big Horn River; southerly up said river to Wyoming Highway 432; westerly along said

highway to its junction with Wyoming Highway 431 and U.S. Highway 20; westerly along Wyoming Highway 431 to U.S. Highway 120; northwesterly along U.S. Highway 120 to the town of Meeteetse.

Area 78. McCullough Peaks. Beginning at the junction of U.S. Highway 120 and U.S. Highway 14-16-20 in the town of Cody; northerly along U.S. Highway 120 to the Shoshone River; easterly down said river to the Bighorn River; southerly up said river to the Greybull River; westerly up said river to Bighorn County Road 8; northerly up said road to Wyoming Highway 30; northerly up said highway to U.S. Highway 14-16-20; westerly along said highway to U.S. Highway 120.

Area 79. Big Horn. Beginning on the Big Horn River where it crosses the Wyoming-Montana state line; easterly along said line to the Bighorn National Forest boundary; southerly and easterly along said boundary to U.S. Highway 16; westerly along said highway to the Nowood River near the town of Ten Sleep; northwesterly down said river to the Big Horn River at the town of Manderson; northerly down said river to the Wyoming-Montana state line.

Area 80. Badger Basin. Beginning where the Big Horn River crosses the Wyoming-Montana state line; southerly up said river to the Shoshone River; westerly up said river to the North Fork of the Shoshone River; westerly up said river to the Shoshone National Forest boundary; easterly then northerly along said boundary to Wyoming Highway 296 (Sunlight Road); northerly along said highway to U.S. Highway 212; easterly along said highway to the Wyoming-Montana state line; east along said line to the Big Horn River.

Area 81. South Fork. Beginning where the South Fork of Dry Creek crosses Wyoming Highway 120 at the Halfway House historical marker; southwesterly up said creek to the divide between Meeteetse Creek and Sage Creek; westerly along said divide to the divide between the Greybull River and the South Fork of the Shoshone River; westerly then southwesterly along said divide to the divide between Boulder Creek and Needle Creek; westerly along said divide to the divide between Boulder Creek and the South Fork of the Shoshone River; northerly along said divide to the head of Aspen Creek; northwesterly down said creek to the South Fork of the Shoshone River; northeasterly down said river to the Shoshone National Forest boundary; northerly along said boundary to the North Fork of the Shoshone River; easterly down said river to the Shoshone River; easterly along said river to Wyoming Highway 120; southerly along said highway to U.S. Highway 14-16-20; easterly along said highway to Dry Creek; southwesterly up said creek to the South Fork of Dry Creek; southwesterly up said creek to Wyoming Highway 120 and the Halfway House historical marker.

Area 82. North Greybull River. Beginning where the South Fork of Dry Creek crosses Wyoming Highway 120 at the Halfway House historical marker; northeasterly down said creek to Dry Creek; northeasterly down said creek to U.S. Highway 14-16-20; easterly along said highway to the Wyoming Highway 30 (Burlington Road); southerly along said road to Big Horn County Road 8; southerly along said road to the Greybull River; westerly then southerly along said river to the divide between the Greybull River and the Wind River; northwesterly along said divide to the divide between the Greybull River and the South Fork of the Shoshone River; northerly then easterly along said divide to the divide between Meeteetse Creek and Sage Creek; easterly along said divide to the South Fork of Dry Creek; northeasterly down said creek to Wyoming Highway 120 at the Halfway House historical marker.

Area 83. Owl Creek. Beginning at the junction of Wyoming Highway 120 and Wyoming Highway 431, easterly along Wyoming Highway 431 to the junction with Wyoming Highway 432; easterly along said highway to the Big Horn River; southerly up said river to the Wind River Reservation boundary, westerly, then northerly, then westerly along said boundary to the divide between Owl Creek and the South Fork of the Wood River; northeasterly along said divide to the divide between Cottonwood Creek and Gooseberry Creek; northeasterly along said divide to the divide between Gooseberry Creek and Grass Creek; easterly along said divide to Wyoming Highway 120, southeasterly along said highway to the junction of Wyoming Highway 120 and Wyoming Highway 431; in addition, all non-Indian fee title lands You are Hot Springs County within the exterior boundaries of the Wind River Reservation are included.

Area 84. Wind River. All of the drainage of the Wind River west of the western boundary of the Wind River Reservation including areas of the Spence and Moriarity Wildlife Management Area east of the East Fork of the Wind River.

Area 85. Gros Ventre. Beginning where Flat Creek crosses the National Elk Refuge boundary; northerly along said boundary to the Grand Teton National Park boundary; northerly along said boundary to U.S. Highway 26-287; easterly along said highway to the Continental Divide at Togwotee Pass; southerly along said divide to the Union Pass Road (U.S.F.S. Road 600); southwesterly along said road to the Darwin Ranch Road (U.S.F.S. Road 620); westerly along said road to the divide between the Green River and the Gros Ventre River; southwesterly along said divide to the divide between Flat Creek and the Hoback River at Hodges Peak; westerly along said divide to the divide between Flat Creek and the Hoback River; westerly along said divide to Flat Creek; northerly down said creek to the National Elk Refuge boundary.

Area 86. Hoback. All of the drainage of the Hoback River.

Area 87. Pinedale. Beginning where the East Green River Road (Sublette County Road 23-110) intersects Wyoming Highway 351; northerly along said road to U.S. Highway 191 at Cora Junction; westerly then northerly along said highway to the divide between the Hoback River and the Green River (Hoback Rim); northerly along said divide to the divide between the Hoback River and the Gros Ventre River at Hodges Peak; northeasterly along said divide to the Darwin Ranch Road (U.S.F.S. Road 620); easterly along said road to the Union Pass Road (U.S.F.S. Road 600); northeasterly along said road to the Continental Divide at Union Pass; southerly along said divide to the Middle Fork of Boulder Creek; southwesterly down said creek to Boulder Creek; westerly down said creek to the New Fork River; southwesterly down said river to Wyoming Highway 351; westerly along said highway to the East Green River Road (Sublette County Road 23-110).

Area 88. Beaver. Beginning where the East Green River Road (Sublette County Road 23-110) intersects Wyoming Highway 351; westerly along said highway to the Green River; northerly up said river to Cottonwood Creek; westerly up said creek to South Cottonwood Creek; westerly up said creek to the South Fork of South Cottonwood Creek; westerly up said creek to the divide between the Green River and the Greys River; northerly along said divide to the Hoback Rim; easterly along said rim to U.S. Highway 191; southerly along said highway to the East Green River Road (Sublette County Road 23-110) at the Cora Junction; southerly along said road to Wyoming Highway 351.

Area 89. Piney. Beginning where LaBarge Creek enters the Green River; westerly up said creek to the Greys River Road; northerly up said road to the divide between the Green River and the Greys River; northerly along said divide to the South Fork of South Cottonwood Creek; easterly down said creek to the South Fork of Cottonwood Creek; easterly down said creek to Cottonwood Creek; easterly down said creek to the Green River; southerly down said river to LaBarge Creek.

Area 90. Yellow Point. Beginning where the County Line Road (Sweetwater County Road 52) crosses the Green River; northerly up said river to Wyoming Highway 351; easterly along said highway to the New Fork River; northeasterly up said river to Boulder Creek; easterly up said creek to the Middle Fork of Boulder Creek; northeasterly up said creek to the Continental Divide; southerly along said divide to the Big Sandy River; southerly down said river to the Big Sandy Reservoir Road (Sweetwater County Road 28); westerly along said road to U.S. Highway 191; southerly along said highway to the Eighteen Mile Road (Sweetwater County Road 49); westerly then southerly along said road to the County Line Road (Sweetwater County Road 52); southerly along said road to the Green River.

Area 91. Dry Sandy. Beginning at the town of Farson and U.S. Highway 191; northerly along said highway to the Big Sandy Reservoir Road (Sweetwater County Road 28); easterly along said road to the Big Sandy River at the Big Sandy Reservoir Dam; northerly up said river to the Continental Divide;

southeasterly along said divide to Mt. Nystrom; easterly from Mt. Nystrom to Sweetwater Gap and the headwaters of the Sweetwater River; southerly down said river to Wyoming Highway 28; southwesterly along said highway to the town of Farson.

- Area 92. Steamboat. Beginning at the junction of Interstate Highway 80 and U.S. Highway 191 in the city of Rock Springs; northerly along U.S. Highway 191 to U.S. Highway 28; northeasterly along U.S. Highway 28 to the Oregon Buttes Road (Sweetwater County Road 74); southerly along said road to the Bar X Road (Sweetwater County Road 21); easterly along said road to the Nine Mile Road (Sweetwater County Road 15) at the Bar X Ranch; southerly along said road to Wyoming Highway 377; southerly along said highway to Point of Rocks and Interstate Highway 80; westerly along said highway to U.S. Highway 191.
- Area 93. West Green River. Beginning where the Green River crosses Interstate Highway 80; westerly along said highway to U.S. Highway 30; northwesterly along said highway to the town of Kemmerer and Ham's Fork Creek; northerly up said creek to Commissary Ridge; northerly along said ridge to the head of LaBarge Creek; southeasterly down said creek to the Green River; southeasterly down said river to Interstate Highway 80.
- Area 94. Carter Lease. Beginning at the junction of Interstate Highway 80 and U.S. Highway 189; northerly along U.S. Highway 189 to U.S. Highway 30; easterly then southerly along said highway to Interstate Highway 80; westerly along said highway to U.S. Highway 189.
- Area 95. Cedar Mountain. Beginning where the Flaming Gorge Reservoir crosses the Wyoming-Utah state line; west along said line to the Hoop Lake-Hole-in-the-Rock Road (Uinta County Road 295); northerly along said road to Wyoming Highway 414 at the town of Lone Tree; northerly along said highway to Interstate Highway 80; easterly along said highway to the Green River; southerly down said river to Flaming Gorge Reservoir; southerly along the east shore of Flaming Gorge Reservoir to the Wyoming-Utah state line.
- Area 96. West Farson. Beginning where the Green River crosses Interstate Highway 80; northerly up said river to the CCC Bridge and the County Line Road (Sweetwater County Road 52); northerly along said road to the Eighteen Mile Road (Sweetwater County Road 49); northerly then easterly along said road to U.S. Highway 191; southerly along said highway to Interstate Highway 80; westerly along said highway to the Green River.
- Area 97. Boysen. All lands within the Bureau of Reclamation's Riverton and Boysen Unit boundaries and those lands within Boysen State Park south of Cottonwood Creek and west of Boysen Reservoir and those lands within Boysen State Park south of U.S. Highway 20-26.
- Area 98. Sage. Beginning at the town of Kemmerer and U.S. Highway 30; westerly along said highway to Wyoming Highway 89 at Sage Junction; southwesterly along said highway to the Wyoming-Utah state line; northerly along said line to the Wyoming-Idaho state line; northerly along said line to the divide between the Salt River and Bear River; easterly along said divide to the divide between the Salt River and Smith's Fork; northeasterly along said divide to the divide between the Smith's Fork and Greys River; southeasterly along said divide to Commissary Ridge; southerly along said ridge to the head of the Ham's Fork Creek; southerly down said creek to U.S. Highway 30.
- Area 99. Uinta. Beginning where Interstate Highway 80 crosses the Wyoming-Utah state line; easterly along said highway to Wyoming Highway 414; southerly along said highway through the town of Lone Tree to the Hoop Lake-Hole-in-the-Rock Road (Uinta County Road 295); southerly along said road to the Wyoming-Utah state line; westerly then northerly along said line to Interstate Highway 80.
- Area 100. Bear River Divide. Beginning where Interstate Highway 80 crosses the Wyoming-Utah state line; northerly along said line to Wyoming Highway 89 west of Sage Junction;

easterly along said highway to U.S. Highway 30; easterly along said highway to U.S. Highway 189; southerly along said highway to Interstate Highway 80; westerly along said highway to the Wyoming-Utah state line.

Area 102. Buffalo. Beginning where Interstate Highway 90 crosses Piney Creek; southerly along said highway to Interstate Highway 25; southerly along said highway to the Trabing Road (Johnson County Road 13); westerly along said road to Wyoming Highway 196; southerly along said highway to the Crazy Woman Canyon Road (Johnson County Road 14); westerly along said road to U.S. Highway 16; westerly along said highway to the divide along the Big Horn Mountain range at Powder River Pass; northerly along said divide to South Piney Creek; northeasterly down said creek to Piney Creek; southeasterly down said creek to Interstate Highway 90.

Area 103. Dwyer. Beginning at the confluence of the North Platte River and the Laramie River southwest of Ft. Laramie; westerly up the Laramie River to Duck Creek; westerly up said creek to Ashley Creek; northerly up said creek to the Palmer Canyon Road (Albany County Road 71); westerly along said road to its junction with the Cottonwood Park Road (Albany County Road 71); northerly along said road to the North Laramie River; westerly up said river to Bear Creek; northerly up said creek to Friend Creek; northerly up said creek to the divide between Horseshoe Creek and the North Laramie River; northerly along said divide to the divide between Horseshoe Creek and Soldier Creek; northerly along said divide to U.S.F.S. Road 633; northerly and westerly along said road to the town of Esterbrook and the Esterbrook Road (Converse County Road 5); northerly along said road to the Esterbrook Highway (Wyoming Highway 94); northerly along said highway to the North Platte River at Jackalope Warm Springs; easterly and southerly down said river to the Laramie River.

Area 106. Long Creek. Beginning at the junction of U.S. Highway 287 and the Crooks Gap Road (Fremont County Road 318); southerly along said road to the Crooks Mountain Road (B.L.M. Road 2409); northwesterly along said road to the northeast branch of the Continental Divide; southwesterly along said divide to the divide between Alkali Creek and the Sweetwater River; northwesterly along said divide to the confluence of Alkali Creek and the Sweetwater River; northeasterly down said river to U.S. Highway 287; northwesterly along said highway to Wyoming Highway 135; northerly along said highway to Beaver Rim; easterly along said rim to the Ore Road (Fremont County Road 5); southerly along said road to U.S. Highway 287.

Area 107. Upper Sweetwater. Beginning where Wyoming Highway 28 crosses the Sweetwater River; northwesterly up said river to the divide between the Sweetwater River and the Popo Agie River drainages; southeasterly along said divide to Granite Peak and the head of Rock Creek; southeasterly down said creek to the Sweetwater River; westerly up said river to the Phelps-Dodge Bridge and the Three Forks-Atlantic City Road (B.L.M. Road 2317); southerly along said road to the Harris Slough Road; southerly along said road to the Continental Divide Road; westerly along said road to the Oregon Buttes Road (Fremont County Road 445); northerly along said road to Wyoming Highway 28; northeasterly along said highway to the Sweetwater River.

Area 108. Bridger Pass. Beginning where Wyoming Highway 71 crosses Five Mile Ridge south of the city of Rawlins; southerly along said highway to the Sage Creek Road (Carbon County Road 401); southerly along said road to the McCarty Canyon Road (Carbon County Road 503); southwesterly along said road to the Miller Hill Road (B.L.M. Road 3328); northwesterly along said road to the Muddy Creek Road (B.L.M. Road 3306); westerly along said road to Muddy Creek; westerly down said creek to the Sulphur Springs Ranch Road crossing; northeasterly from said crossing along the Atlantic Rim and Five Mile Ridge to Wyoming Highway 71.

Area 109. Beckton. Beginning where Interstate Highway 90 crosses the Wyoming-Montana state line; southerly along said highway to Piney Creek; northwesterly up said creek to South Piney Creek; westerly up said creek to the Bighorn National Forest boundary; northwesterly along said boundary to the Wyoming-Montana state line; easterly along said line to Interstate Highway 90.

- Area 110. South Greybull River. All of the drainage of the Greybull River south of the Greybull River and west of Wyoming Highway 120; all of the drainage of Gooseberry Creek west of Wyoming Highway 120.
- Area 111. Chalk Bluffs. Beginning at the junction of Interstate Highway 80 and the Wyorning-Nebraska state line; southerly along said line to where the Wyoming-Nebraska-Colorado state lines intersect; westerly along the Wyoming-Colorado state line to Interstate Highway 25; northerly along said highway to Interstate Highway 80; easterly along said highway to the Wyoming-Nebraska state line.
- Area 112. Pine Mountain. Beginning where Wyoming Highway 430 crosses the Wyoming-Colorado state line; west along said line to Flaming Gorge Reservoir; northerly along the east shore of said reservoir to Sage Creek; easterly up said creek to Sage Creek Road (Sweetwater County Road 36); easterly along said road to Ramsey Ranch Road (Sweetwater County Road 34); southerly along said road to U.S. Highway 191; easterly along said highway to Ramsey Ranch Road (Sweetwater County Road 34); easterly along said road to Clay Basin Pipeline Road (Sweetwater County Road 71); northeasterly along said road to Aspen Mountain Road (Sweetwater County Road 27); northerly along said road to Mud Springs Road (Sweetwater County Road 32); northeasterly along said road to Wyoming Highway 430; southerly along said highway to the Wyoming-Colorado state line.
- Area 113. Salt Creek. Beginning at the junction of Wyoming Highway 192 and Wyoming Highway 387; southwesterly along Wyoming Highway 387 to Interstate Highway 25; northwesterly along said highway to Wyoming Highway 192; easterly and southerly along said highway to Wyoming Highway 387.
- Area 114. Nowater. Beginning at the confluence of Walters Draw and the Bighorn River; northerly down said river to the Nowood River; southeasterly up said river to U.S. Highway 16; westerly along said highway to the Blue Bank Road (B.L.M. Road 1411); southerly along said road to the Nowater Stock Drive Road (B.L.M. Road 1404); westerly along said road to the Murphy Dome-Mud Creek Road (B.L.M. Road 1409); southwesterly along said road to the divide between Nowater Creek and Kirby Creek; westerly along said divide to the head of Walters Draw; westerly down said draw to the Bighorn River.
- Area 115. Upper Nowood. Beginning at the junction of the Blue Bank Road and U.S. Highway 16; easterly along said highway to the Canyon Creek Road (U.S.F.S. Road 25); southerly along said road to the Gold Mine Road (U.S.F.S. Road 452); southerly along said road to the Hazelton Road (Johnson County Road 3); southerly along said road to Washakie County Road 6215 at Kidd Flat; southwesterly along said road to the Big Horn Mountain Road (Natrona County Road 109); southwesterly along said road to the North Fork of Buffalo Creek; southwesterly along said creek to the divide between the Middle Fork and North Fork of Buffalo Creek; westerly along said divide to the divide between Badwater Creek, Deep Creek, and Buffalo Creek; southwesterly along said divide to the Big Horn Trail; westerly along said trail to the Oakie Road (Natrona County Road 101); westerly along said road to Sioux Pass and the divide between the Nowood River and Badwater Creek; westerly then northerly along said divide to Hawks Butte and the divide between the Nowood River and Nowater Creek; northerly along said divide to the Nowater Stock Drive Road (B.L.M. Road 1404); northeasterly along said road to the Blue Bank Road (B.L.M. Road 1411); northerly along said road to U.S. Highway 16.

Area 117. Crowheart Butte. All non-Indian owned fee title lands within the exterior boundaries of the Wind River Reservation; excluding Antelope Hunt Area 97, those areas of the Spence and Moriarity Wildlife Management Area that lie east of the East Fork of the Wind River, and those lands within Hot Springs County.

WYOMING GAME AND FISH COMMISSION

By:

Richard Klouda, President

Dated: April 22, 2014

# **DRAFT 4-3-14.6**

#### WYOMING GAME AND FISH COMMISSION

#### **CHAPTER 5**

## ANTELOPE HUNTING SEASONS

**Section 1. Authority.** This regulation is promulgated by authority of W.S.  $\S 23-1-302$ ,  $\S 23-1-703$  and  $\S 23-2-104$ .

Section 2. Hunting Seasons Established. There shall be open seasons during 2013 for the hunting of antelope as set forth in this Chapter and in accordance with Chapter 2, General Hunting Regulation.

# Section 32. Regular Hunting Seasons.

Hunt areas, season dates and limitations.

Hunt		Dates of	Seasons	Limited		
Area	Type	Opens	Closes	Quota	License	Limitations
1	1	Oct. 1	Nov. 20	200	<u>Limited</u>	Limited quota licenses; any Any
					<u>quota</u>	antelope
1	6	Oct. 1	Nov. 20	100	<u>Limited</u>	Limited quota licenses; doe Doe or
					<u>quota</u>	fawn
2	1	Oct. 1	Nov. 20	100	<u>Limited</u>	Limited quota licenses; any Any
					<u>quota</u>	antelope
<u>2</u>	6	Oct. 1	Nov. 20	<del>25</del> <u>50</u>	<u>Limited</u>	Limited quota licenses; doe Doe or
					<u>quota</u>	fawn
3	1	Oct. 1	Nov. 20	100	<u>Limited</u>	Limited quota licenses; any Any
					<u>quota</u>	antelope
<u>3</u>	6	Oct. 1	Nov. 20	25	<u>Limited</u>	Limited quota licenses; doe Doe or
					<u>quota</u>	fawn
4	1	Oct. 1	Nov. 20	100	<u>Limited</u>	Limited quota licenses; any Any
					<u>quota</u>	antelope
<u>4</u>	6	Oct. 1	Nov. 20	25	<u>Limited</u>	Limited quota licenses; doe Doe or
					<u>quota</u>	fawn
5	1	Oct. 1	Nov. 20	100	<u>Limited</u>	Limited quota licenses; any Any
					<u>quota</u>	antelope
<u>5</u>	6	Oct. 1	Nov. 20	50	<u>Limited</u>	Limited quota licenses; doe Doe or
					<u>quota</u>	fawn valid on private land
6	1	Oct. 1	Oct. 15	350	<u>Limited</u>	Limited quota licenses; any Any
					<u>quota</u>	antelope also valid in Area 8
7	1	Oct. 1	Oct. 15	350 <u>300</u>	<u>Limited</u>	Limited quota licenses; any Any
					<u>quota</u>	antelope
	6	Oct. 1	Oct. 15	<del>25</del>		Limited quota licenses; doe or fawn
8	1	Oct. 1	Oct. 15	450	Limited	Limited quota licenses; any Any
					<u>quota</u>	antelope <u>also valid in Area 6</u>
9	1	Oct. 1	Oct. 31	<del>700</del> <u>600</u>	Limited	Limited quota licenses; any Any

					<u>quota</u>	antelope also valid in that portion of Area 11 in Converse andor Niobrara counties
9	6	Oct. 1	Oct. 31	1,250 650	Limited quota	Limited quota licenses; doe Doe or fawn also valid in that portion of Area 11 in Converse or Niobrara counties
10	1	Oct. 1	Oct. 14	350 <u>200</u>	Limited quota	Limited quota licenses; any Any antelope
<u>10</u>	6	Oct. 1	Nov. 30Oct. 31	<del>500</del> <u>300</u>	Limited quota	Limited quota licenses; doe-Doe or fawn
11	1	Oct. 1	Oct. 15	350	Limited quota	Limited quota licenses; any Any antelope
11	1	Oct. 16	Oct. 31			Unused Area 11 Type 1 licenses valid for doe or fawn
11	6	Oct. 1	Oct. 31	200	Limited quota	Limited quota licenses; doe <u>Doe</u> or fawn

Hunt		Dates of	Seasons	Limited		
Area	Type	Opens	Closes	Quota	License	Limitations
15	1	Oct. 1	Oct. 14	<del>800</del> <u>500</u>	<u>Limited</u>	Limited quota licenses; any Any
					<u>quota</u>	antelope
<u>15</u>	6	Oct. 1	Oct. 31	<del>800</del> 400	<u>Limited</u>	Limited quota licenses; doe <u>Doe</u> or fawn
16	1	Oct. 1	Oct. 14	500	quota Limited	
16	1	Oct. 1	Oct. 14	500	<u>quota</u>	Limited quota licenses; any Any antelope
<u>16</u>	6	Oct. 1	Oct. 31	4 <del>00</del> 300	Limited quota	Limited quota licenses; doe <u>Doe</u> or fawn
17	1	Oct. 1	Oct. 31	1,100	Limited quota	Limited quota licenses; any Any antelope
<u>17</u>	6	Oct. 1	Oct. 31	400	Limited quota	Limited quota licenses; doe <u>Doe</u> or fawn
18	1	Oct. 1	Oct. 20	150 <u>100</u>	Limited quota	Limited quota licenses; any Any antelope
18, 19	6	Oct. 1	Oct. 20	150		Limited quota licenses; doe or fawn- valid on private land
19	1	Oct. 1	Oct. 20	250	Limited quota	Limited quota licenses; any Any antelope
<u>19</u>	<u>6</u>	Oct. 1	Oct. 20	<u>100</u>	<u>Limited</u> <u>quota</u>	Doe or fawn valid on private land
20	1	Oct. 15	Nov. 15	800	Limited quota	Limited quota licenses; any Any antelope
<u>20</u>	6	Oct. 15	Nov. 15	800	Limited quota	Limited quota licenses; doe <u>Doe</u> or fawn
21	1	Oct. 15	Oct. 31	750 <u>650</u>	Limited quota	Limited quota licenses; any Any antelope
<u>21</u>	6	Oct. 15	Oct. 31	600 <u>500</u>	<u>Limited</u> quota	Limited quota licenses; doe <u>Doe</u> or fawn
<u>21</u>	<u>6</u>	Nov. 1	Nov. 15			Unused Area 21 Type 6 licenses valid on private land
22	1	Oct. 1	Oct. 31	1000	Limited quota	Limited quota licenses; any Any antelope
22	6	Sep. 1	Sep. 30	900800	Limited quota	Limited quota licenses; doe Doe or fawn valid on private land north of Crazy Woman Creek
22	<u>6</u>	Oct. 1	Oct. 31			Unused Area 22 Type 6 licenses valid in the entire <u>area</u>
23	1	Oct. 1	Oct. 31	1750	Limited quota	Limited quota licenses; any Any antelope
<u>23</u>	6	Oct. 1	Oct. 31	1300	Limited quota	Limited quota licenses; doe <u>Doe</u> or fawn
24	1	Oct. 1	Oct. 31	700	Limited quota	Limited quota licenses; any Any antelope
<u>24</u>	6	Oct. 1	Oct. 31	400	Limited quota	Limited quota licenses; doe Doe or fawn

25	1	Oct. 1	Oct. 14	900600	Limited	Limited quota licenses; any Any
				) 00 <u>000</u>	quota	antelope
<u>25</u>	6	Oct. 1	Oct. 14	<del>500</del> 200	Limited	Limited quota licenses; doe Doe or
					<u>quota</u>	fawn
26	1	Sep. 24	Oct. 14	1,200	Limited	Limited quota licenses; any Any
				<u>900</u>	<u>quota</u>	antelope
<u>26</u>	6	Sep. 24	Oct. 14	<del>800</del> 400	Limited	Limited quota licenses; doe Doe or
					<u>quota</u>	fawn
27	1	Oct. 1	Oct. 15	400 <u>300</u>	Limited	Limited quota licenses; any Any
					<u>quota</u>	antelope
	6	Oct. 1	Oct. 15	<del>150</del>		Limited quota licenses; doe or fawn
<u>27</u>	7	Oct. 1	Oct. 15	<u>75</u>	Limited	Doe or fawn valid on private land
					<u>quota</u>	
<u>29</u>	1	Oct. 1	Oct. 15	150 <u>100</u>	<u>Limited</u>	Limited quota licenses; any Any
					<u>quota</u>	antelope
<u>29</u>	2	Oct. 1	Oct. 15	550 <u>500</u>	<u>Limited</u>	Limited quota licenses; any Any
					<u>quota</u>	antelope valid on private land
<u>29</u>	6	Oct. 1	Oct. 15	<del>200</del> 100	<u>Limited</u>	Limited quota licenses; doe Doe or
					<u>quota</u>	fawn valid on private land
<u>29</u>	7	Oct. 1	Nov. 15	<del>200</del> 100	<u>Limited</u>	Limited quota licenses; doe Doe or
					<u>quota</u>	fawn valid south and west of
						Interstate Highway 25
30	1	Oct. 5	Oct. 31	500 <u>400</u>	<u>Limited</u>	Limited quota licenses; any Any
					<u>quota</u>	antelope
<u>30</u>	6	Oct. 5	Oct. 31	<del>200</del> <u>50</u>	<u>Limited</u>	Limited quota licenses; doe <u>Doe</u> or
					<u>quota</u>	fawn

Hunt		Dates of	Seasons	Limited		
Area	Type	Opens	Closes	Quota	<u>License</u>	Limitations
31	1	Sep. 25	Oct. 31	350 <u>150</u>	Limited quota	Limited quota licenses; any Any antelope
<u>31</u>	6	Sep. 25	Oct. 31	<del>200</del> <u>50</u>	Limited quota	Limited quota licenses; doe <u>Doe</u> or fawn
32	1	Sep. 25	Oct. 31	400 <u>300</u>	Limited quota	Limited quota licenses; any Any antelope
<u>32</u>	6	Sep. 25	Oct. 31	400 <u>100</u>	Limited quota	Limited quota licenses; doe <u>Doe</u> or fawn
34	1	Sep. 20	Oct. 14	<del>250</del> <u>800</u>	Limited quota	Limited quota licenses; any Any antelope also valid in Area 35 and Area 36
<u>34</u>	6	Sep. 20	Dec. 31	<del>275</del> <u>500</u>	Limited quota	Limited quota licenses; doe <u>Doe</u> or fawn also valid in Area 35 and Area 36
	7	Nov. 1	Dec. 31	<del>150</del>		Limited quota licenses; doe or fawnalso valid in Area 35 and Area 36
35	1	Sep. 20	Oct. 14	<del>375</del>		Limited quota licenses; any antelope also valid in Area 34 and Area 36
	6	Sep. 20	Dec. 31	300		Limited quota licenses; doe or fawn- also valid in Area 34 and Area 36
<del>36</del>	1	Sep. 20	Oct. 14	<del>175</del>		Limited quota licenses; any antelope also valid in Area 34 and Area 35
	6	Sep. 20	Dec. 31	125		Limited quota licenses; doe or fawnalso valid in Area 34 and Area 35
37	1	Sep. 2120	Oct. 14	<del>275</del> <u>225</u>	Limited quota	Limited quota licenses; any Any antelope
<u>37</u>	6	Sep. 2120	Oct. 14	75	Limited quota	Limited quota licenses; doe <u>Doe</u> or fawn valid in that portion of Area 37 east of the Harriman Road (Wyoming Highway 218, Laramie County Road 102)
	7	<del>Sep. 21</del>	Oct. 14	25		Limited quota licenses; doe or fawn- valid in that portion of Area 37 west- of the Harriman Road (Wyoming- Highway 218, Laramie County- Road 102)
38	1	Oct. 5	Oct. 31	450 1100	Limited quota	Limited quota licenses; any Any antelope
<u>38</u>	6	Oct. 5	Oct. 31	450 <u>875</u>	Limited quota	Limited quota licenses, doe Doe fawn
38		Nov. 1	Dec. 31			Unused Area 38 Type 1 and Type 6 licenses valid for doe or fawn in that portion of Area 38 north of the Horse Creek Iron Mountain Road (Laramie County Road 106 2, Platte County Road 10, Wyoming

					Highway 211)
	7	Nov. 1	Dec. 31	50	Limited quota licenses; doe or fawn- valid in that portion of Area 38- north of the Horse Creek Iron- Mountain Road (Laramie County- Road 106 2, Platte County Road 10, Wyoming Highway 211)
<del>39</del>	1	Oct. 5	Oct. 31	300	Limited quota licenses; any antelope
	6-	Oct. 5	Oct. 31	<del>150</del>	Limited quota licenses; doe or fawn
40	1	Oct. 5	Oct. 31	<del>150</del>	Limited quota licenses; any antelope
	6	Oct. 5	Oct. 31	100	Limited quota licenses; doe or fawn

Hunt		Dates of	Seasons	Limited		
Area	Type	Opens	Closes	Quota	<u>License</u>	Limitations
41	1	Sep. 25	Oct. 31	50	Limited quota	Limited quota licenses; any Any antelope
41	6	Sep. 25	Oct. 31	50	Limited quota	Limited quota licenses; doe <u>Doe</u> or fawn
42	1	Sep. 25	Oct. 31	550 <u>400</u>	Limited quota	Limited quota licenses; any Any antelope
<u>42</u>	6	Sep. 25	Oct. 31	<del>200</del> <u>50</u>	Limited quota	Limited quota licenses; doe <u>Doe</u> or fawn
43	1	Sep. 15	Oct. 14	450 <u>400</u>	Limited quota	Limited quota licenses; any Any antelope
<u>43</u>	6	Sep. 15	Oct. 14	450	Limited quota	Limited quota licenses; doe <u>Doe</u> or fawn
44	1	Sep. 14 <u>13</u>	Sep. 30Oct. 5	<del>200</del> 150	Limited quota	Limited quota licenses; any Any antelope
44	6	Sep. 14 <u>13</u>	Sep. 30Oct. 5	250 <u>150</u>	Limited quota	Limited quota licenses; doe <u>Doe</u> or fawn
45	1	Sep. 14 <u>13</u>	Sep. 30	400 <u>350</u>	Limited quota	Limited quota licenses; any Any antelope
<u>45</u>	6	Sep. 14 <u>13</u>	Sep. 30	<del>500</del> <u>350</u>	Limited quota	Limited quota licenses; doe <u>Doe</u> or fawn
<u>45</u>		Oct. 1	Oct. 14			Unused Area 45 Type 1 and Type 6 licenses valid in that portion of Area 45-south of Wyoming Highway 130
46	1	Sep. 25	Oct. 31	150 <u>100</u>	Limited quota	Limited quota licenses; any Any antelope
<u>46</u>	2	Oct. 5	Oct. 31	250 <u>150</u>	Limited quota	Limited quota licenses; any Any antelope
<u>46</u>	6	Sep. 25	Oct. 31	<del>250</del> <u>75</u>	Limited quota	Limited quota licenses; doe <u>Doe</u> or fawn
<u>46</u>	7	Oct. 5	Oct. 31	<del>300</del> <u>75</u>	Limited quota	Limited quota licenses; doe <u>Doe</u> or fawn
47	1	Sep. 25	Oct. 31	700 <u>400</u>	Limited quota	Limited quota licenses; any Any antelope
<u>47</u>	2	Oct. 5	Oct. 31	<del>250</del> 150	Limited quota	Limited quota licenses; any Any antelope
<u>47</u>	6	Sep. 25	Oct. 31	550 <u>75</u>	Limited quota	Limited quota licenses; doe <u>Doe</u> or fawn
<u>47</u>	7	Oct. 5	Oct. 31	<del>250</del> <u>75</u>	Limited quota	Limited quota licenses; doe <u>Doe</u> or fawn
48	1	Sep. 25	Oct. 31	<del>200</del> 150	Limited quota	Limited quota licenses; any Any antelope
<u>48</u>	2	Oct. 5	Oct. 31	<del>200</del> 150	Limited quota	Limited quota licenses; any Any antelope
<u>48</u>	6	Sep. 25	Oct. 31	<del>300</del> <u>50</u>	Limited quota	Limited quota licenses; doe Doe or

						fawn
<u>48</u>	7	Oct. 5	Oct. 31	<del>300</del> <u>50</u>	Limited quota	Limited quota licenses; doe <u>Doe</u> or fawn
50	1	Sep. 16	Oct. 31	4 <del>00</del> 300	Limited quota	Limited quota licenses; any Any antelope
<u>50</u>	6	Sep. 16	Oct. 31	<del>500</del> 100	Limited quota	Limited quota licenses; doe Doe or fawn
<u>50</u>	0	Sep. 1	Sep. 15	50	Limited quota	Limited quota licenses; any Any antelope, muzzle-loading firearms only
51	1	Sep. 16	Nov. 14	25 <u>50</u>	Limited quota	Limited quota licenses; any Any antelope
<u>51</u>	6	Sep. 16	Nov. 14	<del>25</del> <u>50</u>	Limited quota	Limited quota licenses; doe <u>Doe</u> or fawn
52	1	Sep. 16	Oct. 31	150 <u>100</u>	Limited quota	Limited quota licenses; any Any antelope
<u>52</u>	2	Sep. 16	Nov. 14	<del>200</del> 100	Limited quota	Limited quota licenses; any Any antelope valid in that portion of Area 52-south of North Spring Creek
<u>52</u>	6	Sep. 16	Oct. 31	150 <u>75</u>	Limited quota	Limited quota licenses; doe Doe or fawn
<u>52</u>	7	Sep. 16	Nov. 14	250 <u>100</u>	Limited quota	Limited quota licenses; doe <u>Doe</u> or fawn valid in that portion of Area 52 south of North Spring Creek

Hunt		Dates of	Seasons	Limited		
Area	Type	Opens	Closes	Quota	<u>License</u>	Limitations
53	1	Sep. 20	Oct. 31	100	Limited quota	Limited quota licenses; any Any antelope
<u>53</u>	7	Sep. 1	Oct. 31	25	Limited quota	Limited quota licenses; doe <u>Doe</u> or fawn valid on or within one (1) mile of irrigated land
55	1	Sep. 20	Oct. 31	100	Limited quota	Limited quota licenses; any Any antelope
<u>55</u>	<u>6</u>	Sep. 20	Oct. 31	<u>25</u>	Limited quota	Doe or fawn
56	1	Sep. 20	Oct. 14 <u>31</u>	75 <u>50</u>	Limited quota	Limited quota licenses; any Any antelope
57	1	Sep. 20	Oct. 31	<del>200</del> 225	Limited quota	Limited quota licenses; any Any antelope
<u>57</u>	7	<u>Sep. 1</u>	Oct. 31	<u>25</u>	Limited quota	Doe or fawn valid on or within one (1) mile of private land south of Carbon County Road 700 and east of Carbon County Road 730
58	1	Sep. 20	Oct. 31	<del>50</del> 30	Limited quota	Limited quota licenses; any Any antelope
59	1	Sep. 20	Oct. 31	<del>225</del> 250	Limited quota	Limited quota licenses; any Any antelope
60	1	Sep. 2120	Oct. 14 <u>22</u>	75 <u>50</u>	Limited quota	Limited quota licenses; any Any antelope
<u>60</u>	6	Sep. 2120	Oct. 14 <u>22</u>	25	Limited quota	Limited quota licenses; doe <u>Doe</u> or fawn
61	1	Sep. 7 <u>13</u>	Sep. 30Oct. 14	150	Limited quota	Limited quota licenses; any Any antelope
<u>61</u>	6	Sep. 7 <u>13</u>	Sep. 30Oct. 14	<del>50</del> 25	Limited quota	Limited quota licenses; doe <u>Doe</u> or fawn
62	1	Sep. 1413	Oct. 31	75 <u>40</u>	Limited quota	Limited quota licenses; any Any antelope
<u>62</u>	2	Sep. 14 <u>13</u>	Oct. 31	10075	Limited quota	Limited quota licenses; any Any antelope valid in that portion of Area 62 east of the Continental Divide and north of Wise Dugout Draw
	6	Sep. 14	Oct. 31	<del>50</del>	Limited quota- licenses; doe- or fawn valid- in that portion- of Area 62 east- of the- Continental- Divide and- north of Wise- Dugout Draw	

<u>62</u>	7	Aug. 15	Oct. 31	25	Limited quota	Limited quota licenses; doe <u>Doe</u> or fawn valid on private land in the Muddy Creek drainage
63	1	Sep. 1720	Oct. 31	100	Limited quota	Limited quota licenses; any Any antelope
<u>63</u>	2	Sep. <del>17</del> <u>20</u>	Oct. 31	200	Limited quota	Limited quota licenses; any Any antelope valid in that portion of Area 63-east of the Buzzard Road (Natrona County Road 410-Carbon County Road 497)
	6	<del>Sep. 17</del>	Oct. 31	<del>25</del>		Limited quota licenses; doe or fawn
	7	Sep. 17	Oct. 31	25		Limited quota licenses; doe or fawn- valid in that portion of Area 63 east of the Buzzard Road (Natrona- County Road 410 Carbon County Road 497)
64	1	Sep. 2120	Oct. 14 <u>22</u>	<del>200</del> 100	Limited quota	Limited quota licenses; any Any antelope
<u>64</u>	6	Sep. 2120	Oct. 14 <u>22</u>	100 <u>50</u>	Limited quota	Limited quota licenses; doe Doe or fawn
65	1	Sep. 2120	Oct. 22	75	Limited quota	Limited quota licenses; any Any antelope
<u>65</u>	6	Sep. 2120	Oct. 22	<del>50</del> 25	Limited quota	Limited quota licenses; doe <u>Doe</u> or fawn valid north of the Little Popo-Agie River
<u>65</u>	7	<u>Sep. 1</u>	Oct. 31	<u>75</u>	Limited quota	Doe or fawn valid north of the Little Popo Agie River
66	1	Sep. 2120	Oct. 22	75	Limited quota	Limited quota licenses; any Any antelope
<u>66</u>	6	Sep. 2120	Oct. 22	75	Limited quota	Limited quota licenses; doe <u>Doe</u> or fawn
67	1	Sep. 2120	Oct. 22	<del>300</del> 250	Limited quota	Limited quota licenses; any Any antelope
<u>67</u>	6	Sep. 2120	Oct. 22	25	Limited quota	Limited quota licenses; doe <u>Doe</u> or fawn

Hunt		Dates of	f Seasons	Limited		
Area	Type	Opens	Closes	Quota	<u>License</u>	Limitations
68	1	Sep. 2120	Oct. 22	<del>300</del> 250	Limited quota	Limited quota licenses; any Any antelope
<u>68</u>	6	Sep. 2120	Oct. 22	<del>50</del> 25	Limited quota	Limited quota licenses; doe <u>Doe</u> or fawn
69	1	Sep. 15	Oct. 31	<del>100</del> <u>75</u>	Limited quota	Limited quota licenses; any Any antelope
<u>69</u>	6	Sep. 15	Oct. 31	25	Limited quota	Limited quota licenses; doe <u>Doe</u> or fawn
70	1	Sep. 15	Oct. 31	<del>200</del> 100	Limited quota	Limited quota licenses; any Any antelope
<u>70</u>	6	Sep. 15	Nov. 30	<del>200</del> 100	Limited quota	Limited quota licenses; doe <u>Doe</u> or fawn
71	1	Sep. 15	Oct. 31	<del>200</del> 100	Limited quota	Limited quota licenses; any Any antelope
<u>71</u>	6	Sep. 15	Oct. 31	100 <u>50</u>	Limited quota	Limited quota licenses; doe <u>Doe</u> or fawn
72	1	Sep. 15	Oct. 31	600 <u>400</u>	Limited quota	Limited quota licenses; any Any antelope
<u>72</u>	6	Sep. 15	Oct. 31	<del>200</del> 100	Limited quota	Limited quota licenses; doe <u>Doe</u> or fawn
73	1	Sep. 15	Oct. 31	800	Limited quota	Limited quota licenses; any Any antelope
<u>73</u>	6	Sep. 15	Oct. 31	100	Limited quota	Limited quota licenses; doe <u>Doe</u> or fawn
	7	Sep. 15	Oct. 31	100		Limited quota licenses; doe or fawn- valid on private land east of the Bucknum Road (Natrona County- Road 125) within the Casper Creek- drainage
74	1	Sep. 2120	Oct. 22	200	Limited quota	Limited quota licenses; any Any antelope
<u>74</u>	6	Sep. 2120	Oct. 22	25	Limited quota	Limited quota licenses; doe Doe or fawn
75	1	Sep. 2120	Oct. 22	400 <u>300</u>	Limited quota	Limited quota licenses; any Any antelope
<u>75</u>	6	Sep. 2120	Oct. 22	<del>250</del> <u>25</u>	Limited quota	Limited quota licenses; doe <u>Doe</u> or fawn
76	1	Oct. 1	Oct. 31	150	Limited quota	Limited quota licenses; any Any antelope
<u>76</u>	2	Aug. 15	Sep. 30	25	Limited quota	Limited quota licenses; any Any antelope valid on or within one-half (1/2) mile of irrigated land
<u>76</u>	6	Sep. 1	Oct. 31	<u>2550</u>	Limited quota	Limited quota licenses; doe <u>Doe</u> or fawn <u>valid on or within one-half</u> (1/2) mile of irrigated land
	7	Aug. 15	Nov. 15	<del>75</del>		Limited quota licenses; doe or fawn

						valid on or within one half (1/2) mile of irrigated land
77	1	Sep. 20	Oct. 14	75	Limited quota	Limited quota licenses; any Any antelope
<u>77</u>	2	Aug. 15	Sep. 19	<del>75</del> <u>35</u>	Limited quota	Limited quota licenses; any Any antelope valid on or within one-half (1/2) mile of irrigated land
77	6	Aug. 15	Nov. 15	<del>200</del> 100	Limited quota	Limited quota licenses; doe <u>Doe</u> or fawn valid on or within one-half (1/2) mile of irrigated land
78	1	Sep. 20	Oct. 31	125	Limited quota	Limited quota licenses; any Any antelope
<u>78</u>	6	Sep. 1 <u>Aug.</u> 15	Nov. 30	75	Limited quota	Limited quota licenses; doe <u>Doe</u> or fawn valid on or within one-half (1/2) mile of irrigated land
<u>78</u>	7	Sep. 1	Nov. 30	250 <u>150</u>	Limited quota	Limited quota licenses; doe <u>Doe</u> or fawn valid in the Shoshone River drainage

Hunt		Dates of	Seasons	Limited		
Area	Type	Opens	Closes	Quota	<u>License</u>	Limitations
79	6	Sep. 1	Oct. 31	50	Limited quota	Limited quota licenses; doe <u>Doe</u> or fawn valid on or within one-half (1/2) mile of irrigated land
<u>79</u>	9	Aug. 15	Sep. 30	30	Limited quota	Limited quota licenses; any Any antelope, archery only
80	1	Sep. 1	Sep. 30	<del>100</del> <u>75</u>	Limited quota	Limited quota licenses; any Any antelope
80	6	Sep. 1	Sep. 30Oct. 31	<u>2550</u>	Limited quota	Limited quota licenses; doe <u>Doe</u> or fawn <u>valid in the Shoshone River</u> <u>drainage</u>
	7	Sep. 1	Oct. 31	50		Limited quota licenses; doe or fawn- valid in the Shoshone River- drainage
81	1	Oct. 1	Nov. 15	125	Limited quota	Limited quota licenses; any Any antelope
<u>81</u>	6	Oct. 1	Nov. 15	50	Limited quota	Limited quota licenses; doe <u>Doe</u> or fawn valid west of Wyoming Highway 120
82	1	Sep. 20	Oct. 14	150	Limited quota	Limited quota licenses; any Any antelope
82	6	Aug. 15	Oct. 31	50	Limited quota	Limited quota licenses; doe <u>Doe</u> or fawn <u>valid</u> on or within one-half (1/2) mile of irrigated land east of Wyoming Highway 120
82	7	Sep. 20	Oct. 14	75	Limited quota	Limited quota licenses; doe <u>Doe</u> or fawn valid west of Wyoming Highway 120
<u>82</u>	8	Oct. 15	Nov. 30	50	Limited quota	Limited quota licenses; doe <u>Doe</u> or fawn valid in Big Horn County
83	1	Sep. 20	Nov. 7	250	Limited quota	Limited quota licenses; any Any antelope
83	6	Aug. 15	Nov. 15	4 <del>00</del> 100	Limited quota	Limited quota licenses; doe <u>Doe</u> or fawn valid on or within one-half (1/2) mile of irrigated land
84	1	Sep. 2120	Oct. 22	75	Limited quota	Limited quota licenses; any Any antelope
<u>84</u>	6	Sep. 2120	Oct. 22	75	Limited quota	Limited quota licenses; doe-Doe or fawn
85	1	Sep. 10	Oct. 31	15	Limited quota	Limited quota licenses; any Any antelope
86	1	Sep. 10	Oct. 31	50	Limited quota	Limited quota licenses; any Any antelope
<u>86</u>	6	Sep. 10	Oct. 31	25	Limited quota	Limited quota licenses; doe Doe or fawn
Hunt		Dates of Seasons		Limited		
Area	Type	Opens	Closes	Quota	<u>License</u>	Limitations
87	1	Sep. 10	Oct. 31	200	Limited quota	Limited quota licenses; any Any

		1	1		1	
						antelope, except that portion of Area 87 within one (1) mile north and one (1) mile west of the junction of U.S. Highway 191 and Wyoming Highway 352 shall be closed
<u>87</u>	2	Sep. 25	Oct. 31	150	Limited quota	Limited quota licenses; any Any antelope, except that portion of Area 87 within one (1) mile north and one (1) mile west of the junction of U.S. Highway 191 and Wyoming Highway 352 shall be closed
<u>87</u>	6	Sep. 10	Oct. 31	<del>200</del> 150	Limited quota	Limited quota licenses; doe <u>Doe</u> or fawn, except that portion of Area 87 within one (1) mile north and one (1) mile west of the junction of U.S. Highway 191 and Wyoming Highway 352 shall be closed
87	7	Sep. 25	Oct. 31	150	Limited quota	Limited quota licenses; doe <u>Doe</u> or fawn, except that portion of Area 87 within one (1) mile north and one (1) mile west of the junction of U.S. Highway 191 and Wyoming Highway 352 shall be closed
88	1	Sep. 10	Oct. 31	300	Limited quota	Limited quota licenses; any Any antelope, except that portion of Area 88 on Bureau of Land Management B.L.M. land immediately west of and adjacent to the East Green River Road (Sublette County Road 23-110) and west of Sublette County Road 23-179 shall be closed
88	6	Oct. 1	Oct. 31	325	Limited quota	Limited quota licenses; doe <u>Doe</u> or fawn, except that portion of Area 88 on <del>Bureau of Land Management</del> <u>B.L.M.</u> land immediately west of and adjacent to the East Green River Road (Sublette County Road 23-110) and west of Sublette County Road 23-179 shall be closed
89	1	Sep. 10	Oct. 31	<del>325</del> <u>200</u>	Limited quota	Limited quota licenses; any Any antelope
<u>89</u>	<u>2</u>	Oct. 10	Oct. 31	<u>125</u>	Limited quota	Any antelope
<u>89</u>	6	Oct. 1	Oct. 31	375	Limited quota	Limited quota licenses; doe <u>Doe</u> or fawn
<u>89</u>	7	Oct. 1	Oct. 31	75 <u>25</u>	Limited quota	Limited quota licenses; doe Doe or fawn valid south of Wyoming Highway 351 and east of U.S. Highway 189

Hunt		Dates of	Seasons	Limited		
Area	Type	Opens	Closes	Quota	<u>License</u>	Limitations
90	1	Sep. 10	Oct. 31	225	Limited quota	Limited quota licenses; any Any antelope valid east of U.S. Highway 191
<u>90</u>	2	Sep. 10	Oct. 31	<del>200</del> 175	Limited quota	Limited quota licenses; any Any antelope valid west of U.S. Highway 191
<u>90</u>	6	Aug. 15	Sep. 9	<del>225</del> <u>200</u>	Limited quota	Limited quota licenses; doe <u>Doe</u> or fawn valid on private land east of U.S. Highway 191
<u>90</u>	<u>6</u>	Sep. 10	Oct. 31			Unused Area 90 Type 6 licenses doe or fawn valid east of U.S. Highway 191
<u>90</u>	7	Sep. 10	Oct. 31	<del>125</del> <u>75</u>	Limited quota	Limited quota licenses; doe <u>Doe</u> or fawn valid west of U.S. Highway 191
91	1	Sep. 10	Oct. 31	400	Limited quota	Limited quota licenses; any Any antelope
<u>91</u>	6	Sep. 10	Oct. 31	225	Limited quota	Limited quota licenses; doe <u>Doe</u> or fawn
<u>91</u>	7	Aug. 15	Oct. 31	125	Limited quota	Limited quota licenses; doe Doe or fawn valid on private land and Bureau of Reclamation land within Sweetwater County
92	1	Sep. 10	Oct. 31	150	Limited quota	Limited quota licenses; any Any antelope
<u>92</u>	7	Sep. 10	Oct. 31	50	Limited quota	Limited quota licenses; doe <u>Doe</u> or fawn valid within the Farson-Eden Irrigation Project
93	1	Sep. 10	Oct. 31	500 <u>400</u>	Limited quota	Limited quota licenses; any Any antelope
<u>93</u>	6	Sep. 10	Oct. 31	<del>50</del> 25	Limited quota	Limited quota licenses; doe <u>Doe</u> or fawn
93	7	Sep. 10	Oct. 31	<del>100</del> 150	Limited quota	Limited quota licenses; doe <u>Doe</u> or fawn valid north and west of Wyoming Highway 189
94	1	Sep. 10	Oct. 31	<del>500</del> <u>450</u>	Limited quota	Limited quota licenses; any Any antelope
<u>94</u>	6	Sep. 10	Oct. 31	250	Limited quota	Limited quota licenses; doe <u>Doe</u> or fawn
<u>94</u>	7	Sep. 10	Oct. 31	200	Limited quota	Limited quota licenses; doe <u>Doe</u> or fawn valid on or within one (1) mile of irrigated land
95	1	Sep. 10	Oct. 31	325	Limited quota	Limited quota licenses; any Any antelope
<u>95</u>	7	Sep. 10	Oct. 31	75	Limited quota	Limited quota licenses; doe Doe or fawn valid on irrigated land
96	1	Sep. 10	Oct. 31	75 <u>50</u>	Limited quota	Limited quota licenses; any Any

						antelope
<u>96</u>	7	Sep. 10	Oct. 31	25	Limited quota	Limited quota licenses; doe <u>Doe</u> or fawn valid within the Farson-Eden Irrigation Project

Hunt		Dates of	Seasons	Limited		
Area	Type	Opens	Closes	Quota	<u>License</u>	Limitations
97,	1	Sep.	Oct. 22	<del>250</del> 300	Limited	Limited quota licenses; any Any
117		<del>21</del> <u>20</u>			<u>quota</u>	antelope
<u>97,</u>	2	Aug. 15	Oct. 22	100 <u>50</u>	<u>Limited</u>	Limited quota licenses; any Any
<u>117</u>					<u>quota</u>	antelope valid in that portion of Area
						97 south of U.S. Highway 26 and in all of Area 117
07	(	C	0-4 22	150	T !!4. J	
97, 117	6	Sep. 2120	Oct. 22	150	Limited quota	Limited quota licenses; doe <u>Doe</u> or fawn
97,	7	Aug. 15	Oct. 22	150 <u>75</u>	Limited	Limited quota licenses; doe-Doe or
$\frac{27}{117}$	'	Aug. 13	OCt. 22	130/13	quota	fawn valid in that portion of Area 97
117					quota	south of U.S. Highway 26 and in all of
						Area 117
98	1	Sep. 10	Oct. 31	<del>175</del> 200	Limited	Limited quota licenses; any Any
		-			quota	antelope
<u>98</u>	6	Sep. 10	Oct. 31	350 <u>300</u>	Limited	Limited quota licenses; doe Doe or
					<u>quota</u>	fawn
99	1	Sep. 10	Oct. 31	225	<u>Limited</u>	Limited quota licenses; any Any
					<u>quota</u>	antelope
<u>99</u>	6	Sep. 10	Oct. 31	400	<u>Limited</u>	Limited quota licenses; doe <u>Doe</u> or
					<u>quota</u>	fawn
<u>99</u>	7	Sep. 10	Oct. 31	50	<u>Limited</u>	Limited quota licenses; doe <u>Doe</u> or
					<u>quota</u>	fawn valid north and west of
						Wyoming Highway 410 and west of Uinta County Road 271
00	0	C 1	Oct. 31	50	T !!4. J	·
<u>99</u>	0	Sep. 1	Oct. 31	30	<u>Limited</u> quota	Limited quota licenses; any Any antelope, muzzle-loading firearms
					quota	only
100	1	Sep. 10	Oct. 31	200	Limited	Limited quota licenses; any Any
		a cr			quota	antelope
100	6	Sep. 10	Oct. 31	150	Limited	Limited quota licenses; doe Doe or
		1			quota	fawn
100	7	Sep. 10	Oct. 31	100	Limited	Limited quota licenses; doe Doe or
					quota	fawn valid west of the Bear River
						Divide
102	1	Oct. 15	Nov. 15	<u>550<b>500</b></u>	<u>Limited</u>	Limited quota licenses; any Any
					<u>quota</u>	antelope
<u>102</u>	6	Sep. 1	Sep. 30	500	<u>Limited</u>	Limited quota licenses; doe <u>Doe</u> or
					<u>quota</u>	fawn valid on private land
<u>102</u>	<u>6</u>	Oct. 15	Nov. 15			Unused Area 102 Type 6 licenses
						valid in the entire area
103	1	Oct. 5	Oct. 31	375	<u>Limited</u>	Limited quota licenses; any Any
105		0		200570	quota	antelope
<u>103</u>	6	Oct. 5	Dec. 31	<del>200</del> 250	Limited	Limited quota licenses; doe Doe or
100		0 . 7	D 21	2251==	<u>quota</u>	fawn
<u>103</u>	7	Oct. 5	Dec. 31	<del>225</del> 175	<u>Limited</u>	Limited quota licenses; doe Doe or
					<u>quota</u>	fawn valid south of Cottonwood Creek

	т.	1 -	r _	T		T
104	1	Oct. 5	Oct. 19	200		Limited quota licenses; any antelope- valid off national forest
	6	Oct. 5	Oct. 19	175		Limited quota licenses; doe or fawn- valid off national forest
		Oct. 20	Nov. 15			Limited quota licenses; Type 1 and Type 6 licenses valid in the entire area
106	1	Sep. 2120	Oct. 22	125 <u>100</u>	Limited quota	Limited quota licenses; any Any antelope
<u>106</u>	6	Sep. 2120	Oct. 22	<del>50</del> 25	<u>Limited</u> quota	Limited quota licenses; doe <u>Doe</u> or fawn
107	1	Sep. 10	Sep. 30Oct. 22	50	Limited quota	Limited quota licenses; any Any antelope
<u>107</u>	6	Sep. 10	Sep. 30Oct. 22	50	Limited quota	Limited quota licenses; doe <u>Doe</u> or fawn
<u>107</u>	0	Aug. 20	Sep. 9	50	Limited quota	Limited quota licenses; any Any antelope, muzzle-loading firearms and handguns only
108	1	Sep. 20	Oct. 14 <u>31</u>	100 <u>75</u>	<u>Limited</u> <u>quota</u>	Limited quota licenses; any Any antelope
<u>108</u>	6	Sep. 20	Oct. 14 <u>31</u>	<del>75</del> <u>50</u>	<u>Limited</u> <u>quota</u>	Limited quota licenses; doe <u>Doe</u> or fawn
109	1	Sep. 15	Nov. 30	<del>300</del> <u>350</u>	<u>Limited</u> <u>quota</u>	Limited quota licenses; any Any antelope
<u>109</u>	6	Sep. 15	Nov. 30	300	<u>Limited</u> <u>quota</u>	Limited quota licenses; doe <u>Doe</u> or fawn
110	1	Sep. 20	Oct. 14	150 <u>100</u>	<u>Limited</u> <u>quota</u>	Limited quota licenses; any Any antelope
<u>110</u>	6	Sep. 20	Oct. 14	100 <u>25</u>	Limited quota	Limited quota licenses; doe <u>Doe</u> or fawn
111	1	Sep. 2120	Oct. 14	100	Limited quota	Limited quota licenses; any Any antelope
<u>111</u>	6	Sep. 2120	Oct. 14	100 <u>50</u>	Limited quota	Limited quota licenses; doe <u>Doe</u> or fawn
<u>111</u>		Nov. 15	Dec. 31			Unused Area 111 Type 1 and Type 6 licenses valid for doe or fawn
112	1	Sep. 20	Oct. 31	150 <u>100</u>	Limited quota	Limited quota licenses; any Any antelope
113	1	Oct. 1	Oct. 31	200	Limited quota	Limited quota licenses; any Any antelope
<u>113</u>	2	Oct. 11	Oct. 31	200	Limited quota	Limited quota licenses; any Any antelope
<u>113</u>	6	Oct. 1	Oct. 31	350	Limited quota	Limited quota licenses; doe <u>Doe</u> or fawn
114	1	Oct. 1	Oct. 31	50	Limited quota	Limited quota licenses; any Any antelope

114	2	Aug. 15	Sep. 30	150 <u>50</u>	Limited quota	Limited quota licenses; any Any antelope valid on or within one-half (1/2) mile of irrigated land
114	6	Aug. 15	Nov. 15 <u>30</u>	<del>500</del> 200	Limited quota	Limited quota licenses; doe <u>Doe</u> or fawn valid on or within one-half (1/2) mile of irrigated land
115	1	Oct. 1	Oct. 31	150	Limited quota	Limited quota licenses; any Any antelope
115	6	<del>Oct.</del> 1 <u>Sep. 1</u>	Oct. 31	<del>175</del> 200	<u>Limited</u> quota	Limited quota licenses; doe <u>Doe</u> or fawn valid east of the Nowood River or south and west of Cornell Gulch or Nowater Stock Trail ( <u>Bureau of Land-Management B.L.M.</u> Road 1404)

Section 43. Special Archery Seasons. Hunt Areas listed in this section shall have special archery hunting seasons starting on the dates as specified in this Section. Special archery seasons close when the earliest any antelope season for the Hunt Area opens as listed in Section 32 of this Chapter. Archers shall possess a limited quota antelope license in addition to an archery license in order to hunt antelope during any special archery season.

Archers shall only hunt in the Hunt Area(s) and for the sex of antelope set forth by the limitations of their license as specified in Section 32 of this Chapter.

Hunt Area	Opening Date	Limitations
1-5, 17	Sep. 1	Refer to Section 32 of this Chapter
6-11, 15, 16, 18-27, 29-32, 34, 37, 38, 41-48, 50-53, 55-78, 80-100, 102, 103, 104, 106-115, 117	Aug. 15	Refer to Section 32 of this Chapter

### Section <u>54</u>. Disabled Hunter Season Extension.

(a)—Any person qualified for and in possession of a Disabled Hunter Permit issued by the Department in accordance with Wyoming Game and Fish-Commission Regulation Chapter 35, Regulation For Disabled Hunter And Disabled Hunter Companion Permits, may hunt antelope five (5) days prior to the earliest opening date in the Hunt Area(s) and for the sex of antelope set forth by the limitations of their license as specified in Section 32 of this Chapter.

(b) Hunters participating in a disabled hunter season extension shall be in possession of a Disabled Hunter Permit which shall be immediately produced for inspection upon request of an officer authorized to enforce this regulation.

## Section 65. Hunt Area Descriptions.

Area and Number.

**Area 1. Crook.** Beginning where Wyoming Highway 112 crosses the Wyoming-Montana state line; southwesterly along said highway to Wyoming Highway 24 in the town of Hulett; southerly along said highway to U.S. Highway 14; westerly along said highway to the Cabin Creek Road (Crook County Road 116); northwesterly along said road to the Oshoto Road (Crook County Road 263); westerly along said road to the "D" Road (Crook County Road 68); northerly along said road to the Rocky Point Road in Campbell County (Campbell County Road 85); northerly along said road to the Wyoming-Montana state line; easterly along said line to Wyoming Highway 112.

- **Area 2. Bearlodge.** Beginning where Wyoming Highway 112 crosses the Wyoming-Montana state line; easterly along said line to the Wyoming-South Dakota state line; southerly along said line to Interstate Highway 90; westerly along said Interstate Highway to the town of Sundance and U.S. Highway 14; northwesterly along said highway to Wyoming Highway 24; northerly along said highway to Wyoming Highway 112 in the town of Hulett; northeasterly along said highway to the Wyoming-Montana state line.
- **Area 3. Keyhole.** Beginning where Interstate Highway 90 intersects U.S. Highway 14 in the town of Sundance; southerly and westerly along Interstate Highway 90 to its intersection with the "D" Road (Crook County Road 68); northerly along said road to the Oshoto Road (Crook County Road 263); easterly along said road to the Cabin Creek Road (Crook County Road 116); southerly and easterly along said road to U.S. Highway 14; easterly and southerly along said highway to Interstate Highway 90 in the town of Sundance.
- **Area 4. Arch Creek.** Beginning in the town of Upton at the junction of U.S. Highway 16 and Wyoming Highway 116; westerly and northerly along U.S. Highway 16 to Interstate Highway 90 at the town of Moorcroft; easterly along said Interstate Highway to the town of Sundance and Wyoming Highway 116; southerly and westerly along said highway to its junction with U.S. Highway 16 in the town of Upton.
- **Area 5. Inyan Kara.** Beginning where Interstate Highway 90 crosses the Wyoming-South Dakota state line; southerly along said line to U.S. Highway 16; northerly and westerly along said highway to Wyoming Highway 116 in the town of Upton; northerly and easterly along said highway to the town of Sundance and Interstate Highway 90; easterly along said Interstate Highway to the Wyoming-South Dakota state line.
- **Area 6. South Newcastle.** Beginning where U.S. Highway 16 intersects the Wyoming-South Dakota state line; southerly along said line to the Dewey Road (Weston County Road 2); northwesterly along said road to U.S. Highway 85; southerly along said highway to Cheyenne River Road (Weston County Road 54); westerly along said road to the Lynch Road (Weston County Road 7A); northerly along said road to Wyoming Highway 450; northeasterly along said highway to U.S. Highway 16; southeasterly along said highway to the Wyoming-South Dakota state line.
- Area 7. South Upton. Beginning where Wyoming Highway 450 intersects U.S. Highway 16; southwesterly along Wyoming Highway 450 to the Keeline Road (U.S.F.S. Road 930); northwesterly along said road to Black Thunder Creek; easterly down said creek to Bacon Creek; northerly up said creek to Newel Prong; northerly up said prong to the divide between the Cheyenne River and Belle Fourche River; northeasterly along said divide to the divide between Four Horse Creek and Raven Creek; northwesterly along said divide to the Belle Fourche River; northeasterly down said river to Interstate Highway 90; easterly along said highway to U.S. Highway 16; southeasterly along said highway to Wyoming Highway 450.
- Area 8. Niobrara. Beginning where the Boner Road (Niobrara County Road 18) crosses the Wyoming-South Dakota state line; westerly along said road to U.S. Highway 85; southerly along said highway to Wyoming Highway 270; westerly along said highway to Wyoming Highway 272; northerly along said highway to the North Lance Creek Road (Niobrara County Road 14); northerly and westerly along said road to the Niobrara-Converse county line and the Dull Center Road (Converse County Road 38); westerly along said road to the Clareton Road (Converse County Road 39); northerly along said road to the Niobrara-Weston county line and the Lynch Road (Weston County Road 7A); northerly along said road to the Cheyenne River Road (Weston County Road 54); easterly along said road to U.S. Highway 85; northerly along said highway to the Dewey Road (Weston County Road 2); easterly along said road to the Wyoming-South Dakota state line; southerly along said line to the Boner Road (Niobrara County Road 18).
- **Area 9. Lance Creek.** Beginning where U.S. Highway 20 crosses the Wyoming-Nebraska state line; westerly along said highway to the Twenty Mile Creek Road (Converse County Road 46) at Lost

Springs; northerly along said road to the Manning Road (Converse County Road 53); easterly along said road to the Converse-Niobrara county line and the Twenty Mile Road (Niobrara County Road 23); easterly along said road to Wyoming Highway 271; easterly along said highway to the town of Lance Creek and Wyoming Highway 270; northerly and easterly along said highway to U.S. Highway 85; northerly along said highway to the Boner Road (Niobrara County Road 18); easterly along said road to the Wyoming-South Dakota state line; southerly along said line to the Wyoming-Nebraska state line; southerly along said line to U.S. Highway 20.

- **Area 10.** Lake De Smet. Beginning at the junction of U.S. Highways 14 and 16 at Ucross; southerly along U.S. Highway 16 to Interstate Highway 90; northwesterly along said highway to U.S. Highway 14; southeasterly along said highway to U.S. Highway 16 at Ucross.
- **Area 11. Rawhide Butte.** Beginning where U.S. Highway 20 intersects the Wyoming-Nebraska state line; southerly along said line to the North Platte River; northwesterly up said river to Glendo Dam; northerly along the eastern shore of Glendo Reservoir to the North Platte River; northwesterly up said river to Interstate Highway 25; northerly along said highway to U.S. Highway 20 at the Orin Junction; easterly along said highway to the Wyoming-Nebraska state line.
- **Area 15. Clearmont.** Beginning where the Powder River crosses the Wyoming-Montana state line; southerly up said river to U.S. Highway 14; westerly along said highway to Interstate Highway 90; northwesterly along said highway to the Wyoming-Montana state line; easterly along said line to the Powder River.
- **Area 16.** Ucross. Beginning where U.S. Highway 14 crosses the Powder River; southerly up said river to Interstate Highway 90; northwesterly along said highway to U.S. Highway 16; northeasterly along said highway to U.S. Highway 14; easterly along said highway to the Powder River.
- **Area 17. Gillette.** Beginning where Wyoming Highway 59 crosses the Wyoming-Montana state line; southerly along said highway to U.S. Highway 14-16; southerly along said highway to Interstate Highway 90 west of the town of Gillette; westerly along said highway to the Powder River; northerly down said river to the Wyoming-Montana state line; easterly along said line to Wyoming Highway 59.
- **Area 18. Rockypoint.** Beginning where the Rocky Point Road crosses the Wyoming-Montana state line; southerly along said road to the "D" Road; southerly along said road to Cabin Creek; westerly up said creek to the Cabin-Mitchell Creek hydrographic divide; westerly along said divide to Mitchell Creek; westerly down said creek to the Spring Creek Road north of Adon; southerly and westerly along said road to the Cow Creek Road; westerly along said road to Wyoming Highway 59; northerly along said highway to the Wyoming-Montana state line; easterly along said line to the Rocky Point Road.
- **Area 19. Rozet.** Beginning where the "D" Road crosses Cabin Creek; southerly along said road to Interstate Highway 90; westerly along said highway to U.S. Highway 14-16 west of the city of Gillette; northerly along said highway to Wyoming Highway 59; northerly along said highway to the Cow Creek Road; easterly along said road to the Spring Creek Road north of Adon; northeasterly along said road to Mitchell Creek; easterly up said creek to the Mitchell Creek-Cabin Creek hydrographic divide; easterly along said divide to Cabin Creek; easterly down said creek to the "D" Road.
- Area 20. Upper Powder River. Beginning at the junction of the Trabing Road (Johnson County Road 13) and Interstate Highway 25; southerly along said highway to Wyoming Highway 191; westerly along said highway to Wyoming Highway 190; southerly along said highway to the town of Barnum and the Barnum Mountain Road; westerly along said road to the Hazelton Road (Washakie County Road 81-Johnson County Road 3); northerly along said road to the Gold Mine Road (U.S.F.S. Road 452); northerly along said road to the Canyon Creek Road (U.S.F.S. Road 25); northerly along said road to U.S. Highway 16; easterly along said highway to the Crazy Woman Canyon Road (Johnson County Road 14); easterly

along said road to Wyoming Highway 196; northerly along said highway to the Trabing Road (Johnson County Road 13); easterly along said road to Interstate Highway 25.

- Area 21. Middle Fork. Beginning at the town of Kaycee and Interstate Highway 25; southeasterly along said highway to the Midwest interchange and the Smoky Gap Road (Natrona County Road 115); westerly along said road to the Dead Horse Road (Natrona County Road 114); southwesterly along said road to the Wild Horse Trail (Natrona County Road 113); westerly along said road to the 33 Mile Road (Natrona County Road 110); northwesterly along said road to the Hazelton Road (Washakie County Road 81); northerly along said road to the Barnum Mountain Road; easterly along said road to the town of Barnum and Wyoming Highway 190; northeasterly along said highway to Wyoming Highway 191; easterly along said highway to Interstate Highway 25.
- **Area 22. Crazy Woman.** Beginning where Interstate Highway 90 crosses the Powder River; southerly up said river to Wyoming Highway 192; westerly along said highway to Interstate Highway 25; northerly along said highway to Interstate Highway 90; southeasterly along said highway to the Powder River.
- **Area 23. Pumpkin Buttes.** Beginning at the junction of U.S. Highway 14-16 and Wyoming Highway 59 at the city of Gillette; southerly along Wyoming Highway 59 to Wyoming Highway 387 at Reno Junction; southwesterly along Wyoming Highway 387 to Wyoming Highway 192; northwesterly along said highway to the Powder River at Sussex; northerly down said river to Interstate Highway 90; easterly along said highway to U.S. Highway 14-16 at the city of Gillette; easterly along said highway to Wyoming Highway 59.
- Area 24. Thunder Basin. Beginning where Interstate Highway 90 crosses the Belle Fourche River; southwesterly up said river to the divide between Four Horse Creek and Raven Creek; southeasterly along said divide to the divide between the Cheyenne River and Belle Fourche River Divide; southwesterly along said divide to Newel Prong; southerly down said prong to Bacon Creek; southerly down said creek to Black Thunder Creek; westerly up said creek to the Keeline Road (U.S.F.S. Road 930); southeasterly along said road to Wyoming Highway 450; westerly along said highway to Wyoming Highway 59; northerly along said highway to Interstate Highway 90; easterly along said highway to the Belle Fourche River.
- Area 25. Ormsby. Beginning where Wyoming Highway 259 intersects Wyoming Highway 387 at the town of Midwest; northeasterly along Wyoming Highway 387 to the top of Pine Ridge; southerly along the top of Pine Ridge to Blue Hill and the head of the West Fork of Sand Creek; southeasterly down said creek to Sand Creek; southeasterly along said creek to the 55 Ranch Road (Converse County Road 23); southerly along said road to Wyoming Highway 95; southwesterly along said highway to the North Platte River; westerly up said river to Interstate Highway 25 in the city of Casper; northerly along said highway to Wyoming Highway 259; easterly along said highway to Wyoming Highway 387 at the town of Midwest.
- Area 26. Bear Creek. Beginning where Wyoming Highway 387 intersects Wyoming Highway 59 at Reno Junction; southerly along Wyoming Highway 59 to the North Platte River at the town of Douglas; westerly up said river to Wyoming Highway 95; northeasterly along said highway to the 55 Ranch Road (Converse County Road 23); northerly up said road to Sand Creek; northwesterly up said creek to the West Fork of Sand Creek; northwesterly up said creek to the top of Pine Ridge at Blue Hill; northerly along the top of Pine Ridge to Wyoming Highway 387; northeasterly along said highway to Wyoming Highway 59 at Reno Junction.
- **Area 27. Bill.** Beginning at the junction of Wyoming Highways 59 and 450; easterly along Wyoming Highway 450 to the Lynch Road (Weston County Road 7A); southerly along said road to the Weston-Converse county line and the Clareton Road (Converse County Road 39); southerly along said road to the Dull Center Road (Converse County Road 38); westerly along said road to the Rochelle Hills Road (U.S.F.S. Road 933); northerly along said road to the Cheyenne River; westerly up said river to its confluence with Antelope Creek and the Dry Fork of the Cheyenne River; southwesterly up the Dry Fork of

the Cheyenne River to Wyoming Highway 59; northerly along said highway to the junction of Wyoming Highways 59 and 450.

Area 29. Shawnee. Beginning where Interstate Highway 25 crosses the North Platte River immediately south of Orin Junction; westerly and northerly up said river to Wyoming Highway 59 at the town of Douglas; northerly along said highway to the Dry Fork of the Cheyenne River; northeasterly down said fork to its confluence with Antelope Creek and the Cheyenne River; easterly down the Cheyenne River to the Rochelle Hills Road (U.S.F.S. Road 933); southerly along said road to the Dull Center Road (Converse County Road 38); easterly along said road to the Converse-Niobrara county line and the North Lance Creek Road (Niobrara County Road 14); easterly and southerly along said road to Wyoming Highway 272; southerly along said highway to Wyoming Highway 270; southwesterly along said highway to the town of Lance Creek and Wyoming Highway 271; westerly along said highway to the Twenty Mile Road (Niobrara County Road 23); westerly along said road to the Converse-Niobrara County line and the Manning Road (Converse County Road 53); westerly along said road to the Twenty Mile Creek Road (Converse County Road 46); southerly along said road to U.S. Highway 18-20 at the town of Lost Springs; westerly along said highway to Interstate Highway 25 at Orin Junction; southerly along said highway to the North Platte River.

Area 30. LaPrele. Beginning at the confluence of Deer Creek and the North Platte River at the town of Glenrock; easterly and southerly down said river to the Jackalope Warm Springs and the Esterbrook Highway (Wyoming Highway 94); southerly along said highway to the Esterbrook Road (Converse County Road 5); southerly along said road to the town of Esterbrook and U.S.F.S. Road 633; easterly and southerly along said road to the divide between Soldier Creek and Horseshoe Creek; southerly along said divide to the divide between Horseshoe Creek and the North Laramie River; westerly and northerly along said divide to Blacktail Peak and the head of South Fork Creek tributary to LaBonte Creek; northerly down said creek to U.S.F.S. Road 658; westerly along said road to the Old Fort Fetterman Road (Converse County Road 16); northerly along said road to the divide between Corduroy Creek and Rocky Ford Creek; westerly along said divide to the divide between LaPrele Creek and the Little Medicine Bow River; westerly along said divide to the Converse-Albany county line; westerly along said line to the Little Medicine Road (Albany County Road 62); southwesterly along said road to U.S.F.S. Road 660; northwesterly along said road to Curry Creek; northwesterly down said creek to Deer Creek; northerly down said creek to the North Platte River at the town of Glenrock.

Area 31. Hat Six. Beginning where the Casper city limits intersect Wyoming Highway 251 (Casper Mountain Road); easterly and northerly along said city limits to the North Platte River; easterly down said river to Deer Creek at the town of Glenrock; southerly along said creek to Sawmill Creek; southerly and westerly up said creek to the top of Reno Hill and the divide between Soldier Creek and the West Fork of Deer Creek; westerly along said divide to the divide between the East Fork of Bates Creek and the West Fork of Deer Creek; westerly along said divide to the divide between Kerfoot Creek and the West Fork of Deer Creek; westerly along said divide to the divide between the West Fork of Deer Creek, Kerfoot Creek and Smith Creek; northerly and westerly along said divide to the head of Smith Creek; northerly across Muddy Mountain along the divide of Corral Creek and Otter Creek to the divide between Red Creek and the Clear Fork of Muddy Creek; northerly along said divide to the Circle Drive Road (Natrona County Road 505); northerly along said road to Wyoming Highway 251; northerly along said highway to the Casper city limits.

Area 32. Bates Creek. Beginning where the Pathfinder Dam crosses the North Platte River; easterly and northerly down said river to the Casper city limits; southerly and easterly along said limits to Wyoming Highway 251 (Casper Mountain Road); southerly along said road to the Circle Drive Road (Natrona County Road 505); southerly along said road to the divide between Red Creek and the Clear Fork of Muddy Creek; southerly along said divide to the divide between Corral Creek and Otter Creek; southerly across Muddy Mountain along said divide to the head of Smith Creek; southerly and easterly to the divide between Smith Creek, Kerfoot Creek and the West Fork of Deer Creek; easterly along said divide to the divide between Kerfoot Creek and the West Fork of Deer Creek; easterly along said divide to the divide

between Spruce Creek and the West Fork of Deer Creek; easterly along said divide to the divide between the East Fork of Bates Creek and West Fork of Deer Creek; easterly along said divide to the divide between Soldier Creek and the West Fork of Deer Creek; easterly along said divide to Reno Hill and the head of Sawmill Creek; easterly and northerly down said creek to Deer Creek; southerly up said creek to Curry Creek; southeasterly up said creek to U.S.F.S. Road 660; westerly along said road to its termination at the Squaw Springs Trail Road; southwesterly along said road to the Bates Creek Road (Natrona County Road 402); southwesterly along said road to the Spring Creek Road; westerly along said road to the Lone Tree Road (Bureau of Land Management B.L.M. Road 3141); southerly along said road to the Shirley Ridge Road (Carbon County Road 2); southwesterly along said road to Wyoming Highway 77; southerly along said highway to the Chalk Mountain Road (Bureau of Land Management B.L.M. Road 3129); westerly and northerly along said road to the Dry Creek Road (Carbon County Road 103); northwesterly along said road to the south fork of Canyon Creek; westerly and northerly down said fork to Canyon Creek; westerly down said creek to the east shore of Pathfinder Reservoir; northeasterly along said east shore to the Pathfinder Dam and the North Platte River.

Area 34. Rock Eagle Goshen Hole. Beginning where Wyoming Highway 151 crosses the Wyoming Nebraska state line; westerly along said highway to U.S. Highway 85 at Bear Mountain Station; northerly along said highway to Wyoming Highway 313; westerly along said highway to Interstate Highway 25 crosses the Laramie River; northerly along said highway to the Laramie River; northeasterly down said river to the North Platte River; southeasterly southerly down said river to the Wyoming-Nebraska state line; south along said line to Wyoming Highway 151 southerly along said line to Interstate Highway 80; westerly along said highway to Interstate Highway 25; northeasterly along said highway to the Laramie River.

Area 35. Horse Creek. Beginning at the town of Chugwater and Wyoming Highway 313; easterly along said highway to U.S. Highway 85; southwesterly along said highway to Interstate Highway 25; north along said highway to Wyoming Highway 313.

Area 36. Burns. Beginning at the junction of Wyoming Highway 151 and the Wyoming Nebraska state line; southerly along said line to Interstate Highway 80; westerly along said highway to Interstate Highway 25; northeasterly along said highway to U.S. Highway 85; easterly and northerly along said highway to Wyoming Highway 151; easterly along said highway to the Wyoming Nebraska state line.

**Area 37. Harriman.** Beginning at the city of Laramie and Interstate Highway 80; southeasterly along said highway to Interstate Highway 25 at the city of Cheyenne; southerly along said highway to the Wyoming-Colorado state line; west along said line to U.S. Highway 287; northerly along said highway to Interstate Highway 80.

Area 38. Little Bear Creek. Beginning at the junction of Wyoming Highway 34 and Interstate Highway 25, near the city of Wheatland; southerly along said Interstate to Wyoming Highway 211, near the city of Cheyenne; northwesterly along said highway to the McLees Road (Laramie County Road 103-1); northwesterly along said road to the Bell Ranch Road; northwesterly along said road to the Sybille Road (Albany County Road 12); northeasterly along said road to Wyoming Highway 34; northeasterly along said highway to Interstate Highway 25.

Area 38. Iron Mountain. Beginning in the city of Laramie and U.S. Highway 30; northerly along said highway to where U.S. Highway 30 crosses the Laramie River; northeasterly down said river to Interstate Highway 25; southerly along said highway to Interstate Highway 80; westerly along said highway to the city of Laramie.

Area 39. Bluegrass. Beginning where U.S. Highway 30 crosses the Laramie River; south of the town of Bosler; northeasterly down said river to Interstate Highway 25; north of the city of Wheatland; southerly along said highway to Wyoming Highway 34; southwesterly along said highway to the Sybille

Road (Albany County Road 12); southerly and westerly along said road to Wyoming Highway 34; southwesterly along said highway to U.S. Highway 30; northerly along said highway to the Laramie River.

Area 40. East Laramie. Beginning in the city of Laramie and U.S. Highway 30; northerly along said highway to Wyoming Highway 34; northeasterly along said highway to the Sybille Road (Albany County Road 12); easterly along said road to the Bell Ranch Road; easterly along said road to the McLees Road (Laramie County Road 103); southeasterly along said road to Wyoming Highway 211; southerly along said highway to the Fisher Canyon Rogers Canyon Road (Laramie County Road 228 Albany County Road 17); westerly along said road to U.S. Highway 30.

Area 41. Laramie Peak. Beginning where the Big Laramie River crosses the Dodge Ranch Road; northerly along said road to the Garrett Road (Albany County Road 713); northerly and westerly along said road to the Fetterman Road (Albany County Road 61); southerly along said road to the Mule Creek Road (Albany County Road 64); northwesterly along said road to Albany County Road 610; northerly along said road to Sheep Creek; northerly up said creek to the southern boundary of the Laramie Peak Division of the Medicine Bow National Forest; northwesterly along said boundary to the Albany-Converse county line; east along said line to LaPrele Creek; southerly up said creek to the divide between LaPrele Creek and the Little Medicine Bow River; easterly along said divide to the divide between Corduroy Creek and Rocky Ford Creek; easterly along said divide to the Fetterman Road (Albany County Road 61); southerly along said road to U.S.F.S. Road 658; easterly along said road to South Fork Creek, tributary to LaBonte Creek; southerly up said creek to the divide between Horseshoe Creek and the North Laramie River; southeasterly along said divide to the head of Friend Creek; southerly down said creek to Bear Creek; easterly down said creek to the North Laramie River; easterly down said river to the Cottonwood Park Road (Albany County Road 71); southerly down said road to its junction with the Palmer Canyon Road (Albany County Road 721); easterly along said road to Ashley Creek; southerly down said creek to Duck Creek; easterly down said creek to the Big Laramie River; southerly and westerly up said river to the Dodge Ranch Road.

Area 42. Laramie Plains. Beginning at the junction of the Marshall Road (Albany County Road 610) and U.S. Highway 30 north of the town of Rock River; northeasterly along said road to the Mule Creek Road (Albany County Road 64); southerly along said road to the Fetterman Road (Albany County Road 61); northerly along said road to the Garrett Road (Albany County Road 713); southeasterly along said road to the Dodge Ranch Road; southerly along said road to the Big Laramie River; southwesterly up said river to U.S. Highway 30; northwesterly along said highway to the Marshall Road (Albany County Road 610).

**Area 43. Cooper Lake.** Beginning at the junction of Wyoming Highway 13 and U.S. Highway 30 north of the town of Rock River; southeasterly along U.S. Highway 30 to Interstate Highway 80; northwesterly along said highway to Rock Creek; northeasterly down said creek to Wyoming Highway 13 west of the town of McFadden; northeasterly along said highway to U.S. Highway 30.

**Area 44. South Laramie.** Beginning at the city of Laramie and U.S. Highway 287; southerly along said highway to the Wyoming-Colorado state line; west along said line to Wyoming Highway 230; northeasterly along said highway to U.S. Highway 287.

Area 45. West Laramie. Beginning at the city of Laramie and Wyoming Highway 230; southwesterly along said highway to the divide between the Laramie River and the North Platte River; northerly along said divide to the divide between the Medicine Bow River and the Laramie River at Medicine Bow Peak; northeasterly along said divide to Deep Creek; northeasterly down said creek to Rock Creek; northeasterly down said creek to Interstate Highway 80 at Arlington; southeasterly along said highway to Wyoming Highway 230.

**Area 46. Kyle.** Beginning where U.S. Highway 30 intersects Wyoming Highway 72; easterly along U.S. Highway 30 to Wyoming Highway 13; southwesterly along said highway to Rock Creek west of

the town of McFadden; southwesterly up said creek to Interstate Highway 80; northwesterly along said highway to Wyoming Highway 72; northerly along said highway to U.S. Highway 30.

Area 47. Shirley Basin. Beginning at U.S. Highway 30 in the town of Medicine Bow; westerly along said highway to Wyoming Highway 72; northerly along said highway to the Hanna-Leo Road (Carbon County Road 291); northerly along said road to Troublesome Creek; northerly up said creek to the Troublesome Spring Road on Shirley Mountain; northerly along said road to the Bureau of Land-Management B.L.M. Fire Camp Road (Bureau of Land Management B.L.M. Road 3115); northwesterly along said road to the Leo-Shirley Basin Road (Carbon County Road 102) at Pryor Flat; northeasterly along said road to the Dry Creek Road (Carbon County Road 103); northerly along said road to the Chalk Mountain Road (Bureau of Land Management B.L.M. Road 3129); easterly along said road to Wyoming Highway 77; northerly along said highway to the Shirley Ridge Road (Carbon County Road 2), northeasterly along said road to the Lone Tree Road (Bureau of Land Management B.L.M. Road 3141); northerly along said road to the Spring Creek Road; easterly along said road to the Bates Creek Road (Natrona County Road 402); northeasterly along said road to the Squaw Springs Trail Road; northerly along said road to U.S.F.S. Road 660; southeasterly along said road to the Little Medicine Road (Albany County Road 62); northeasterly along said road to the south boundary of the Laramie Peak Division of the Medicine Bow Forest; southerly and easterly along said boundary to Sheep Creek; southerly along said creek to its second crossing with the Marshall Road (Albany County Road 610); southerly along said road to U.S. Highway 30; westerly along said highway to the town of Medicine Bow.

Area 48. Leo-Hanna. Beginning at the junction of Wyoming Highway 72 and Interstate Highway 80; westerly along Interstate Highway 80 to the North Platte River; northerly down said river to Canyon Creek; easterly up said creek to the south fork of Canyon Creek; southerly and easterly up said fork to the Dry Creek Road (Carbon County Road 103); southerly along said road to the Leo-Shirley Basin Road (Carbon County Road 102); southwesterly along said road to Pryor Flat and the Bureau of Land-ManagementB.L.M. Fire Camp Road (Bureau of Land ManagementB.L.M. Road 3115); southeasterly along said road to the Troublesome Spring Road; southerly along said road to Troublesome Creek; southerly along said creek to the Hanna-Leo Road (Carbon County Road 291); southerly along said road to the town of Hanna and Wyoming Highway 72; southerly along said highway to Interstate Highway 80.

- **Area 50.** Elk Mountain. Beginning where Interstate Highway 80 crosses the North Platte River; easterly along said highway to Rock Creek at Arlington; southerly up said creek to Deep Creek; southwesterly up said creek to the divide between the Laramie River and the North Platte River; southerly along said divide to Wyoming Highway 230; southwesterly along said highway to the Wyoming-Colorado state line; west along said line to the North Platte River; northerly down said river to Interstate Highway 80.
- **Area 51. Big Creek.** Beginning where the North Platte River crosses the Wyoming-Colorado state line; west along said line to the Encampment River; northeasterly down said river to the North Platte River; southerly up said river to the Wyoming-Colorado state line.
- **Area 52. Spring Creek.** Beginning where the Continental Divide crosses the Wyoming-Colorado state line; northerly along said divide to the Sage Creek Road (Carbon County Road 401); northerly along said road to Sage Creek; northeasterly down said creek to the North Platte River; southerly up said river to the Encampment River; southwesterly up said river to the Wyoming-Colorado state line; westerly along said line to the Continental Divide.
- **Area 53. Baggs.** Beginning at the junction of Wyoming Highway 789 and the Wyoming-Colorado state line; northerly along said highway to Muddy Creek north of Dad; easterly up said creek to the Muddy Creek Road (Bureau of Land Management B.L.M. Road 3306); easterly along said road to the Miller Hill Road (Bureau of Land Management B.L.M. Road 3328); southeasterly along said road to the McCarty Canyon Road (Carbon County Road 503); northeasterly along said road to the Sage Creek Road (Carbon County Road 401); southerly along said road to the Continental Divide at

Middlewood Hill; southerly along said divide to the Wyoming-Colorado state line; westerly along said line to Wyoming Highway 789.

- **Area 55. Red Rim.** Beginning where Wyoming Highway 71 crosses Interstate Highway 80 at the city of Rawlins; southerly along said highway to the divide along Five Mile Ridge; southwesterly along the divide on Five Mile Ridge and Atlantic Rim to the crossing of the Sulphur Springs Ranch Road over Muddy Creek; westerly down said creek to Wyoming Highway 789; northerly along said highway to Interstate Highway 80; easterly along said Interstate to Wyoming Highway 71.
- **Area 56. Iron Springs.** Beginning where Wyoming Highway 71 crosses Interstate Highway 80 at the city of Rawlins; easterly along said Interstate to the North Platte River; southerly up said river to Sage Creek; southwesterly up said creek to the Sage Creek Road (Carbon County Road 401); northerly along said road to Wyoming Highway 71; northerly along said highway to Interstate Highway 80.
- **Area 57. South Wamsutter.** Beginning at the junction of Wyoming Highway 789 and the Wyoming-Colorado state line; westerly along said line to the Cow Creek-Powder Wash Road north of Powder Wash, Colorado; northwesterly along said road to the Bitter Creek Road (Sweetwater County Road 19); northwesterly along said road to Interstate Highway 80; easterly along said highway to Creston Junction and Wyoming Highway 789; southerly along said highway to the Wyoming-Colorado state line.
- **Area 58. Black Butte-Kenny Rim.** Beginning at the junction of Wyoming Highway 430 and the Wyoming-Colorado state line; northwesterly along said highway to Interstate Highway 80 in the town of Rock Springs; easterly along said highway to the Bitter Creek Road (Sweetwater County Road 19); southeasterly along said road to the Carson Springs Junction and the Cow Creek-Powder Wash Road; southeasterly along said road to the Wyoming-Colorado state line; westerly along said line to Wyoming Highway 430.
- Area 59. Aspen Mountain. Beginning where Interstate Highway 80 crosses the Green River; easterly along said highway to the town of Rock Springs and Wyoming Highway 430; southeasterly along said highway to the Mud Springs Road (Sweetwater County Road 32); westerly along said road to the Aspen Mountain Road (Sweetwater County Road 27); southerly along said road to the Clay Basin Pipeline Road (Sweetwater County Road 71); southwesterly along said road to the Ramsey Ranch Road (Sweetwater County Road 34); westerly along said road to U.S. Highway 191; westerly along said highway to the Ramsey Ranch Road (Sweetwater County Road 34); northerly along said road to the Sage Creek Road (Sweetwater County Road 36); westerly along said road to Sage Creek; westerly down said creek to Flaming Gorge Reservoir; northerly along the east shore of said reservoir to the Green River; northeasterly then northwesterly up said river to Interstate Highway 80.
- Area 60. Table Rock. Beginning at the junction of Wamsutter-Crooks Gap Road (Sweetwater County Road 23) and Interstate Highway 80 at the town of Wamsutter; westerly along said highway to Wyoming Highway 377 at Point of Rocks; northerly along said highway to the Nine Mile Road (Sweetwater County Road 15); northerly along said road to the Bar X Road (Sweetwater County Road 21) at the Bar X Ranch; northwesterly along said road to the Oregon Buttes Road (Sweetwater County Road 74); northerly along said road to the Continental Divide Road; northeasterly along said road to the Sand Creek Road; southeasterly along said road to the Red Creek Road (Bureau of Land ManagementB.L.M. Road 3219); southeasterly along said road to the Cyclone Rim Road (Bureau of Land ManagementB.L.M. Road 3216); easterly along said road to the Bison Basin Road (Bureau of Land ManagementB.L.M. Road 3221); southerly along said road to the Hadsell Road (Bureau of Land ManagementB.L.M. Road 3217); easterly along said road to the Osborne Road (Bureau of Land ManagementB.L.M. Road 3212); easterly along said road to the Wamsutter-Crooks Gap Road (Sweetwater County Road 23); southerly along said road to Interstate Highway 80.
- **Area 61. Chain Lakes.** Beginning at the junction of U.S. Highway 287 and Interstate Highway 80 at the city of Rawlins; westerly along said Interstate to the Wamsutter-Crooks Gap Road (Sweetwater

County Road 23); northerly along said road to Crooks Gap and the divide along Green Mountain; southeasterly along said divide to Whiskey Peak and the head of Coal Creek; northeasterly down said creek to U.S. Highway 287; southerly along said highway to Interstate Highway 80.

- **Area 62. South Ferris.** Beginning at the junction of U.S. Highway 287 and Interstate Highway 80 at the city of Rawlins; northerly along said highway to Muddy Gap Junction and the divide along the Ferris Mountains; southeasterly along said divide to Ferris Peak and the northeast branch of the Continental Divide; southeasterly along said branch to Bradley Peak and the divide along the Seminoe Mountains; easterly along said divide to Seminoe Dam and the North Platte River; southerly up said river to Interstate Highway 80; westerly along said Interstate to U.S. Highway 287.
- **Area 63. North Ferris.** Beginning at Muddy Gap Junction; northeasterly along Wyoming Highway 220 to the Kortes Road (Natrona County Road 407); southerly along said road to the North Platte River; southerly up said river to Seminoe Dam and the divide along the Seminoe Mountains; westerly along said divide to Bradley Peak and the northeast branch of the Continental Divide; northwesterly along said divide to Ferris Peak and the divide along the Ferris Mountains; northwesterly along said divide to Muddy Gap Junction.
- Area 64. Bison Basin. Beginning at the confluence of the Sweetwater River and Alkali Creek southwest of Sweetwater Station; southeasterly along the divide between Alkali Creek and the Sweetwater River to the northeast branch of the Continental Divide; northeasterly along said divide to the Crooks Mountain Road (Bureau of Land ManagementB.L.M. Road 2409); southeasterly along said road to the Wamsutter-Crooks Gap Road (Fremont County Road 318 and Sweetwater County Road 23); southerly along said road to the Osborne Road (Bureau of Land ManagementB.L.M. Road 3212); westerly along said road to the Hadsell Road (Bureau of Land ManagementB.L.M. Road 3217); westerly along said road to the Bison Basin Road (Bureau of Land ManagementB.L.M. Road 3216); westerly along said road to the Cyclone Rim Road (Bureau of Land ManagementB.L.M. Road 3216); westerly along said road to the Red Creek Road (Bureau of Land ManagementB.L.M. Road 3219); northwesterly along said road to the Sand Creek Road; northwesterly along said road to the Harris Slough Road; northerly along said road to the Three Forks-Atlantic City Road (Bureau of Land ManagementB.L.M. Road 2317); northwesterly along said road to the Sweetwater River at Phelps-Dodge Bridge; northeasterly down said river to Alkali Creek.
- **Area 65. South Pass.** Beginning where U.S. Highway 287 crosses the south boundary of the Wind River Reservation; southeasterly along said highway to the Sweetwater River; westerly up said river to Rock Creek; northwesterly up said creek to Granite Peak and the divide between the Sweetwater River and Popo Agie River drainages; northwesterly along said divide to the Continental Divide; northwesterly along said divide to the southern boundary of the Wind River Reservation; easterly along said boundary to U.S. Highway 287.
- **Area 66. Lander.** Beginning where U.S. Highway 287 crosses the south boundary of the Wind River Reservation at the North Popo Agie River; easterly along said boundary to Wyoming Highway 135; southerly along said highway to U.S. Highway 287; northwesterly along said highway to the south boundary of the Wind River Reservation.
- **Area 67. Sand Draw.** Beginning where U.S. Highway 20-26 crosses the east boundary of the Wind River Reservation; easterly along said highway to the Castle Gardens Road (Fremont County Road 507); southerly along said road to Wyoming Highway 136 (Gas Hills Road); southeasterly along said road to the Ore Road (Fremont County Road 5); southerly along said road to Beaver Rim; westerly and southerly along said rim to Wyoming Highway 135; northerly along said highway to the Wind River Reservation boundary; easterly and northerly along said boundary to U.S. Highway 20-26.
- **Area 68. Split Rock.** Beginning at the junction of U.S. Highway 287 and the Ore Road (Fremont County Road 5); northerly along said road to Beaver Rim; northeasterly along said rim to the divide between Deer Creek and Dry Creek; northeasterly along said divide to the Dry Creek Road (Natrona

County Road 321); southeasterly along said road to Wyoming Highway 220; southwesterly along said highway to U.S. Highway 287; southerly along said highway to Coal Creek; southwesterly up said creek to Whiskey Peak and the divide along Green Mountain; northwesterly along said divide to Crooks Gap and the Crooks Gap Road (Fremont County Road 318); northerly along said road to U.S. Highway 287.

- **Area 69. South Rattlesnake.** Beginning where the Dry Creek Road (Natrona County Road 321) intersects Wyoming Highway 220; northwesterly along said road to the Gas Hills Road (Natrona County Road 212); northeasterly along said road to the divide along the Rattlesnake Mountain range; easterly and southerly along said divide to Wyoming Highway 220 at the top of Alcova Hill; westerly along said highway to the Dry Creek Road (Natrona County Road 321).
- **Area 70. Kendrick.** Beginning at the crossing of the North Platte River by U.S. Highway 20-26 in the city of Casper; southwesterly up said river to the Kortes Road (Natrona County Road 407) below Alcova Dam; northerly along said road to Wyoming Highway 220; westerly along said highway to the divide along the Rattlesnake Mountain range at the top of Alcova Hill; northerly along said divide to the Oregon Trail Road (Natrona County Road 319) at the top of Ryan Hill (Prospect Hill); northeasterly along said road to the Kendrick Canal at the Iron Creek Oil Field; northerly along said canal to U.S. Highway 20-26; easterly along said highway to the North Platte River.
- **Area 71. East Poison Spider.** Beginning where U.S. Highway 20-26 crosses the Kendrick Canal; southerly along said canal to the Poison Spider Road (Natrona County Road 201); westerly along said road to the Oil Camp Road (Natrona County Road 210); northwesterly along said road to U.S. Highway 20-26 at the town of Powder River; southeasterly along said highway to the Kendrick Canal.
- Area 72. West Poison Spider. Beginning at the intersection of the Gas Hills Road (Natrona County Road 212) and U.S. Highway 20-26 at the town of Waltman; easterly along said highway to the Oil Camp Road (Natrona County Road 210) at the town of Powder River; southeasterly along said road to the Poison Spider Road (Natrona County Road 201); easterly along said road to the Kendrick Canal; southerly along said canal to the Iron Creek Oil Field and the Oregon Trail Road(Natrona County Road 319); southwesterly along said road to the divide along the Rattlesnake Mountain range at the top of Ryan Hill (Prospect Hill); northerly and westerly along said divide to the Gas Hills Road (Natrona County Road 212); northeasterly along said road to the town of Waltman and U.S. Highway 20-26.
- Area 73. North Natrona. Beginning at the intersection of Interstate Highway 25 and U.S. Highway 20-26 in the city of Casper; westerly along U.S. Highway 20-26 to Natrona County Road 104 at Waltman; northerly along said road to Natrona County Road 103; northwesterly along said road to Natrona County Road 102; northerly along said road to Natrona County Road 101; northeasterly along said road to Badwater Creek; northeasterly along said creek to the divide between Badwater Creek, Deep Creek, and Buffalo Creek; northeasterly along said divide to the divide between the Middle Fork and North Fork of Buffalo Creek; easterly along said divide to the North Fork of Buffalo Creek; northeasterly along said creek to Natrona County Road 109; northeasterly along said road to Washakie County Road 6215; northeasterly along said road to the 33-Mile Road (Natrona County Road 110) at Kidd Flat; southeasterly along said road to Natrona County Road 113; easterly along said road to Natrona County Road 114; northeasterly along said road to Natrona County Road 115; easterly along said road to Wyoming Highway 387; easterly along said highway to Wyoming Highway 259 in the town of Midwest; southerly along said highway to Interstate Highway 25; southerly along said highway to U.S. Highway 20-26 in the city of Casper.
- Area 74. Deer Creek. Beginning where the Castle Gardens Road (Fremont County Road 507) intersects U.S. Highway 20-26; easterly along said highway to the town of Waltman and the Gas Hills Road (Natrona County Road 212); southwesterly along said road to the Dry Creek Road (Natrona County Road 321); southeasterly along said road to the divide between Deer Creek and Dry Creek; southwesterly along said divide to Beaver Rim; southwesterly along said rim to the Ore Road; northerly along said road to Wyoming Highway 136 (Gas Hills Road); westerly along said road to the Castle Gardens Road (Fremont County Road 507); northerly along said road to U.S. Highway 20-26.

Area 75. Badwater. Beginning at the town of Shoshoni and U.S. Highway 20-26; westerly along said highway to the east shoreline of Boysen Reservoir; northerly along said shoreline to Boysen Dam and the Wind River; northerly down said river to Gold Creek (excluding Indian tribal trust lands immediately north of U.S. Highway 20-26 near Boysen Reservoir and northeast of Boysen Dam); easterly up Gold Creek to the divide between Buffalo Creek and Badwater Creek on Copper Mountain; easterly along said divide to the divide between Badwater Creek and the Kirby-Nowater-Nowood Creek drainages; northeasterly then southeasterly along said divide to Cottonwood Pass and the divide between Nowood Creek and Badwater Creek; easterly along said divide to the Devil's Slide Road; easterly along said road to Sioux Pass and the Oakie Trail (Natrona County Road 101); easterly along said trail to the Big Horn Trail; easterly along said trail to the divide between Badwater Creek, Deep Creek, and the Middle Fork of Buffalo Creek; southwesterly down Badwater Creek to Natrona County Road 101; southwesterly along said road to Natrona County Road 103; southeasterly along said road to Natrona County Road 104; southerly along said road to the town of Waltman and U.S. Highway 20-26; westerly along said highway to the town of Shoshoni.

Area 76. Copper Mountain. Beginning where Gold Creek intersects the east boundary of the Wind River Reservation; northerly and westerly along said boundary to the Big Horn River; northerly down said river to Walters Draw; easterly up said draw to the divide between Nowater Creek and Kirby Creek; easterly along said divide to the Murphy Dome-Mud Creek Road (Bureau of Land-ManagementB.L.M. Road 1409); northeasterly along said road to the Nowater Stock Drive Road (Bureau of Land ManagementB.L.M. Road 1404); easterly along said road to the divide between the Nowood River and Nowater Creek; southerly along said divide to Hawks Butte and the divide between the Nowood River/Nowater Creek/Kirby Creek and Badwater Creek; westerly along said divide to the divide between Badwater Creek and Buffalo Creek on Copper Mountain; westerly along said divide to the head of Gold Creek; westerly down said creek to the east boundary of the Wind River Reservation.

**Area 77. Fifteen Mile Creek.** Beginning at the town of Meeteetse; easterly down the Greybull River to the Big Horn River; southerly up said river to Wyoming Highway 432; westerly along said highway to its junction with Wyoming Highway 431 and U.S. Highway 20; westerly along Wyoming Highway 431 to U.S. Highway 120; northwesterly along U.S. Highway 120 to the town of Meeteetse.

**Area 78. McCullough Peaks.** Beginning at the junction of U.S. Highway 120 and U.S. Highway 14-16-20 in the town of Cody; northerly along U.S. Highway 120 to the Shoshone River; easterly down said river to the Bighorn River; southerly up said river to the Greybull River; westerly up said river to Bighorn County Road 8; northerly up said road to Wyoming Highway 30; northerly up said highway to U.S. Highway 14-16-20; westerly along said highway to U.S. Highway 120.

**Area 79. Big Horn.** Beginning on the Big Horn River where it crosses the Wyoming-Montana state line; easterly along said line to the Bighorn National Forest boundary; southerly and easterly along said boundary to U.S. Highway 16; westerly along said highway to the Nowood River near the town of Ten Sleep; northwesterly down said river to the Big Horn River at the town of Manderson; northerly down said river to the Wyoming-Montana state line.

**Area 80. Badger Basin.** Beginning where the Big Horn River crosses the Wyoming-Montana state line; southerly up said river to the Shoshone River; westerly up said river to the North Fork of the Shoshone River; westerly up said river to the Shoshone National Forest boundary; easterly then northerly along said boundary to Wyoming Highway 296 (Sunlight Road); northerly along said highway to U.S. Highway 212; easterly along said highway to the Wyoming-Montana state line; east along said line to the Big Horn River.

**Area 81. South Fork.** Beginning where the South Fork of Dry Creek crosses Wyoming Highway 120 at the Halfway House historical marker; southwesterly up said creek to the divide between Meeteetse Creek and Sage Creek; westerly along said divide to the divide between the Greybull River and

the South Fork of the Shoshone River; westerly then southwesterly along said divide to the divide between Boulder Creek and Needle Creek; westerly along said divide to the divide between Boulder Creek and the South Fork of the Shoshone River; northerly along said divide to the head of Aspen Creek; northwesterly down said creek to the South Fork of the Shoshone River; northeasterly down said river to the Shoshone National Forest boundary; northerly along said boundary to the North Fork of the Shoshone River; easterly down said river to the Shoshone River; easterly along said river to Wyoming Highway 120; southerly along said highway to U.S. Highway 14-16-20; easterly along said highway to Dry Creek; southwesterly up said creek to the South Fork of Dry Creek; southwesterly up said creek to Wyoming Highway 120 and the Halfway House historical marker.

Area 82. North Greybull River. Beginning where the South Fork of Dry Creek crosses Wyoming Highway 120 at the Halfway House historical marker; northeasterly down said creek to Dry Creek; northeasterly down said creek to U.S. Highway 14-16-20; easterly along said highway to the Wyoming Highway 30 (Burlington Road); southerly along said road to Big Horn County Road 8; southerly along said road to the Greybull River; westerly then southerly along said river to the divide between the Greybull River and the Wind River; northwesterly along said divide to the divide between the Greybull River and the South Fork of the Shoshone River; northerly then easterly along said divide to the divide between Meeteetse Creek and Sage Creek; easterly along said divide to the South Fork of Dry Creek; northeasterly down said creek to Wyoming Highway 120 at the Halfway House historical marker.

Area 83. Owl Creek. Beginning at the junction of Wyoming Highway 120 and Wyoming Highway 431, easterly along Wyoming Highway 431 to the junction with Wyoming Highway 432; easterly along said highway to the Big Horn River; southerly up said river to the Wind River Reservation boundary, westerly, then northerly, then westerly along said boundary to the divide between Owl Creek and the South Fork of the Wood River; northeasterly along said divide to the divide between Cottonwood Creek and Gooseberry Creek; northeasterly along said divide to the divide between Gooseberry Creek and Grass Creek; easterly along said divide to Wyoming Highway 120, southeasterly along said highway to the junction of Wyoming Highway 120 and Wyoming Highway 431; in addition, all non-Indian fee title lands You are Hot Springs County within the exterior boundaries of the Wind River Reservation are included.

**Area 84. Wind River.** All of the drainage of the Wind River west of the western boundary of the Wind River Reservation including areas of the Spence and Moriarity Wildlife Management Area east of the East Fork of the Wind River.

Area 85. Gros Ventre. Beginning where Flat Creek crosses the National Elk Refuge boundary; northerly along said boundary to the Grand Teton National Park boundary; northerly along said boundary to U.S. Highway 26-287; easterly along said highway to the Continental Divide at Togwotee Pass; southerly along said divide to the Union Pass Road (U.S.F.S. Road 600); southwesterly along said road to the Darwin Ranch Road (U.S.F.S. Road 620); westerly along said road to the divide between the Green River and the Gros Ventre River; southwesterly along said divide to the divide between Flat Creek and the Hoback River at Hodges Peak; westerly along said divide to the divide between Flat Creek and the Hoback River; westerly along said divide to Flat Creek; northerly down said creek to the National Elk Refuge boundary.

Area 86. Hoback. All of the drainage of the Hoback River.

Area 87. Pinedale. Beginning where the East Green River Road (Sublette County Road 23-110) intersects Wyoming Highway 351; northerly along said road to U.S. Highway 191 at Cora Junction; westerly then northerly along said highway to the divide between the Hoback River and the Green River (Hoback Rim); northerly along said divide to the divide between the Hoback River and the Gros Ventre River at Hodges Peak; northeasterly along said divide to the Darwin Ranch Road (U.S.F.S. Road 620); easterly along said road to the Union Pass Road (U.S.F.S. Road 600); northeasterly along said road to the Continental Divide at Union Pass; southerly along said divide to the Middle Fork of Boulder Creek; southwesterly down said creek to Boulder Creek; westerly down said creek to the New Fork River;

southwesterly down said river to Wyoming Highway 351; westerly along said highway to the East Green River Road (Sublette County Road 23-110).

- Area 88. Beaver. Beginning where the East Green River Road (Sublette County Road 23-110) intersects Wyoming Highway 351; westerly along said highway to the Green River; northerly up said river to Cottonwood Creek; westerly up said creek to South Cottonwood Creek; westerly up said creek to the South Fork of South Cottonwood Creek; westerly up said creek to the divide between the Green River and the Greys River; northerly along said divide to the Hoback Rim; easterly along said rim to U.S. Highway 191; southerly along said highway to the East Green River Road (Sublette County Road 23-110) at the Cora Junction; southerly along said road to Wyoming Highway 351.
- **Area 89. Piney.** Beginning where LaBarge Creek enters the Green River; westerly up said creek to the Greys River Road; northerly up said road to the divide between the Green River and the Greys River; northerly along said divide to the South Fork of South Cottonwood Creek; easterly down said creek to the South Fork of Cottonwood Creek; easterly down said creek to Cottonwood Creek; easterly down said creek to the Green River; southerly down said river to LaBarge Creek.
- Area 90. Yellow Point. Beginning where the County Line Road (Sweetwater County Road 52) crosses the Green River; northerly up said river to Wyoming Highway 351; easterly along said highway to the New Fork River; northeasterly up said river to Boulder Creek; easterly up said creek to the Middle Fork of Boulder Creek; northeasterly up said creek to the Continental Divide; southerly along said divide to the Big Sandy River; southerly down said river to the Big Sandy Reservoir Road (Sweetwater County Road 28); westerly along said road to U.S. Highway 191; southerly along said highway to the Eighteen Mile Road (Sweetwater County Road 49); westerly then southerly along said road to the County Line Road (Sweetwater County Road 52); southerly along said road to the Green River.
- **Area 91. Dry Sandy.** Beginning at the town of Farson and U.S. Highway 191; northerly along said highway to the Big Sandy Reservoir Road (Sweetwater County Road 28); easterly along said road to the Big Sandy River at the Big Sandy Reservoir Dam; northerly up said river to the Continental Divide; southeasterly along said divide to Mt. Nystrom; easterly from Mt. Nystrom to Sweetwater Gap and the headwaters of the Sweetwater River; southerly down said river to Wyoming Highway 28; southwesterly along said highway to the town of Farson.
- Area 92. Steamboat. Beginning at the junction of Interstate Highway 80 and U.S. Highway 191 in the city of Rock Springs; northerly along U.S. Highway 191 to U.S. Highway 28; northeasterly along U.S. Highway 28 to the Oregon Buttes Road (Sweetwater County Road 74); southerly along said road to the Bar X Road (Sweetwater County Road 21); easterly along said road to the Nine Mile Road (Sweetwater County Road 15) at the Bar X Ranch; southerly along said road to Wyoming Highway 377; southerly along said highway to Point of Rocks and Interstate Highway 80; westerly along said highway to U.S. Highway 191.
- **Area 93. West Green River.** Beginning where the Green River crosses Interstate Highway 80; westerly along said highway to U.S. Highway 30; northwesterly along said highway to the town of Kemmerer and Ham's Fork Creek; northerly up said creek to Commissary Ridge; northerly along said ridge to the head of LaBarge Creek; southeasterly down said creek to the Green River; southeasterly down said river to Interstate Highway 80.
- **Area 94. Carter Lease.** Beginning at the junction of Interstate Highway 80 and U.S. Highway 189; northerly along U.S. Highway 189 to U.S. Highway 30; easterly then southerly along said highway to Interstate Highway 80; westerly along said highway to U.S. Highway 189.
- **Area 95. Cedar Mountain.** Beginning where the Flaming Gorge Reservoir crosses the Wyoming-Utah state line; west along said line to the Hoop Lake-Hole-in-the-Rock Road (Uinta County Road 295); northerly along said road to Wyoming Highway 414 at the town of Lone Tree; northerly along

said highway to Interstate Highway 80; easterly along said highway to the Green River; southerly down said river to Flaming Gorge Reservoir; southerly along the east shore of Flaming Gorge Reservoir to the Wyoming-Utah state line.

- **Area 96. West Farson.** Beginning where the Green River crosses Interstate Highway 80; northerly up said river to the CCC Bridge and the County Line Road (Sweetwater County Road 52); northerly along said road to the Eighteen Mile Road (Sweetwater County Road 49); northerly then easterly along said road to U.S. Highway 191; southerly along said highway to Interstate Highway 80; westerly along said highway to the Green River.
- **Area 97. Boysen.** All lands within the Bureau of Reclamation's Riverton and Boysen Unit boundaries and those lands within Boysen State Park south of Cottonwood Creek and west of Boysen Reservoir and those lands within Boysen State Park south of U.S. Highway 20-26.
- **Area 98.** Sage. Beginning at the town of Kemmerer and U.S. Highway 30; westerly along said highway to Wyoming Highway 89 at Sage Junction; southwesterly along said highway to the Wyoming-Utah state line; northerly along said line to the Wyoming-Idaho state line; northerly along said line to the divide between the Salt River and Bear River; easterly along said divide to the divide between the Salt River and Smith's Fork; northeasterly along said divide to the divide between the Smith's Fork and Greys River; southeasterly along said divide to Commissary Ridge; southerly along said ridge to the head of the Ham's Fork Creek; southerly down said creek to U.S. Highway 30.
- **Area 99. Uinta.** Beginning where Interstate Highway 80 crosses the Wyoming-Utah state line; easterly along said highway to Wyoming Highway 414; southerly along said highway through the town of Lone Tree to the Hoop Lake-Hole-in-the-Rock Road (Uinta County Road 295); southerly along said road to the Wyoming-Utah state line; westerly then northerly along said line to Interstate Highway 80.
- **Area 100. Bear River Divide.** Beginning where Interstate Highway 80 crosses the Wyoming-Utah state line; northerly along said line to Wyoming Highway 89 west of Sage Junction; easterly along said highway to U.S. Highway 30; easterly along said highway to U.S. Highway 189; southerly along said highway to Interstate Highway 80; westerly along said highway to the Wyoming-Utah state line.
- Area 102. Buffalo. Beginning where Interstate Highway 90 crosses Piney Creek; southerly along said highway to Interstate Highway 25; southerly along said highway to the Trabing Road (Johnson County Road 13); westerly along said road to Wyoming Highway 196; southerly along said highway to the Crazy Woman Canyon Road (Johnson County Road 14); westerly along said road to U.S. Highway 16; westerly along said highway to the divide along the Big Horn Mountain range at Powder River Pass; northerly along said divide to South Piney Creek; northeasterly down said creek to Piney Creek; southeasterly down said creek to Interstate Highway 90.
- Area 103. Dwyer. Beginning at the confluence of the North Platte River and the Laramie River southwest of Ft. Laramie; westerly up the Laramie River to Duck Creek; westerly up said creek to Ashley Creek; northerly up said creek to the Palmer Canyon Road (Albany County Road 721); westerly along said road to its junction with the Cottonwood Park Road (Albany County Road 71); northerly along said road to the North Laramie River; westerly up said river to Bear Creek; northerly up said creek to Friend Creek; northerly up said creek to the divide between Horseshoe Creek and the North Laramie River; northerly along said divide to the divide between Horseshoe Creek and Soldier Creek; northerly along said divide to U.S.F.S. Road 633; northerly and westerly along said road to the town of Esterbrook and the Esterbrook Road (Converse County Road 5); northerly along said road to the Esterbrook Highway (Wyoming Highway 94); northerly along said highway to the North Platte River at Jackalope Warm Springs; easterly and southerly down said river to the Laramie River.

- Area 104. Crow Creek. Beginning in the city of Laramie and the Rogers Canyon Fisher Canyon Road (Albany County Road 17 Laramie County Road 228); northeasterly along said road to Wyoming Highway 211 (Horse Creek Chugwater Road); southeasterly along said highway to Interstate Highway 25; southerly along said highway to Interstate Highway 80; westerly along said highway to the city of Laramie.
- Area 106. Long Creek. Beginning at the junction of U.S. Highway 287 and the Crooks Gap Road (Fremont County Road 318); southerly along said road to the Crooks Mountain Road (Bureau of Land ManagementB.L.M. Road 2409); northwesterly along said road to the northeast branch of the Continental Divide; southwesterly along said divide to the divide between Alkali Creek and the Sweetwater River; northwesterly along said divide to the confluence of Alkali Creek and the Sweetwater River; northeasterly down said river to U.S. Highway 287; northwesterly along said highway to Wyoming Highway 135; northerly along said highway to Beaver Rim; easterly along said rim to the Ore Road (Fremont County Road 5); southerly along said road to U.S. Highway 287.
- **Area 107. Upper Sweetwater.** Beginning where Wyoming Highway 28 crosses the Sweetwater River; northwesterly up said river to the divide between the Sweetwater River and the Popo Agie River drainages; southeasterly along said divide to Granite Peak and the head of Rock Creek; southeasterly down said creek to the Sweetwater River; westerly up said river to the Phelps-Dodge Bridge and the Three Forks-Atlantic City Road (Bureau of Land Management B.L.M. Road 2317); southerly along said road to the Harris Slough Road; southerly along said road to the Continental Divide Road; westerly along said road to the Oregon Buttes Road (Fremont County Road 445); northerly along said road to Wyoming Highway 28; northeasterly along said highway to the Sweetwater River.
- Area 108. Bridger Pass. Beginning where Wyoming Highway 71 crosses Five Mile Ridge south of the city of Rawlins; southerly along said highway to the Sage Creek Road (Carbon County Road 401); southerly along said road to the McCarty Canyon Road (Carbon County Road 503); southwesterly along said road to the Miller Hill Road (Bureau of Land Management B.L.M. Road 3328); northwesterly along said road to the Muddy Creek Road (Bureau of Land Management B.L.M. Road 3306); westerly along said road to Muddy Creek; westerly down said creek to the Sulphur Springs Ranch Road crossing; northeasterly from said crossing along the Atlantic Rim and Five Mile Ridge to Wyoming Highway 71.
- **Area 109. Beckton.** Beginning where Interstate Highway 90 crosses the Wyoming-Montana state line; southerly along said highway to Piney Creek; northwesterly up said creek to South Piney Creek; westerly up said creek to the Bighorn National Forest boundary; northwesterly along said boundary to the Wyoming-Montana state line; easterly along said line to Interstate Highway 90.
- **Area 110. South Greybull River.** All of the drainage of the Greybull River south of the Greybull River and west of Wyoming Highway 120; all of the drainage of Gooseberry Creek west of Wyoming Highway 120.
- **Area 111. Chalk Bluffs.** Beginning at the junction of Interstate Highway 80 and the Wyoming-Nebraska state line; southerly along said line to where the Wyoming-Nebraska-Colorado state lines intersect; westerly along the Wyoming-Colorado state line to Interstate Highway 25; northerly along said highway to Interstate Highway 80; easterly along said highway to the Wyoming-Nebraska state line.
- Area 112. Pine Mountain. Beginning where Wyoming Highway 430 crosses the Wyoming-Colorado state line; west along said line to Flaming Gorge Reservoir; northerly along the east shore of said reservoir to Sage Creek; easterly up said creek to Sage Creek Road (Sweetwater County Road 36); easterly along said road to Ramsey Ranch Road (Sweetwater County Road 34); southerly along said road to U.S. Highway 191; easterly along said highway to Ramsey Ranch Road (Sweetwater County Road 34); easterly along said road to Clay Basin Pipeline Road (Sweetwater County Road 71); northeasterly along said road to Aspen Mountain Road (Sweetwater County Road 27); northerly along said road to Mud Springs Road (Sweetwater County Road 32); northeasterly along said road to Wyoming Highway 430; southerly along said highway to the Wyoming-Colorado state line.

**Area 113. Salt Creek.** Beginning at the junction of Wyoming Highway 192 and Wyoming Highway 387; southwesterly along Wyoming Highway 387 to Interstate Highway 25; northwesterly along said highway to Wyoming Highway 192; easterly and southerly along said highway to Wyoming Highway 387.

Area 114. Nowater. Beginning at the confluence of Walters Draw and the Bighorn River; northerly down said river to the Nowood River; southeasterly up said river to U.S. Highway 16; westerly along said highway to the Blue Bank Road (Bureau of Land ManagementB.L.M. Road 1411); southerly along said road to the Nowater Stock Drive Road (Bureau of Land ManagementB.L.M. Road 1404); westerly along said road to the Murphy Dome-Mud Creek Road (Bureau of Land ManagementB.L.M. Road 1409); southwesterly along said road to the divide between Nowater Creek and Kirby Creek; westerly along said divide to the head of Walters Draw; westerly down said draw to the Bighorn River.

Area 115. Upper Nowood. Beginning at the junction of the Blue Bank Road and U.S. Highway 16; easterly along said highway to the Canyon Creek Road (U.S.F.S. Road 25); southerly along said road to the Gold Mine Road (U.S.F.S. Road 452); southerly along said road to the Hazelton Road (Johnson County Road 3); southerly along said road to Washakie County Road 6215 at Kidd Flat; southwesterly along said road to the Big Horn Mountain Road (Natrona County Road 109); southwesterly along said road to the North Fork of Buffalo Creek; southwesterly along said creek to the divide between the Middle Fork and North Fork of Buffalo Creek; westerly along said divide to the divide between Badwater Creek, Deep Creek, and Buffalo Creek; southwesterly along said divide to the Big Horn Trail; westerly along said trail to the Oakie Road (Natrona County Road 101); westerly along said road to Sioux Pass and the divide between the Nowood River and Badwater Creek; westerly then northerly along said divide to Hawks Butte and the divide between the Nowood River and Nowater Creek; northerly along said divide to the Nowater Stock Drive Road (Bureau of Land Management B.L.M. Road 1404); northeasterly along said road to U.S. Highway 16.

**Area 117. Crowheart Butte**. All non-Indian owned fee title lands within the exterior boundaries of the Wind River Reservation; excluding Antelope Hunt Area 97, those areas of the Spence and Moriarity Wildlife Management Area that lie east of the East Fork of the Wind River, and those lands within Hot Springs County.

Section 7. Savings Clause. If any provision of this regulation shall be held to be illegal or unconstitutional, such a ruling shall not affect other provisions of this regulation which can be given effect-without the illegal or unconstitutional provision; and, to this end, the provisions of this regulation shall be severable.

By:				
Dy.				
	Mika Haalu	<u> Richard Klou</u>	da Presiden	t
	Wilke Heary I	aichai a 1810a	ua, i residen	·L

WYOMING GAME AND FISH COMMISSION

Dated: April 25, 201322, 2014

## WYOMING GAME AND FISH COMMISSION

### CHAPTER 6

### **DEER HUNTING SEASONS**

Section 1. Authority. This regulation is promulgated by authority of W.S.  $\S 23-1-302$ ,  $\S 23-1-703$  and  $\S 23-2-104$ .

# Section 2. Regular Hunting Seasons.

Hunt areas, season dates and limitations.

Hunt		Dates o	f Seasons			
Area	Type	Opens	Closes	Quota	License	Limitations
1		Nov. 1	Nov. 21		General	Antlered deer off private land; any deer on private land
1, 2, 3	8	Nov. 1	Nov. 21	1200	Limited quota	Doe or fawn white-tailed deer valid on private land
2	6	Nov. I	Nov. 21	50	Limited quota	Doe or fawn valid on private land
2		Nov. I	Nov. 21		General	Antlered deer off private land; any deer on private land
3		Nov. 1	Nov. 21		General	Antlered deer off private land; any deer on private land
4		Nov. 1	Nov. 20		General	Antlered deer off private land; any deer on private land except the lands of the State of Wyoming's Ranch A property shall be closed
4	6	Nov. I	Nov. 20	150	Limited quota	Doe or fawn valid on private land
5		Nov. I	Nov. 20		General	Antlered deer off private land; any deer on private land
5	6	Nov. 1	Nov. 20	25	Limited quota	Doe or fawn
6		Nov. 1	Nov. 20		General	Antlered deer off private land; any deer on private land
6, 9	6	Nov. 1	Nov. 20	10	Limited quota	Doe or fawn valid east of U.S. Highway 85
7	W	Oct. 1	Oct. 15		General	Antlered mule deer or any white-tailed deer
8		Oct. 1	Oct. 15		General	Antlered mule deer or any white-tailed deer
9		Oct. 1	Oct. 15		General	Antlered mule deer or any white-tailed deer

Hunt		Dates o	f Seasons			W The state of the
Area	Туре	Opens	Closes	Quota	License	Limitations
10		Oct. 1	Oct. 7		General	Antlered mule deer three (3) points or more on either antler or any white-tailed deer
10, 11, 12, 13, 14	3	Oct. 1	Nov. 30	400	Limited quota	Any white-tailed deer
10, 11, 12, 13, 14	8	Oct. 1	Nov. 30	300	Limited quota	Doe or fawn white-tailed deer
11		Oct. 1	Oct. 15		General	Antlered mule deer or any white-tailed deer
12		Oct. 1	Oct. 15		General	Antlered mule deer or any white-tailed deer
12		Oct. 16	Nov. 30		General	Any white-tailed deer
12	6	Oct. I	Nov. 30	50	Limited quota	Doe or fawn
13		Oct. I	Oct. 15		General	Antlered mule deer or any white-tailed deer
13		Oct. 16	Nov. 30		General	Any white-tailed deer
14		Oct. 1	Oct. 15		General	Antlered mule deer or any white-tailed deer
14		Oct. 16	Nov. 30		General	Any white-tailed deer
15		Oct. 1	Oct. 14		General	Antlered mule deer or any white-tailed deer
15	3	Nov. 1	Nov. 30	275	Limited quota	Any white-tailed deer
15	3	Dec. 1	Dec. 31			Unused Area 15 Type 3 licenses valid for antlerless white-tailed deer
15	6	Oct. 1	Dec. 31	350	Limited quota	Doe or fawn
15	8	Oct. 1	Dec. 31	250	Limited quota	Doe or fawn white-tailed deer
17		Oct. 1	Oct. 20		General	Antlered mule deer or any white-tailed deer
17		Nov. 1	Nov. 30		General	Any white-tailed deer
17	8	Oct. 1	Nov. 30	200	Limited quota	Doe or fawn white-tailed deer
18		Oct. 1	Oct. 20		General	Antlered mule deer or any white-tailed deer
18	8	Oct. 1	Nov. 30	50	Limited quota	Doe or fawn white-tailed deer valid on private land
19		Oct. 1	Oct. 20		General	Antlered mule deer or any white-tailed deer
19		Nov. 1	Nov. 15		General	Any white-tailed deer
19, 20	6	Oct. 1	Oct. 20	25	Limited quota	Doe or fawn valid on private land
20		Oct. 1	Oct. 20		General	Antlered mule deer or any white-tailed deer
20		Nov. 1	Nov. 15		General	Any white-tailed deer
21		Oct. 1	Oct. 15		General	Antlered mule deer or any white-tailed deer

Hunt		Dates o	f Seasons			
Area	Type	Opens	Closes	Quota	License	Limitations
22	1	Oct. 1	Oct. 14	400	Limited quota	Antlered mule deer or any white-tailed deer
22	3	Oct. I	Nov. 30	50	Limited quota	Any white-tailed deer
22	8	Oct. 1	Nov. 30	25	Limited quota	Doe or fawn white-tailed deer
23		Oct. 1	Oct. 14		General	Antlered deer off private land, any deer on private land
23		Nov. I	Nov. 30		General	Any white-tailed deer
23, 26	3	Nov. 1	Nov. 30	100	Limited quota	Any white-tailed deer
23, 26	6	Oct. I	Dec. 15	1700	Limited quota	Doe or fawn valid on private land
24		Oct. 15	Oct. 31		General	Antlered deer off private land, any deer on private land
24		Nov. I	Nov. 30		General	Any white-tailed deer
24	Ш	Dec. 1	Dec. 15		General	Antierless white-tailed deer
24	3	Nov. 1	Nov. 30	150	Limited quota	Any white-tailed deer
24	6	Sep. 1	Dec. 15	400	Limited quota	Doe or fawn valid on private land
24	8	Sep. 1	Dec. 15	Unlimited	Limited quota	Doe or fawn white-tailed deer
25		Oct. 15	Oct. 31		General	Antlered mule deer or any white-tailed deer
26		Oct. 1	Oct. 14		General	Antlered deer off private land, any deer on private land
26		Nov. I	Nov. 30		General	Any white-tailed deer
27	i	Oct. 15	Oct. 31		General	Any deer
27	1	Nov. 1	Nov. 30	İ	General	Any white-tailed deer
27		Dec. 1	Dec. 15		General	Antlerless white-tailed deer
27	8	Sep. 1	Sep. 30	1200	Limited quota	Doe or fawn white-tailed deer valid on private land
27	8	Oct. 15	Dec. 15			Unused Area 27 Type 8 licenses valid in the entire area
28		Oct. 15	Oct. 31		General	Antlered mule deer or any white-tailed deer
29		Oct. 1	Oct. 14		General	Antlered deer off private land, any deer on private land
29		Nov. 1	Nov. 15		General	Any white-tailed deer
29		Nov. 16	Dec. 15		General	Antlerless white-tailed deer
29	8	Sep. I	Sep. 30	700	Limited quota	Doe or fawn white-tailed deer valid on private land north of Crazy Woman Creek
29	8	Oct. 1	Dec. 15			Unused Area 29 Type 8 licenses valid in the entire area

Hunt		Dates o	f Seasons			
Area	Туре	Opens	Closes	Quota	License	Limitations
30		Oct. 15	Oct. 31		General	Any deer
30		Nov. 1	Nov. 30		General	Any white-tailed deer
30		Dec. 1	Dec. 15		General	Antierless white-tailed deer
30	8	Sep. 1	Sep. 30	500	Limited quota	Doe or fawn white-tailed deer valid on private land
30	8	Oct. 15	Dec. 15			Unused Area 30 Type 8 licenses valid in the entire area
31		Oct. 1	Oct. 10		General	Antlered deer
32		Oct. 15	Oct. 31		General	Any deer
32		Nov. 1	Nov. 15		General	Any white-tailed deer
32, 163	8	Oct. 15	Nov. 15	50	Limited quota	Doe or fawn white-tailed deer
33		Oct. 15	Oct. 31		General	Any deer
33		Nov. 1	Nov. 15		General	Any white-tailed deer
33		Nov. 16	Dec. 15		General	Antlerless white-tailed deer
33	6	Oct. 15	Dec. 15	50	Limited quota	Doe or fawn valid on private land
33	8	Sep. 1	Sep. 30	500	Limited quota	Doe or fawn white-tailed deer valid on private land
33	8	Oct. 15	Dec. 15			Unused Area 33 Type 8 licenses valid in the entire area
34	1	Oct. 15	Oct. 31	150	Limited quota	Antlered deer
34	3	Oct. 15	Nov. 30	35	Limited quota	Any white-tailed deer
34	8	Oct. 15	Nov. 30	50	Limited quota	Doe or fawn white-tailed deer
35		Oct. 15	Oct. 31		General	Any deer
36		Oct. 15	Oct. 22		General	Antlered mule deer three (3) points or more on either antler or any white-tailed deer
36	8	Oct. 15	Oct. 22	25	Limited quota	Doe or fawn white-tailed deer
37	1	Oct. 15	Oct. 31	150	Limited quota	Any deer
37	3	Nov. I	Nov. 30	15	Limited quota	Any white-tailed deer
37	6	Sep. 15	Nov. 15	25	Limited quota	Doe or fawn valid on or within one-half (1/2) mile of irrigated land
39		Oct. 15	Oct. 25		General	Antlered deer
40		Oct. 15	Oct. 31		General	Antlered deer valid on national forest; any deer off national forest
40	6	Oct. 15	Oct. 31	50	Limited quota	Doe or fawn valid on private land
40	8	Oct. 15	Nov. 30	50	Limited quota	Doe or fawn white-tailed deer
41		Oct. 15	Oct. 24		General	Any deer
41	3	Nov. 1	Nov. 30	50	Limited quota	Any white-tailed deer
41	6	Oct. 1	Oct. 31	50	Limited quota	Doe or fawn valid on or within one-half (1/2) mile of irrigated land
41, 47	8	Oct. 1	Nov. 30	100	Limited quota	Doe or fawn white-tailed deer
46		Oct. 15	Oct. 24		General	Antiered deer

Hunt		Dates o	f Seasons			
Area	Туре	Opens	Closes	Quota	License	Limitations
47		Oct. 15	Oct. 24		General	Any deer
47, 51	3 :	Oct. 15	Nov. 30	50	Limited quota	Any white-tailed deer
50		Oct. 15	Oct. 24		General	Antiered deer
51		Oct. 15	Oct. 24		General	Any deer
51	6	Oct. 1	Nov. 30	50	Limited quota	Doe or fawn valid within one (1) mile of Shell Creek
51	8	Oct. 1	Nov. 30	50	Limited quota	Doe or fawn white-tailed deer
52		Oct. 15	Oct. 24	31	General	Any deer
53		Oct. 15	Oct. 31		General	Antlered deer
59	[7]	Oct. 15	Oct. 25		General	Antlered mule deer or any white-tailed deer
59, 60, 62, 63, 64	3	Nov. 1	Nov. 30	150	Limited quota	Any white-tailed deer; all lands within Curt Gowdy State Park, archery only; the
_		_				Wyoming Game and Fish Commission's Tom Thorne/Beth Williams Wildlife Research Center at Sybille south of Wyoming Highway 34 shall be closed
59, 60, 62, 63, 64	3	Dec. 1	Dec. 31			Unused Area 59, 60, 62, 63, 64 Type 3 licenses valid for doe or fawn white-tailed deer in Area 63 and Area 64
59, 60, 62, 63, 64	8	Nov. 1	Dec. 31	125	Limited quota	Doe or fawn white-tailed deer; all lands within Curt Gowdy State Park, archery only; the Wyoming Game and Fish Commission's Tom Thorne/Beth Williams Wildlife Research Center at Sybille south of Wyoming Highway 34 shall be closed

Hunt		Dates o	f Seasons			
Area	Type	Opens	Closes	Quota	License	Limitations
60	1	Oct. 20	Nov. 5	100	Limited quota	Antlered deer on national forest, any deer valid off national forest; all lands within Curt Gowdy State Park, archery only
60	2	Oct. 20	Nov. 5	150	Limited quota	Any deer valid off national forest; all lands within Curt Gowdy State Park, archery only
60		Nov. 6	Nov. 30			Unused Area 60 Type I and Type 2 licenses valid for doe or fawn white-tailed deer valid off national forest; all lands within Curt Gowdy State Park, archery only
60	6	Oct. 20	Nov. 30	50	Limited quota	Doe or fawn; all lands within Curt Gowdy State Park, archery only
61		Oct. 1	Oct. 7		General	Antlered mule deer three (3) points or more on either antler or any white-tailed deer
62		Oct. 15	Oct. 25		General	Antlered mule deer or any white-tailed deer
62, 63, 64	6	Oct. 15	Oct. 31	100	Limited quota	Doe or fawn valid on private land
62, 63, 64	6	Nov. I	Dec. 31			Unused Area 62, 63, 64 Type 6 licenses valid for doe or fawn white-tailed deer
63		Oct. 15	Oct. 25		General	Antlered mule deer or any white-tailed deer, except the Wyoming Game and Fish Commission's Tom Thorne/Beth Williams Wildlife Research Center at Sybille shall be closed
64		Oct. 15	Oct. 25		General	Antlered mule deer or any white-tailed deer except the Wyoming Game and Fish Commission's Tom Thorne/Beth Williams Wildlife Habitat Management Area and the Laramie Peak Wildlife Habitat Management Area north of the Tunnel Road (Albany County Road 727) shall be closed
64	2	Oct. 15	Oct. 25	100	Limited quota	Antiered mule deer or any

Hunt		Dates o	f Seasons			
Area	Type	Opens	Closes	Quota	License	Limitations
65		Oct. 15	Oct. 21		General	Antlered mule deer or any white-tailed deer
65, 66, 88, 89	3	Oct. 15	Nov. 30	300	Limited quota	Any white-tailed deer
65, 66, 88, 89	8	Oct. 15	Nov. 30	400	Limited quota	Doe or fawn white-tailed deer
66		Oct. 15	Oct. 21		General	Antlered mule deer three (3) points or more on either antler or any white-tailed deer
67						CLOSED
70		Oct. 15	Oct. 21		General	Antlered mule deer three (3) points or more on either antler or any white-tailed deer
70, 74	3	Oct. I	Nov. 30	25	Limited quota	Any white-tailed deer
70	6	Oct. 15	Nov. 30	25	Limited quota	Doe or fawn valid on private land
73		Oct. 15	Oct. 25		General	Antlered mule deer or any white-tailed deer
74		Oct. I	Oct. 7		General	Antlered mule deer three (3) points or more on either antler or any white-tailed deer
75		Oct. 1	Oct. 7	11	General	Antlered mule deer three (3) points or more on either antler or any white-tailed deer
75, 76, 77	3	Oct. I	Nov. 30	25	Limited quota	Any white-tailed deer
76	ĺ	Oct. I	Oct. 7		General	Antlered mule deer three (3) points or more on either antler or any white-tailed deer
77		Oct. 1	Oct. 7		General	Antlered mule deer three (3) points or more on either antler or any white-tailed deer
78	I	Oct. 1	Oct. 14	300	Limited quota	Antlered mule deer or any white-tailed deer
78, 79, 80, 81, 161	3	Oct. 1	Nov. 30	25	Limited quota	Any white-tailed deer
78, 79, 80, 81, 161	8	Sep. 1	Dec. 15	25	Limited quota	Doe or fawn white-tailed deer
79	1	Oct. 1	Oct. 14	300	Limited quota	Antlered mule deer or any white-tailed deer
80, 83	1	Oct. 1	Oct. 14	200	Limited quota	Antlered mule deer or any white-tailed deer
81	1	Oct. 1	Oct. 14	200	Limited quota	Antlered mule deer or any white-tailed deer
82		Oct. 1	Oct. 9		General	Antlered mule deer or any white-tailed deer
82		Oct. 1	Oct. 14		General youth license	Any deer

Hunt		Dates o	f Seasons			
Area	Туре	Opens	Closes	Quota	License	Limitations
84	1 .	Oct. I	Oct. 14	50	Limited quota	Antiered mule deer or any white-tailed deer
87	1	Oct. 15	Oct. 31	25	Limited quota	Antlered deer
88		Oct. 15	Oct. 21		General	Antlered mule deer or any white-tailed deer
88	6	Oct. 15	Nov. 30	25	Limited quota	Doe or fawn valid on private land
89	1	Oct. 15	Oct. 31	75	Limited quota	Antlered deer
90	1	Oct. 1	Oct. 31	50	Limited quota	Any deer
92		Oct. 15	Oct. 22		General	Antlered mule deer three (3) points or more on either antler or any white-tailed deer
92		Oct. 1	Oct. 22		General youth license	Any deer
92, 94, 160	3	Nov. 1	Nov. 20	25	Limited quota	Any white-tailed deer
92, 94, 160	8	Nov. 1	Nov. 20	25	Limited quota	Doe or fawn white-tailed deer
94		Oct. 15	Oct. 22		General	Antlered mule deer three (3) points or more on either antler or any white-tailed deer
94		Oct. 1	Oct. 22		General youth license	Any deer
96		Oct. 15	Oct. 22		General	Antlered mule deer three (3) points or more on either antler or any white-tailed deer
96		Oct. 15	Oct. 26		General youth license	Any deer
97		Oct. 15	Oct. 22		General	Antlered mule deer three (3) points or more on either antler or any white-tailed deer
97		Oct. 15	Oct. 26		General youth license	Any deer
97	3	Nov. 1	Nov. 30	25	Limited quota	Any white-tailed deer
97	8	Nov. I	Nov. 30	25	Limited quota	Doe or fawn white-tailed deer
98		Oct. 15	Oct. 22		General	Antlered mule deer three (3) points or more on either antler or any white-tailed deer, archery or muzzle-loading firearms only
100		Oct. 1	Oct. 5		General	Antlered mule deer or any white-tailed deer
100		Oct. 1	Oct. 7		General youth license	Any deer
101	1	Oct. 15	Oct. 31	50	Limited quota	Antlered deer
102	1	Oct. 15	Oct. 31	300	Limited quota	Any deer

Hunt		Dates o	f Seasons			The state of the s
Area	Type	Opens	Closes	Quota	License	Limitations
105	7%	Oct. 1	Oct. 31		General	Antlered deer valid on national forest
105		Nov. 1	Nov. 5		General	Any deer valid off national forest
105		Nov. 6	Nov. 30		General	Antlerless deer valid off national forest
105	6	Nov. 1	Nov. 30	100	Limited quota	Doe or fawn valid off national forest
105, 106, 109	1	Nov. 1	Nov. 15	50	Limited quota	Antlered deer
106		Oct. 1	Oct. 31		General	Antlered mule deer or any white-tailed deer
110		Oct. 15	Nov. 10		General	Antlered deer
110, 111	8	Oct. 15	Dec. 31	100	Limited quota	Doe or fawn white-tailed deer
111	11	Oct. 15	Nov. 10	İ	General	Antlered deer
111	6	Oct. 15	Nov. 10	25	Limited quota	Doe or fawn valid off national forest
III	7	Oct. 1	Nov. 20	25	Limited quota	Doe or fawn
112		Oct. 15	Nov. 10		General	Antlered deer valid on national forest
112		Nov. 1	Nov. 10		General	Any deer valid off national forest
112, 113	3	Nov. 1	Nov. 30	25	Limited quota	Any white-tailed deer
112, 113	6	Oct. 15	Nov. 10	25	Limited quota	Doe or fawn valid off national forest
I 12, I 13	8	Oct. 15	Dec. 31	100	Limited quota	Doe or fawn white-tailed deer
113		Oct. 15	Nov. 10		General	Antlered deer valid on national forest
113		Nov. 1	Nov. 10		General	Any deer valid off national forest
114	111	Oct. 15	Nov. 10		General	Antlered deer
115	İ	Sep. 10	Oct. 22		General	Antlered deer
116	1	Oct. 15	Oct. 31	75	Limited quota	Any deer
116, 117, 118	3	Nov. 1	Nov. 30	75	Limited quota	Any white-tailed deer
116. 117, 118	8	Sep. 1	Oct. 14	50	Limited quota	Doe or fawn white-tailed deer valid on private land in the Wood River drainage
116, 117, 118	8	Oct. 15	Nov. 30			Unused Area 116, 117, 118 Type 8 licenses valid in the entire area
117	1	Sep. 15	Oct. 15	50	Limited quota	Antlered mule deer or any white-tailed deer
118	1	Oct. 15	Oct. 31	40	Limited quota	Any deer

Hunt		Dates o	f Seasons			
Area	Type	Opens	Closes	Quota	License	Limitations
119	1	Nov. I	Nov. 15	100	Limited quota	Any deer
119, 120	3	Oct. 1	Nov. 30	40	Limited quota	Any white-tailed deer
119	6	Sep. 15	Nov. 15	25	Limited quota	Doe or fawn valid on irrigated land
119, 120	8	Sep. 15	Dec. 15	100	Limited quota	Doe or fawn white-tailed deer
120	1	Nov. I	Nov. 15	50	Limited quota	Any deer
120	6	Sep. 15	Nov. 15	25	Limited quota	Doe or fawn valid on private land
121		Nov. I	Nov. 10	1	General	Any deer
121		Nov. 11	Nov. 30		General	Antlerless deer
121	3	Nov. I	Nov. 30	50	Limited quota	Any white-tailed deer
121	6	Oct. 15	Dec. 31	400	Limited quota	Doe or fawn
122		Nov. I	Nov. 10		General	Any deer
122		Nov. 11	Nov. 30		General	Antlerless deer
122	3	Nov. I	Nov. 30	50	Limited quota	Any white-tailed deer
122	6	Oct. 15	Dec. 31	400	Limited quota	Doe or fawn valid on or within one-half (1/2) mile of irrigated land within the Shoshone River drainage
122	8	Oct. 15	Dec. 31	50	Limited quota	Doe or fawn white-tailed deer
123		Oct. 15	Oct. 31		General	Any deer
123	6	Oct. 15	Dec. 31	50	Limited quota	Doe or fawn valid on private land south of the Shoshone River
124		Nov. 1	Nov. 10		General	Any deer
124	3	Nov. 1	Nov. 30	50	Limited quota	Any white-tailed deer
124	6	Oct. 1	Nov. 30	50	Limited quota	Doe or fawn valid on or within one-half (1/2) mile of irrigated land
124	7	Oct. I	Nov. 30	100	Limited quota	Doe or fawn valid west of Wyoming Highway 30 and Bighorn County Road 8, on or within one-half (1/2) mile of irrigated land
124	8	Oct. 1	Nov. 30	50	Limited quota	Doe or fawn white-tailed deer
125	1	Nov. I	Nov. 15	100	Limited quota	Any deer
127		Oct. 15	Oct. 24		General	Antlered deer off private land, any deer on private land
127	3	Nov. I	Nov. 30	15	Limited quota	Any white-tailed deer
127	6	Sep. 15	Nov. 15	25	Limited quota	Doe or fawn valid on or within one-half (1/2) mile of irrigated land

Hunt		Dates o	f Seasons			
Area	Type	Opens	Closes	Quota	License	Limitations
128	=	Oct. 1	Oct. 15		General	Antlered mule deer or any white-tailed deer
128	1	Nov. 1	Nov. 20	50	Limited quota	Any deer
128	3	Nov. 1	Nov. 20	50	Limited quota	Any white-tailed deer
128	7	Nov. I	Nov. 20	25	Limited quota	Doe or fawn valid on private land
130		Oct. I	Oct. 7		General	Antlered mule deer or any white-tailed deer
130	1	Oct. 15	Oct. 31	25	Limited quota	Antlered deer
130	6	Oct. 15	Dec. 31	75	Limited quota	Doe or fawn valid on private land within Sweetwater County
131		Oct. I	Oct. 5	0	General	Antlered mule deer four (4) points or more on either antler or any white-tailed deer
131	7	Oct. I	Oct. 31	50	Limited quota	Doe or fawn valid within the Farson-Eden Irrigation Project
132		Oct. 1	Oct. 14		General	Antlered deer three (3) points or more on either antler
132, 133, 168	7	Oct. 1	Oct. 14	50	Limited quota	Doe or fawn valid on irrigated land
133		Oct. 1	Oct. 14		General	Antlered deer three (3) points or more on either antler
134		Oct. 1	Oct. 14		General	Antlered deer three (3) points or more on either antler
135		Oct. 1	Oct. 14		General	Antlered deer
138		Sep. 15	Oct. 7		General	Antlered mule deer or any white-tailed deer
138, 139, 140,	3	Oct. 1	Nov. 30	50	Limited quota	Any white-tailed deer
142, 143		7,12				
139		Sep. 15	Oct. 7		General	Antlered mule deer or any white-tailed deer
140		Sep. 15	Oct. 7		General	Antlered mule deer or any white-tailed deer
141, 162	1	Oct. 1	Oct. 21	100	Limited quota	Antlered deer
141, 162	I	Oct. 22	Oct. 31			Unused Area 141, 162 Type 1 licenses valid for antlered deer on national forest
142		Sep. 15	Oct. 7		General	Antlered mule deer or any white-tailed deer
143		Sep. 15	Oct. 7		General	Antlered mule deer or any white-tailed deer
144		Sep. 15	Oct. 7	=	General	Antlered mule deer or any white-tailed deer

Hunt		The second section of the second section is	Seasons			Francisco Company
Area	Type	Opens	Closes	Quota	License	Limitations
145		Sep. 15	Oct. 7		General	Antlered mule deer or any white-tailed deer
145	8	Nov. 1	Jan. 31	60	Limited quota	Doe or fawn white-tailed deer
146		Sep. 15	Oct. 7		General	Antlered mule deer or any white-tailed deer
148		Sep. 15	Oct. 25		General	Antlered deer
149		Sep. 15	Oct. 7		General	Antlered mule deer or any white-tailed deer
150		Sep. 15	Oct. 7		General	Antlered mule deer or any white-tailed deer valid west of Wyoming Highway 390
150		Sep. 15	Oct. 7		General	Antlered mule deer or any white-tailed deer valid east of Wyoming Highway 390, archery only
151		Sep. 15	Oct. 7		General	Antlered mule deer or any white-tailed deer
152		Sep. 15	Oct. 7		General	Antlered mule deer or any white-tailed deer
153		Sep. 15	Oct. 7		General	Antlered mule deer or any white-tailed deer
154		Sep. 15	Oct. 7		General	Antlered mule deer or any white-tailed deer
155		Sep. 15	Oct. 7		General	Antlered mule deer or any white-tailed deer
156		Sep. 15	Oct. 7	,	General	Antlered mule deer or any white-tailed deer
157, 170	1	Oct. 1	Oct. 31	300	Limited quota	Any deer
157, 170	3	Nov. 1	Nov. 30	75	Limited quota	Any white-tailed deer
157, 170	6	Oct. 1	Nov. 10	400	Limited quota	Doe or fawn
157, 170	8	Oct. 1	Oct. 31	75	Limited quota	Doe or fawn white-tailed deer
157, 170	8	Nov. 1	Nov. 30			Unused Area 157, 170 Type 8 licenses valid on private land
160		Oct. 15	Oct. 22		General	Antlered mule deer three (3) points or more on either antler or any white-tailed deer
160		Oct. 1	Oct. 22		General youth license	Any deer
160	6	Oct. 1	Oct. 22	25	Limited quota	Doe or fawn valid on private land
161	1	Oct. 1	Oct. 14	25	Limited quota	Antlered mule deer or any white-tailed deer
163		Oct. 15	Oct. 21		General	Antlered mule deer or any white-tailed deer
163		Nov. 1	Nov. 15	1	General	Any white-tailed deer

Hunt Area	Туре	Dates o Opens	f Seasons Closes	Quota	License	Limitations
	Type			Quota	_	
164		Oct. 1	Oct. 10		General	Any deer
164	3	Nov. 1	Nov. 30	25	Limited quota	Any white-tailed deer
165	1 8	Oct. 15	Oct. 31	125	Limited quota	Any deer
165	3	Oct. 15	Nov. 30	50	Limited quota	Any white-tailed deer
165	6	Oct. 15	Oct. 31	75	Limited quota	Doe or fawn valid on private
					<u> </u>	land
165	8	Nov. 1	Nov. 30	50	Limited quota	Doe or fawn white-tailed deer
168		Oct. 1	Oct. 14		General	Antlered deer three (3) points
						or more on either antler
169		Oct. 15	Oct. 21		General	Antlered mule deer or any
				25		white-tailed deer
169		Nov. I	Nov. 15		General	Any white-tailed deer
171		Oct. I	Oct. 31		General	Any deer
171	3	Nov. 1	Nov. 30	75	Limited quota	Any white-tailed deer
171	6	Oct. 1	Nov. 30	250	Limited quota	Doe or fawn

Please see Important Hunting Information section of the Deer Hunting Regulations brochure regarding Chronic Wasting Disease.

Section 3. Special Archery Seasons. Hunt Areas listed in this section shall have special archery hunting seasons during the dates specified in this section. Archers shall possess a general deer license or a limited quota deer license in addition to an archery license in order to hunt deer during any special archery season.

Archers with general deer licenses shall only hunt in those Hunt Areas specified in Section 2 as open to hunting with a general license and may take any deer.

Archers with limited quota deer licenses shall only hunt in the hunt area(s) and for the sex and species of deer set forth by the limitations of their license as specified in Section 2 of this Chapter.

Archers with a General or Nonresident Region J deer license can hunt all of Area 64 during the Special Archery Season.

Hunt Area	Dates of Seasons Opens Closes	
37, 120, 127	Aug. 15	Sep. 30
1-15, 17-36, 39-41, 46, 47, 50-53, 59-66, 70, 73-84, 87-90, 92, 94, 96-98, 100-102, 105, 106, 109-114, 116-119, 121-125, 128, 130-135, 141, 157, 160-165, 168-171. Curt Gowdy State Park in Area 60 closed.	Sep. 1	Sep. 30
138-140, 142-146, 148-156	Sep. 1	Sep. 14
115	Sep. 1	Sep. 9

Section 4. Disabled Hunter Season Extension.

(a) Any person qualified for and in possession of a Disabled Hunter Permit issued by the Department in accordance with Commission regulation may hunt deer five (5) days prior to the earliest opening date in the Hunt Area(s) and for the sex and species of deer set forth by the limitations of their license as specified in Section 2 of this Chapter.

(b) Hunters participating in a disabled hunter season extension shall be in possession of a Disabled Hunter Permit which shall be immediately produced for inspection upon request of an officer authorized to enforce this regulation.

Section 5. Youth Deer Seasons. Youth hunters who possess a full price youth deer license may take any deer during an antlered deer season in the Hunt Area(s) where their license is valid as specified in Section 2 of this Chapter.

#### Section 6. Nonresident Region General Deer License Quotas.

- (a) Nonresident region general deer licenses shall only be valid within the specific region for which they are issued and for only those Hunt Areas in the Region as listed in this section.
- (b) Quotas of nonresident region general deer licenses are established for the regions and shall not exceed the numbers specified in this section.

Region	Deer Hunt Areas	Quotas
Α	1-6	2,750
В	7-14, 21	1,000
С	17-20, 23, 26, 29, 31	2,100
D	66, 70, 74-77	400
Е	88, 92, 94, 96-98, 128, 148, 160, 171	600
F	105, 106, 110-115, 121-124, 127	1,250
G	135, 143-145	600
Н	130, 138-140, 142, 146, 149-156	800
J	59, 61-65, 73	900
K	132-134, 168	500
M	35, 36, 39, 40, 164	1,000
R	41, 46, 47, 50-53	750
T	15	400
W	82, 100, 131	900
Y	24, 25, 27, 28, 30, 32, 33, 163, 169	2,000

Section 7. Hunt Area Descriptions.

Area and Number.

Area 1. Crook. Beginning where Wyoming Highway 112 crosses the Wyoming-Montana state line; southwesterly along said highway to Wyoming Highway 24 in the town of Hulett; southerly along said highway to U.S. Highway 14; westerly along said highway to the Cabin Creek Road (Crook County Road 116); northwesterly along said road to the Oshoto Road (Crook County Road 263); westerly along said road to the "D" Road (Crook County Road 68); northerly along said road to the Rocky Point Road in Campbell County (Campbell County Road 85); northerly along said road to the Wyoming-Montana state line; easterly along said line to Wyoming Highway 112.

Area 2. Bearlodge. Beginning where Wyoming Highway 112 crosses the Wyoming-Montana state line; easterly along said line to the Wyoming-South Dakota state line; southerly along said line to Interstate Highway 90; westerly along said Interstate Highway to the town of Sundance and U.S. Highway 14; westerly and northerly along said highway to Wyoming Highway 24; northerly along said highway to Wyoming Highway 112 at the town of Hulett; northeasterly along said highway to the Wyoming-Montana state line.

- Area 3. Keyhole. Beginning at the intersection of Interstate Highway 90 and U.S. Highway 14 in the town of Sundance; westerly along Interstate Highway 90 to its intersection with the "D" Road; northerly along said road to the Oshoto Road (Crook County Road 263); easterly along said road to the Cabin Creek Road (Crook County Road 116); southerly and easterly along said road to U.S. Highway 14; easterly and southerly along said highway to Interstate Highway 90 at the town of Sundance.
- Area 4. Sand Creek. Beginning where Interstate Highway 90 crosses the Wyoming-South Dakota state line; southerly along said line to U.S. Highway 85; southerly along said highway to Wyoming Highway 585; northwesterly along said highway to the town of Sundance and Interstate Highway 90; easterly along said Interstate Highway to the Wyoming-South Dakota state line.
- Area 5. Inyan Kara. Beginning where Interstate Highway 90 crosses Wyoming Highway 585 in the town of Sundance; southeasterly along Wyoming Highway 585 to the Skull Creek Road (Weston County Road 14); westerly along said road to the Green Mountain Road (Weston County Road 11); northerly along said road to the Dry Creek Road (Weston County Road 13); northwesterly along said road to Wyoming Highway 116; southwesterly along said highway to U.S. Highway 16 in the town of Upton; northwesterly along said highway to Interstate Highway 90 at the town of Moorcroft; easterly along said Interstate Highway to Wyoming Highway 585 at the town of Sundance.
- Area 6. Skull Creek. Beginning where U.S. Highway 85 crosses the Wyoming-South Dakota state line; southerly along said line to U.S. Highway 16; northwesterly along said highway to Wyoming Highway 116 in the town of Upton; northeasterly along said highway to the Dry Creek Road (Weston County Road 13); southerly and easterly along said road to the Green Mountain Road (Weston County Road 11); southerly along said road to the Skull Creek Road (Weston County Road 14); easterly along said road to Wyoming Highway 585; southeasterly along said highway to U.S. Highway 85; northerly along said highway to the Wyoming-South Dakota state line.
- Area 7. South Osage. Beginning at the junction of U.S. Highway 16 and Wyoming Highway 450; southwesterly along Wyoming Highway 450 to Wyoming Highway 116; northerly along said highway to U.S. Highway 16 in the town of Upton; southeasterly along said highway to Wyoming Highway 450.
- Area 8. Upton-Four Horse. Beginning at the junction of Wyoming Highway 116 and Wyoming Highway 450; westerly along Wyoming Highway 450 to the Keeline Road (U.S.F.S. Road 930); northwesterly along said road to Black Thunder Creek; easterly down said creek to Bacon Creek; northerly up said creek to Newel Prong; northerly up said prong to the Cheyenne River/Belle Fourche River Divide; northeasterly along said divide to the divide between Four Horse Creek and Raven Creek; northwesterly along said divide to the Belle Fourche River; northeasterly down said river to Interstate Highway 90; easterly along said highway to U.S. Highway 16; southeasterly along said highway to Wyoming Highway 116 at the town of Upton; southerly along said highway to Wyoming Highway 450.
- Area 9. Blacktail Creek. Beginning where U.S. Highway 16 crosses the Wyoming-South Dakota state line; southerly along said line to the Dewey Road (Weston County Road 2); northwesterly along said road to U.S. Highway 85; southerly along said highway to the Cheyenne River Road (Weston County Road 54); westerly along said road to the Lynch Road (Weston County Road 7A); northerly along said road to Wyoming Highway 450; northeasterly along said highway to U.S. Highway 16; southeasterly along said highway to the Wyoming-South Dakota state line.
- Area 10. Rochelle Hills. Beginning at the junction of Wyoming Highway 59 and Wyoming Highway 450; easterly along Wyoming Highway 450 to the Lynch Road (Weston County Road 7A); southerly along said road to the Weston-Converse County line and the Clareton Road (Converse County Road 39); southerly along said road to the Dull Center Road (Converse County Road 38); easterly along said road to the Converse-Niobrara County line and the North Lance Creek Road (Niobrara County Road 14); easterly and southerly along said road to the Slagle Road (Niobrara County Road 4); southerly along said road to the Cow Creek Road (Niobrara County Road 3); westerly along said road to the Converse-

Niobrara County line and the Cow Creek Road (Converse County Road 45); southerly along said road to the Converse-Niobrara County line and the K-Field Road (Niobrara County Road 50); southerly along said road to the Converse-Niobrara County line and the Walker Creek Road (Converse County Road 43); westerly along said road to Dry Creek; westerly up said creek to the Iberlin Ranch Road; northerly along said road to the Thunder Basin National Grassland boundary and U.S.F.S. Road 958C; northwesterly along said road to the East Bill Road (U.S.F.S. Road 958); westerly along said road to the Dull Center Road (Converse County Road 38); westerly along said road to Wyoming Highway 59; northerly along said highway to the junction of Wyoming Highway 59 and Wyoming Highway 450.

Area 11. Mule Creek. Beginning where the Dewey Road (Weston County Road 2) crosses the Wyoming-South Dakota state line; southerly along said line to U.S. Highway 18; westerly along said highway to the Old Highway 85 Road (Niobrara County Road 9); southwesterly along said road to U.S. Highway 85; southerly along said highway to the Wasserburger Road (Niobrara County Road 13); westerly along said road to the North Lance Creek Road (Niobrara County Road 14); northwesterly along said road to the Niobrara-Converse county line and the Dull Center Road (Converse County Road 38); westerly along said road to the Clareton Road (Converse County Road 39); northeasterly along said road to the Converse-Weston county line and the Lynch Road (Weston County Road 7A); northerly along said road to the Cheyenne River Road (Weston County Road 54); easterly along said road to U.S. Highway 85; northerly along said highway to the Dewey Road Weston County Road 2); southeasterly along said road to the Wyoming-South Dakota state line.

Area 12. Hat Creek. Beginning where U.S. Highway 18 intersects the Wyoming-South Dakota state line; southerly along said line to the Wyoming-Nebraska state line; southerly along said line to the Hat Creek Road (Niobrara County Road 64); westerly along said road to U.S. Highway 85; northerly along said highway to Wyoming Highway 270; westerly along said highway to Wyoming Highway 272; northerly along said highway to the North Lance Creek Road (Niobrara County Road 14); northerly along said road to the Wasserburger Road (Niobrara County Road 13); easterly along said road to U.S. Highway 85; northerly along said highway to the Old Highway 85 Road (Niobrara County Road 9); northeasterly along said road to U.S. Highway 18; easterly along said highway to the Wyoming-South Dakota state line.

Area 13. Lusk. Beginning where the Hat Creek Road (Niobrara County Road 64) intersects the Wyoming-Nebraska state line; southerly along said line to U.S. Highway 20; westerly along said highway to the Twenty Mile Creek Road (Converse County Road 46) at the town of Lost Springs; northerly along said road to the Manning Road (Converse County Road 53); easterly along said road to the Twenty Mile Road (Niobrara County Road 23) at the Converse-Niobrara county line; easterly along said road to Wyoming Highway 271; easterly along said highway to Wyoming Highway 270 at the town of Lance Creek; northerly and easterly along said highway to U.S. Highway 85; southerly along said highway to the Hat Creek Road (Niobrara County Road 64); easterly along said road to the Wyoming-Nebraska state line.

Area 14. Twenty Mile. Beginning at the junction of Wyoming Highway 59 and the Dull Center Road (Converse County Road 38); easterly along said road to the East Bill Road (U.S.F.S. Road 958); easterly along said road to U.S.F.S. Road 958C; southeasterly along said road to the Iberlin Ranch Road; southerly along said road to Dry Creek; easterly down said creek to the Walker Creek Road (Converse County Road 43); easterly along said road to the Converse-Niobrara county line and the K-Field Road (Niobrara County Road 50); northerly along said road to the Converse-Niobrara county line and the Cow Creek Road (Converse County Road 45); northerly along said road to the Converse-Niobrara county line and the Cow Creek Road (Niobrara County Road 3); easterly along said road to the Slagle Road (Niobrara County Road 4); northerly along said road to the North Lance Creek Road (Niobrara County Road 14); easterly and southerly along said road to Wyoming Highway 272; southerly along said highway to Wyoming Highway 270; southwesterly along said highway to the town of Lance Creek and Wyoming Highway 271; westerly along said highway to the Twenty Mile Road (Niobrara County Road 23); westerly along said road to the Converse-Niobrara county line and the Manning Road (Converse County Road 53); southwesterly along said road to the Twenty Mile Creek Road (Converse County Road 46); southerly along said road to U.S. Highway 20 at the town of Lost Springs; southwesterly along said highway to Interstate

Highway 25; southerly along said highway to the North Platte River; westerly and northerly up said river to Wyoming Highway 59 at the town of Douglas; northerly along said highway to the Dull Center Road (Converse County Road 38).

- Area 15. Southeast Wyoming. Beginning where U.S. Highway 20 intersects the Wyoming-Nebraska state line; southerly along said line to the Wyoming-Colorado state line; westerly along said line to Interstate Highway 25; northerly along said highway to U.S. Highway 26; easterly along said highway to the North Platte River; northwesterly up said river to Interstate Highway 25; northerly along said highway to U.S. Highway 20; easterly along said highway to the Wyoming-Nebraska state line.
- Area 17. Northwest Gillette. Beginning where the Buffalo Creek Road intersects the Wyoming-Montana state line; southerly along said road to the Beason Road; southerly along said road to the Recluse Road; southerly along said road to U.S. Highway 14-16; southeasterly along said highway to Interstate Highway 90; westerly along said highway to the Powder River; northerly down said river to the Wyoming-Montana state line; easterly along said line to the Buffalo Creek Road.
- Area 18. Campbell. Beginning where the Rocky Point Road crosses the Wyoming-Montana state line; southerly along said road to the "D" Road; southerly along said road to Interstate Highway 90; westerly along said highway to U.S. Highway 14-16; northerly along said highway to the Recluse Road; northerly along said road to the Beason Road; northerly along said road to the Buffalo Creek Road; northerly along said road to the Wyoming-Montana state line; easterly along said line to the Rocky Point Road.
- Area 19. Pumpkin Buttes. Beginning at the intersection of Interstate Highway 90 and the 4-J Road at the city of Gillette; southerly along said road to Wyoming Highway 50; southwesterly along said highway to Wyoming Highway 192; northwesterly along said highway to the Streeter Road (Johnson County Road 135); northerly along said road to the Powder River; northerly down said river to Interstate Highway 90; easterly along said highway to the intersection of Interstate Highway 90 and the 4-J Road at the city of Gillette.
- Area 20. Clarkelen. Beginning at the intersection of Interstate Highway 90 and Wyoming Highway 59 at the city of Gillette; southerly along said highway to Wyoming Highway 387; southwesterly along said highway to Wyoming Highway 50; northeasterly along said highway to the 4-J Road; northeasterly along said road to Interstate Highway 90; easterly along said highway to Wyoming Highway 59.
- Area 21. Thunder Basin. Beginning where Interstate Highway 90 crosses the Belle Fourche River; southwesterly up said river to the divide between Four Horse Creek and Raven Creek; southerly along said divide to the divide between the Cheyenne River and Belle Fourche River; southwesterly along said divide to Newel Prong; southerly down said prong to Bacon Creek; southerly down said creek to Black Thunder Creek; westerly up said creek to the Keeline Road (U.S.F.S. Road 930); southeasterly along said road to Wyoming Highway 450; westerly along said highway to Wyoming Highway 59; northerly along said highway to Interstate Highway 90 at the city of Gillette; easterly along said highway to the Belle Fourche River.
- Area 22. Douglas. Beginning where Interstate Highway 25 crosses the North Platte River in the city of Casper; northerly along said highway to Wyoming Highway 259; northerly along said highway to the town of Midwest and Wyoming Highway 387; northeasterly along said highway to Wyoming Highway 59 at Reno Junction; southerly along said highway to the North Platte River at the town of Douglas; westerly up said river to Interstate Highway 25 in the city of Casper.
- Area 23. Clearmont. Beginning where the Powder River crosses the Wyoming-Montana state line; southerly up said river to U.S. Highway 14; westerly along said highway to Interstate Highway 90;

northwesterly along said highway to the Wyoming-Montana state line; easterly along said line to the Powder River.

- Area 24. Sheridan. Beginning where Interstate Highway 90 crosses the Wyoming-Montana state line; southerly along said highway to the Piney Creek interchange and U.S. Highway 87; northwesterly along said highway to Wyoming Highway 193; northwesterly along said highway to South Piney Creek; westerly up said creek to the Bighorn National Forest boundary; northwesterly along said boundary to the Wyoming-Montana state line; easterly along said line to Interstate Highway 90.
- Area 25. Tongue-Goose. Beginning where the Wyoming-Montana state line and the east boundary of the Bighorn National Forest intersect; southeasterly along said boundary to South Piney Creek; southwesterly up said creek to the divide along the Big Horn Mountain range; northwesterly along said divide to U.S. Highway 14 at Granite Pass; northerly along said highway to the Hunt Mountain Road (U.S.F.S. Road 10); northwesterly along said road to U.S. Highway 14A; northwesterly along said highway to the Devils Canyon Road (U.S.F.S. Road 14); northerly along said road to the Sheep Mountain Road (U.S.F.S. Road 11); northerly along said road to the Wyoming-Montana state line; easterly along said line to the east boundary of the Bighorn National Forest.
- Area 26. Ucross. Beginning where U.S. Highway 14 crosses the Powder River; southerly up said river to Interstate Highway 90; northwesterly along said highway to U.S. Highway 14; easterly along said highway to the Powder River.
- Area 27. Buffalo. Beginning where Wyoming Highway 193 crosses South Piney Creek; southeasterly along said highway to U.S. Highway 87; southeasterly along said highway to Interstate Highway 90; southerly along said highway to Interstate Highway 25; southerly along said highway to the Trabing Road (Johnson County Road 13); westerly along said road to Wyoming Highway 196; southerly along said highway to the Crazy Woman Canyon Road (Johnson County Road 14); westerly along said road to the Bighorn National Forest boundary; northerly along said boundary to South Piney Creek; easterly down said creek to Wyoming Highway 193.
- Area 28. Hunter Mesa. Beginning where South Piney Creek crosses the east boundary of the Bighorn National Forest; southerly and westerly along said boundary to the Gold Mine Road (U.S.F.S. Road 452); northerly along said road to the Canyon Creek Road (U.S.F.S. Road 25); northerly along said road to U.S. Highway 16 and the divide along the Big Horn Mountain range at Powder River Pass; northerly along said divide to the head of South Piney Creek; northeasterly down said creek to the east boundary of the Bighorn National Forest.
- Area 29. Johnson. Beginning where Interstate Highway 90 crosses the Powder River; southerly up said river to the Streeter Road (Johnson County Road 135); southerly along said road to Wyoming Highway 192; southeasterly along said highway to the West Sussex Oil Field Road at the town of Linch; westerly along said road to old U.S. Highway 87; west from the junction of the West Sussex Oil Field Road and old U.S. Highway 87 to Interstate Highway 25; northerly along said highway to Interstate Highway 90; southeasterly along said highway to the Powder River.
- Area 30. Upper Powder River. Beginning at the junction of the Trabing Road (Johnson County Road 13) and Interstate Highway 25; southerly along Interstate Highway 25 to the point east of the U.S. Highway 196-Mesa Road (Johnson County Road 115) junction; west to the U.S. Highway 196-Mesa Road junction; southwesterly along the Mesa Road to the Mayoworth Road (Johnson County Road 266) at the town of Mayoworth; westerly along said road to the Slip Road (Johnson County Road 67); westerly along said road to the Hazelton Road (Johnson County Road 3); northerly along said road to the Gold Mine Road (U.S.F.S. Road 452); northwesterly along said road to the Bighorn National Forest boundary; easterly and northerly along said boundary to the Crazy Woman Canyon Road (Johnson County Road 14); easterly along said road to Wyoming Highway 196; northerly along said highway to the Trabing Road; easterly along said road to Interstate Highway 25.

Area 31. Salt Creek. Beginning at the junction of the West Sussex Oil Field Road and Wyoming Highway 192 at the town of Linch; southeasterly along said highway to Wyoming Highway 387; southwesterly along said highway to Interstate Highway 25; northwesterly along said highway to the point on Interstate Highway 25 due west of the junction of old U.S. Highway 87 and the West Sussex Oil Field Road; east from Interstate Highway 25 to the junction of old U.S. Highway 87 and the West Sussex Oil Field Road; easterly along said road to Wyoming Highway 192 at the town of Linch.

Area 32. Beartrap Creek. Beginning where the Slip Road (Johnson County Road 67) crosses Arch Creek west of the town of Mayoworth; southerly down said creek to Beartrap Creek; southerly down said creek to the North Fork of the Red Fork of the Powder River; southeasterly down said river to the Ken Graves Ranch Road; southerly down said road to the Barnum Road (Johnson County Road 78); southerly along said road to the Barnum Mountain Road; westerly along said road to the Hazelton Road (Washakie County Road 81-Johnson County Road 3); northerly along said road to the Slip Road; southeasterly along said road to Arch Creek.

Area 33. Red Fork. Beginning at the town of Kaycee and Interstate Highway 25; southeasterly along said highway to the South Fork of the Powder River; southerly up said river to Willow Creek; southwesterly up said creek to the Lone Bear Road (Natrona County Road 112); northerly along said road to the Willow Creek Road (Natrona County Road 111); southwesterly along said road to the 33 Mile Road (Natrona County Road 110); northwesterly along said road to Buffalo Creek; northerly down said creek to the Middle Fork of the Powder River; westerly up said river to the Outlaw Cave Access Road; northerly along said road to the Barnum Road (Johnson County Road 78) at the town of Barnum; northerly along said road to the Ken Graves Ranch Road; northerly along said road to the North Fork of the Red Fork of the Powder River at the Ken Graves Ranch; northwesterly up said river to Beartrap Creek; northwesterly up said creek to Arch Creek; northerly up said creek to the Slip Road (Johnson County Road 67); easterly along said road to the Mayoworth Road (Johnson County Road 266); easterly along said road to the Mesa Road (Johnson County Road 115) at Mayoworth; northeasterly along said road to Wyoming Highway 196; due east from the junction of the Mesa Road and Wyoming Highway 196 to the Interstate Highway 25; southerly along said highway to the town of Kaycee.

Area 34. Natrona. Beginning at the intersection of Interstate Highway 25 and U.S. Highway 20-26 in the city of Casper, westerly along U. S. Highway 20-26 to Natrona County Road 104 at Waltman; northerly along said road to Natrona County Road 103; northwesterly along said road to Natrona County Road 102; northerly along said road to Natrona County Road 101; northeasterly along said road to Badwater Creek; northeasterly along said creek to the divide between Badwater Creek, Deep Creek, and Buffalo Creek; northeasterly along said divide to the divide between the Middle Fork and North Fork of Buffalo Creek; easterly along said divide to the North Fork of Buffalo Creek; northeasterly along said creek to Natrona County Road 109; northeasterly along said road to Washakie County Road 6215; northeasterly along said road to the 33-Mile Road (Natrona County Road 110) at Kidd Flat; southeasterly along said road to Natrona County Road 113; easterly along said road to Natrona County Road 114; northeasterly along said road to Natrona County Road 115; easterly along said road to Wyoming Highway 387; easterly along said highway to Wyoming Highway 259 in the town of Midwest; southerly along said highway to Interstate Highway 25; southerly along said highway to U.S. Highway 20-26 in the city of Casper.

Area 35. Upper Nowood. Beginning at Cottonwood Pass and the Nowood Road; northeasterly along said road to Deep Creek; up said creek to Lost Creek; up said creek to the Cherry Creek Hill Stock Drive Road; northeasterly along said road to the Hazelton Road; southerly along said road to Washakie County Road 6215 at Kidd Flat; southwesterly along said road to Natrona County Road 109; southwesterly along said creek to the divide between the Middle Fork and North Fork of Buffalo Creek; southwesterly along said divide to the divide between Badwater Creek, Deep Creek and Buffalo Creek; southwesterly along said divide to the Bighorn Trail; westerly along said trail to the Oakie Road (Natrona County Road 101); westerly along said road to Sioux Pass and the Devil's Slide Road; westerly along said road to the divide between Nowood Creek and

Badwater Creek; southwesterly then northwesterly along said divide to the Nowood Road at Cottonwood Pass.

Area 36. Badwater. Beginning at the town of Shoshoni and U.S. Highway 20-26; westerly along said highway to the east shoreline of Boysen Reservoir; northerly along said shoreline to Boysen Dam and the Wind River; northerly down said river to Gold Creek (excluding Indian tribal trust lands immediately north of U.S. Highway 20-26 near Boysen Reservoir and northeast of Boysen Dam); easterly up Gold Creek to the divide between Buffalo Creek and Badwater Creek on Copper Mountain; easterly along said divide to West Bridger Creek; easterly down said creek to the Kirby Creek Road (Hot Springs County Road 7); northerly along said road to Little V-H Draw; northeasterly up said draw to the Packsaddle Road; southerly along said road to the Bridger Creek Road; northeasterly along said road to the Pine Creek Road at the Gardner Summer Ranch; easterly up said road to the Seaman Ranch Road; easterly, southerly, then easterly along said road to the divide between Nowood Creek and Badwater Creek at Cottonwood Pass; southeasterly then northeasterly along said divide to the Devil's Slide Road; easterly along said road to Sioux Pass and the Oakie Trail (Natrona County Road 101); easterly along said trail to the Big Horn Trail; easterly along said trail to the divide between Badwater Creek, Deep Creek, and the Middle Fork of Buffalo Creek; southwesterly down Badwater Creek to Natrona County Road 101; southwesterly along said road to Natrona County Road 102; southerly along said road to Natrona County Road 103; southeasterly along said road to Natrona County Road 104; southerly along said road to Waltman and U.S. Highway 20-26; westerly along said highway to the town of Shoshoni.

Area 37. Copper Mountain. Beginning at the confluence of the Big Horn River and Walter's Draw; easterly up said draw to the divide between Nowater Creek and Kirby Creek; easterly along said divide to the Murphy Dome-Mud Creek Road (B.L.M. Road 1409); southerly along said road to Wyoming Highway 172 (Black Mountain Road); westerly along said highway to Kirby Creek Road (Hot Springs County Road 7); southeasterly along said road to West Bridger Creek; westerly up said creek to the divide between Buffalo Creek and Badwater Creek; westerly along said divide to the head of Gold Creek; westerly down said creek to the east boundary of the Wind River Reservation; north and west along said boundary to the Big Horn River; northerly down said river to Walter's Draw.

Area 39. Bates Creek. Beginning at the intersection of the Kirby Creek Road (Hot Springs County Road 7) and Wyoming Highway 172 (Black Mountain Road); easterly along said highway to Murphy Dome-Mud Creek Road (B.L.M. Road 1409); northeasterly along said road to the Nowater Stock Drive Road (B.L.M. Road 1404); easterly along said road to the Upper Nowood Road; southerly along said road to the Seaman Ranch Road (Lysite Mountain Road) at Cottonwood Pass; westerly then northerly along said road to the Pine Creek Road; westerly along said road to the Bridger Creek Road at the Gardner Summer Ranch; southwesterly along said road to the Packsaddle Road; northerly along said road to the head of Little V-H draw; southwesterly down said draw to the Kirby Creek Road (Hot Springs County Road 7); northerly along said road to Wyoming Highway 172.

Area 40. Buffalo Creek. Beginning at the intersection of U.S. Highway 16 and the Bluebank Road (B.L.M. Road 1411); northeasterly along said highway to the Canyon Creek Road (U.S.F.S. Road 25); southerly along said road to the Gold Mine Road (U.S.F.S. Road 452); southerly along said road to the Hazelton Road (Big Horn Divide Road); southerly along said road to the Cherry Creek Hill Stock Drive Road; westerly along said road to Lost Creek; northwesterly down said creek to Deep Creek; northerly down said creek to the Upper Nowood Road; southwesterly along said road to the Nowater Stock Drive (B.L.M. Road 1404); northwesterly along said road to the Bluebank Road (B.L.M. Road 1411); northerly along said road to the intersection with U.S. Highway 16.

Area 41. Lower Nowood. Beginning at the intersection of U.S. Highway 16-20 and Wyoming Highway 31 near the town of Manderson; easterly along Highway 31 to the Alkali Road (B.L.M. Road 1111) near the town of Hyattville; northerly along said road to the Cold Springs Road (Big Horn County Road 268; B.L.M. /U.S.F.S. Road 344); northeasterly along said road to the Bighorn National Forest boundary; southeasterly along said boundary to U.S. Highway 16; westerly along said highway to U.S.

- Highway 20 (Wyoming Highway 789); southerly along said highway to its junction with the Big Horn Canal three-quarters (3/4) of a mile south of the town of Worland; northerly on said canal to U.S. Highway 16-20; easterly along said highway to Wyoming Highway 3 I.
- Area 46. Cloud Peak. Beginning at Granite Pass on U.S. Highway 14 and the divide along the Bighorn Mountain range; southeasterly along said divide to the U.S. Highway 16 at Powder River Pass; westerly along said highway to the Bighorn National Forest Boundary; northerly along said boundary to the Alkali Road (U.S.F.S. Road 338); easterly along said road to the Shell Ranger Station-Paint Rock Lakes Road (U.S.F.S. Road 17); northwesterly along said road to U.S. Highway 14; northerly along said highway to Granite Pass.
- Area 47. Webber Canyon. Beginning at the junction of U.S. Highway 16-20 and U.S. Highway 14 in the town of Greybull; easterly along U.S. Highway 14 to the Paint Rock Lakes Road (U.S.F.S. Road 17); southeasterly along said road to the Alkali Road (U.S.F.S. Road 338) westerly along said road to the Bighorn National Forest boundary; southeasterly along said boundary to the Cold Springs Road (Big Horn County Road 268; B.L.M./U.S.F.S. Road 344); southwesterly along said road to Wyoming Highway 31; westerly along said highway to U.S. Highway 16-20; northerly along said highway to U.S. Highway 14 in the town of Greybull.
- Area 50. Upper Shell-Beaver Creek. Beginning at the Bighorn National Forest boundary and U.S. Highway I4A; easterly along said highway to the Hunt Mountain Road (U.S.F.S. Road 10); southwesterly along said road to U.S. Highway 14; southerly then westerly along said highway to the Bighorn National Forest boundary; northwesterly along said boundary to U.S. Highway 14A.
- Area 51. Beaver Creek. Beginning at the Big Horn River in the town of Greybull; northerly down said river to Bear Creek; northeasterly up said creek to the Bighorn National Forest boundary; southeasterly along said boundary to U.S. Highway 14; westerly along said highway to the Big Horn River.
- Area 52. Crystal Creek. Beginning at the Big Horn River and U.S. Highway 14A nine (9) miles east of the town of Lovell; easterly along said highway to the Bighorn National Forest boundary; southeasterly along said boundary to Bear Creek; southwesterly down said creek to the Big Horn River; northerly down said river to U.S. Highway 14A.
- Area 53. Devils Canyon. Beginning where U.S. Highway 14A crosses the Big Horn River; northerly down said river to the Wyoming-Montana state line; easterly along said line to the Sheep Mountain Road (U.S.F.S. Road 11); southerly along said road to the Devils Canyon Road (U.S.F.S. Road 14); southerly along said road to U.S. Highway 14A; westerly along said highway to the Big Horn River.
- Area 59. Little Bear. Beginning at the junction of Wyoming Highway 211 and Interstate Highway 25 near the town of Chugwater; southerly along Interstate Highway 25 to Wyoming Highway 211 near the city of Cheyenne; northwesterly along said highway to the Horse Creek-Iron Mountain Road (Laramie County Road 106-2-Platte County Road 10); northeasterly along said road to Wyoming Highway 211; northeasterly along said road to Interstate Highway 25.
- Area 60. Pole Mountain. Beginning in the city of Laramie and the Rogers Canyon-Ninth Street Road (Albany County Road 17-Laramie County Road 228); northeasterly along said road to Wyoming Highway 211 (Horse Creek-Chugwater Road); southeasterly along said highway to Interstate Highway 25; southerly along said highway to Interstate Highway 80; westerly along said highway to the city of Laramie.
- Area 61. Harriman. Beginning at the city of Laramie and Interstate Highway 80; southeasterly along said highway to Interstate Highway 25 near the city of Cheyenne; southerly along said highway to the Wyorning-Colorado state line; west along said line to U.S. Highway 287; northerly along said highway to Interstate Highway 80.

Area 62. Iron Mountain. Beginning at the junction of U.S. Highway 30 and Wyoming Highway 34; northeasterly along Wyoming Highway 34 to the Sybille Canyon Road (Albany County Road 12); easterly along said road to the Bell Ranch Road; southeasterly along said road to the McLees Road (Laramie County Road 103-1); southeasterly along said road to Wyoming Highway 211; southerly along said highway to the Fisher Canyon-Rogers Canyon Road (Laramie County Road 228-1-Albany County Road 17) at Horse Creek Station; westerly along said road to U.S. Highway 30; northerly along said highway to Wyoming Highway 34.

Area 63. Richeau. Beginning at the junction of Wyoming Highway 34 and the Sybille Canyon Road (Albany County Road 12); northeasterly along said highway to Interstate Highway 25; southerly along said highway to Wyoming Highway 211; southwesterly along said highway to Platte County Road 210-Laramie County Road 103; southwesterly along said road to the McLees Road (Laramie County Road 103); westerly along said road to the Bell Ranch Road; northwesterly along said road to the Sybille Canyon Road (Albany County Road 12); southerly and westerly along said road to Wyoming Highway 34.

Area 64. Laramie Peak. Beginning at the junction of Interstate Highway 25 and Wyoming Highway 34; southwesterly along Highway 34 to the Flat Top-Round Top Road west of Morton Pass; northwesterly along said road to the Big Laramie River (at the steel bridge); northerly down said river to the Dodge Ranch Road; northerly along said road to the Garrett Road (Albany County Road 713); northwesterly along said road to the Bear Creek Road (Albany County Road 77); northerly along said road to U.S.F.S. Road 671; northerly and westerly along said road to the Esterbrook Road (Albany County Road 710-Converse County Road 5 and 7-U.S.F.S. Road 653); northeasterly along said road to the Glendo-Esterbrook Road (Ridge Road; Converse County Road 6-Platte County Road 135); easterly along said road to the Glendo Park Road (Platte County Road 17) at the town of Glendo; easterly along said road to the North Platte River; southeasterly down said river to U.S. Highway 26; westerly along said highway to Interstate Highway 25; southerly along said highway to Wyoming Highway 34.

Area 65. South Converse. Beginning at the confluence of Deer Creek and the North Platte River at the town of Glenrock; easterly and southerly down said river to the Glendo Reservoir Dam and the Glendo Park Road (Platte County Road 17); westerly along said road to the town of Glendo and the Glendo-Esterbrook Road (Ridge Road; Platte County Road 135-Converse County Road 6); westerly along said road to the Esterbrook Road (Converse County Road 5 and 7-U.S.F.S. Road 653-Albany County Road 710); southwesterly along said road to the divide between Horseshoe Creek and the North Laramie River; westerly and northerly along said divide to the head of South Fork Creek, a tributary of LaBonte Creek; northeasterly along said creek to U.S.F.S. Road 658; westerly along said road to the Fetterman Road (Albany County Road 61); northerly along said road to the divide between Corduroy Creek and Rocky Ford Creek; westerly along said divide to the divide between LaPrele Creek and the Little Medicine Bow River; westerly along said divide to the Cold Springs Road (Converse County Road 24); southwesterly along said road to U.S.F.S. Road 660; northwesterly along said road to Curry Creek; northwesterly down said creek to Deer Creek; northerly down said creek to the North Platte River at the town of Glenrock.

Area 66. Bates Hole-Hat Six. Beginning at the confluence of Deer Creek and the North Platte River at the town of Glenrock; southerly along said creek to Curry Creek; southeasterly up said creek to U.S.F.S. Road 660; northwesterly along said road to its termination at the Squaw Springs Trail Road; southwesterly along said road to the Bates Creek Road (Natrona County Road 402); southwesterly along said road to the Spring Creek Road; westerly along said road to the Lone Tree Road (B.L.M. Road 3141); southerly along said road to the Shirley Ridge Road (Carbon County Road 2); southwesterly along said road to Wyoming Highway 77; southerly along said highway to the Chalk Mountain Road (B.L.M. 3129); westerly and northerly along said road to the Dry Creek Road (Carbon County Road 103); northwesterly along said road to the south fork of Canyon Creek; westerly and northerly down said fork to Canyon Creek; westerly down said creek to Pathfinder Reservoir and the North Platte River; northerly and easterly down said river to Wolf Creek; southerly up said creek to its head; southerly one and one-eighth (1-1/8) miles to the Casper Mountain area boundary marker; due east two and one-quarter (2-1/4) miles to the west boundary of Star Wallow; southerly along said boundary one and one-half (1-1/2) miles to the switchback

of the Circle Drive Road (Natrona County Road 505); southerly along said road to the head of the Clear Fork of Muddy Creek; easterly down said fork to the Casper Mountain area boundary marker; north two (2) miles to the southeast corner of Crimson Dawn Park; northerly and westerly along the east and north boundary of said park to the north entrance road; northerly along said road to the East End Road (Natrona County Road 506); northeasterly along said road to the head of the East Fork of Elkhorn Creek; northerly down said creek to the lower timberline on Casper Mountain; westerly along said timberline to the Casper Mountain Road (Wyoming Highway 251); northerly along said road to the Casper city limits; easterly and northerly along said city limits to Interstate Highway 25; easterly along said highway to the Cole Creek Road (Wyoming Highway 256); northerly along said highway to the North Platte River; easterly down said river to Deer Creek at the town of Glenrock.

Area 67. Casper Mountain. Beginning where Wolf Creek enters the North Platte River; easterly down said river to Cole Creek Road (Wyoming Highway 256); southerly along said highway to Interstate Highway 25; westerly along said highway to the Casper city limits; southerly and westerly along said city limits to Casper Mountain Road (Wyoming Highway 251); southerly along said road to the lower timberline on Casper Mountain; easterly along said timberline to the East Fork of Elkhorn Creek; southerly up said creek to the East End Road (Natrona County Road 506); southwesterly along said road to the north entrance road to Crimson Dawn Park; southerly along said road to the Crimson Dawn Park boundary; easterly and southerly along said boundary to the southeast corner of the park; southerly to the Clear Fork of Muddy Creek and the Casper Mountain area boundary marker; southwesterly up said creek to the Circle Drive Road (Natrona County Road 505); northerly along said road to the switchback; northerly one and one-half (1-1/2) miles along the west boundary of Star Wallow; west two and one-fourth (2-1/4) miles to the Casper Mountain area boundary marker; northerly to the head of Wolf Creek; northerly down said creek to the North Platte River.

Area 70. Shirley Mountain. Beginning where Wyoming Highway 487 intersects U.S. Highway 30 at the town of Medicine Bow; westerly along U.S. Highway 30 to Wyoming Highway 72; northerly along said highway to the town of Hanna and the Hanna-Leo Road (Carbon County Road 291); northerly along said road to the Medicine Bow River; westerly down said river to Seminoe Reservoir and the North Platte River; northerly down said river to where Canyon Creek enters Pathfinder Reservoir; easterly up said creek to the south fork of Canyon Creek; easterly and southerly up said fork to the Dry Creek Road (Carbon County Road 103); southeasterly along said road to the Chalk Mountain Road (B.L.M. Road 3129); easterly and southerly along said road to Wyoming Highway 77; northerly along said highway to the Shirley Ridge Road (Carbon County Road 2); northeasterly along said road to Wyoming Highway 487; southerly along said highway to the intersection with U.S. Highway 30 at the town of Medicine Bow.

Area 73. Boswell. Beginning at the junction of the Marshall Road (Albany County Road 610) and U.S. Highway 30 north of the town of Rock River; northwesterly along said highway to the junction with Wyoming Highway 487 at the town of Medicine Bow; northerly along said highway to the Lone Tree Road (B.L.M. Road 3141); northerly along said road to the Spring Creek Road; easterly along said road to the Bates Creek Road (Natrona County Road 402); northeasterly along said road to the Squaw Springs Trail Road; northeasterly along said road to U.S.F.S. Road 660; southeasterly along said road to the Cold Springs Road (Converse County Road 24); easterly along said road to the divide between the Little Medicine Bow River and LaPrele Creek; easterly along said divide to the divide between Corduroy Creek and Rocky Ford Creek; easterly along said divide to the Fetterman Road (Albany County Road 61); southerly along said road to U.S.F.S. Road 658; easterly along said road to South Fork Creek, a tributary to LaBonte Creek; southerly up said creek to the divide between Horseshoe Creek and the North Laramie River; southerly and easterly along said divide to the Esterbrook Road (Albany County Road 710); northeasterly along said road to U.S.F.S. Road 671; easterly and southerly along said road to the Bear Creek Road (Albany County Road 77); southwesterly along said road to the Garrett Road (Albany County Road 713); southeasterly along said road to the Dodge Ranch Road; southerly along said road to the Big Laramie River; southerly up said river to the Round Top-Flat Top Road at the steel bridge; southeasterly along said road to Wyoming Highway 34; southwesterly along said highway to U.S. Highway 30; northwesterly along said highway to the Marshall Road (Albany County Road 610).

- Area 74. Kyle. Beginning where U.S. Highway 30 intersects Wyoming Highway 72; southeasterly along said highway to the city of Laramie and Interstate Highway 80; northwesterly along said highway to Wyoming Highway 72; northerly along said highway to U.S. Highway 30.
- Area 75. Four Mile. Beginning at the city of Laramie and Wyoming Highway 130; westerly along said highway to the divide between the Laramie River and the North Platte River; northerly along said divide to Medicine Bow Peak and the divide between the Medicine Bow River and Brush Creek; northeasterly along said divide to the North Brush Creek Road (U.S.F.S. Road 100); northerly along said road to the Sand Lake Road (U.S.F.S. Road 101); northwesterly along said road to the Cedar Pass Road (U.S.F.S. Road 261); southwesterly along said road to U.S.F.S. Road 115; northerly along said road to the Pass Creek Basin Road; northerly along said road to the Pass Creek Road (Carbon County Road 404); northerly along said road to Wyoming Highway 72; northwesterly along said highway to Interstate Highway 80 to the west Elk Mountain interchange; southeasterly along said highway to Wyoming Highway 130.
- Area 76. Sheep Mountain. Beginning at the city of Laramie and Wyoming Highway 230; southwesterly along said highway to Wyoming Highway 10 at Woods Landing; southerly along said highway to the Wyoming-Colorado state line; west along said line to Wyoming Highway 230; northeasterly along said highway to U.S.F.S. Road 512; northwesterly along said road to U.S.F.S. Road 543; northerly along said road to Douglas Creek at Keystone; northerly up said creek to the divide between the Laramie River and the North Platte River; northerly along said divide to Wyoming Highway 130; easterly along said highway to Wyoming Highway 230.
- Area 77. Boulder Ridge. Beginning at the city of Laramie and U.S. Highway 287; southerly along said highway to the Wyoming-Colorado state line; westerly along said line to Wyoming Highway 10; northerly along said highway to Wyoming Highway 230 at Woods Landing; northeasterly along said highway to U.S. Highway 287.
- Area 78. French Creek. Beginning where Wyoming Highway 130 crosses the divide between the Laramie River and the North Platte River; southerly along said divide to Douglas Creek; southerly down said creek to U.S.F.S. Road 543 at Keystone; southerly along said road to U.S.F.S. Road 512; southeasterly along said road to Wyoming Highway 230; southwesterly along said highway to the Wyoming-Colorado state line; westerly along said line to Wyoming Highway 230; northwesterly along said highway to Wyoming Highway 130; easterly along said highway to the divide between the Laramie River and the North Platte River.
- Area 79. Kennaday Peak. Beginning where Interstate Highway 80 crosses the North Platte River; easterly along said highway to U.S. Highway 30; easterly along said highway to Wyoming Highway 72; southerly along said highway to the Pass Creek Road (Carbon County Road 404); southerly along said road to the Pass Creek Basin Road; southerly along said road to U.S.F.S. Road 115; southerly along said road to the Cedar Pass Road (U.S.F.S. Road 261); northeasterly along said road to the Sand Lake Road (U.S.F.S. Road 101); southeasterly along said road to the North Brush Creek Road (U.S.F.S. Road 100); southerly along said road to the divide between Brush Creek and the Medicine Bow River; southeasterly along said divide to Medicine Bow Peak and the divide between the Laramie River and the North Platte River; southerly along said divide to Wyoming Highway 130; westerly and northerly along said highway to the North Platte River in the town of Saratoga; northerly down said river to Interstate Highway 80.
- Area 80. Spring Creek. Beginning at the Continental Divide on Wyoming Highway 70; northerly along said divide to the Rawlins-Sandstone Road; northerly along said road to Sage Creek; northeasterly down said creek to the North Platte River; southerly up said river to the town of Saratoga and Wyoming Highway 130; southerly along said highway to Wyoming Highway 230; southerly along said highway to Wyoming Highway 70 at the town of Riverside; southwesterly along said highway to the Continental Divide.

- Area 81. Blackhall. Beginning at the Wyoming-Colorado state line and Wyoming Highway 230; westerly along said line to the Continental Divide; northerly along said divide to Wyoming Highway 70; northeasterly along said highway to Wyoming Highway 230 at the town of Riverside; easterly and southeasterly along said highway to the Wyoming-Colorado state line.
- Area 82. Baggs. Beginning at the junction of Wyoming Highway 789 and the Wyoming-Colorado state line; northerly along said highway to Muddy Creek north of Dad; easterly up said creek to the Muddy Creek Road (B.L.M. Road 3306); easterly along said road to Miller Hill Road (B.L.M. Road 3328); southeasterly along said road to McCarty Canyon Road (Carbon County Road 503); northeasterly along said road to Sage Creek Road (Carbon County Road 401); southerly along said road to the Continental Divide at Middlewood Hill; southerly along said divide to the Wyoming-Colorado state line; westerly along said line to Wyoming Highway 789.
- Area 83. Bolten Rim. Beginning where Wyoming Highway 71 crosses Interstate Highway 80 at the city of Rawlins; easterly along said Interstate to the North Platte River; southerly up said river to Sage Creek; southwesterly up said creek to the Sage Creek Road (Carbon County Road 401); northerly along said road to Wyoming Highway 71; northerly along said highway to Interstate Highway 80.
- Area 84. Atlantic Rim. Beginning where Wyoming Highway 71 crosses Interstate Highway 80 at the city of Rawlins; southerly along said highway to the Sage Creek Road (Carbon County Road 401); southerly along said road to the McCarty Canyon Road (Carbon County Road 503); southwesterly along said road to the Miller Hill Road (B.L.M. Road 3328); northwesterly along said road to the Muddy Creek Road (B.L.M. Road 3306); westerly along said road to Muddy Creek; westerly down said creek to Wyoming Highway 789; northerly along said highway to Interstate Highway 80; easterly along said highway to Wyoming Highway 71.
- Area 87. Ferris. Beginning at the junction of U.S. Highway 287 and Interstate Highway 80 at the city of Rawlins; northerly along said highway to Muddy Gap Junction and Wyoming Highway 220; northeasterly along said highway to the Pathfinder Road (Natrona County Road 409); southerly along said road to the Pathfinder Dam service road; southerly along said road to the North Platte River at Pathfinder Dam; southerly up said river to Interstate Highway 80; westerly along said Interstate to U.S. Highway 287.
- Area 88. Kendrick. Beginning where U.S. Highway 20-26 crosses the North Platte River in the city of Casper; southwesterly up said river to the Pathfinder Dam; northerly along the Pathfinder Dam service road to Wyoming Highway 220; westerly along said highway to the Rattlesnake Divide between Eagle Creek and Fish Creek; northerly along said divide to the Oregon Trail Road (Natrona County Road 319) at the top of Ryan Hill (Prospect Hill); northeasterly along said road to the Kendrick Canal at the Iron Creek Oil Field; northerly along said canal to U.S. Highway 20-26; easterly along said highway to the North Platte River.
- Area 89. Rattlesnake. Beginning where the Gas Hills Road (Natrona County Road 212) intersects U.S. Highway 20-26 at the town of Waltman; easterly along said highway to the Kendrick Canal; southerly along said canal to the Oregon Trail Road (Natrona County Road 319) at the Iron Creek Oil Field; southwesterly along said road to the Rattlesnake Divide at Ryan Hill (Prospect Hill); southerly along said divide between Eagle Creek and Fish Creek to Wyoming Highway 220; westerly along said highway to the Dry Creek Road (Natrona County Road 321); northwesterly along said road to the Gas Hills Road (Natrona County Road 212); northeasterly along said road to U.S. Highway 20-26 at the town of Waltman.
- Area 90. Muskrat. Beginning where U.S. Highway 26 intersects the Wind River Reservation boundary; easterly along said highway to the town of Waltman and the Gas Hills Road (Natrona County Road 212); southwesterly along said road to the Dry Creek Road (Natrona County Road 321); southeasterly along said road to the divide between Deer Creek and Dry Creek; southwesterly along said divide to Beaver Rim; southwesterly along said rim to the Ore Road; southerly along said road to the Beaver Rim Road

- (B.L.M. Road 2401); westerly along said road to the Cedar Rim Draw Road (B.L.M. Road 2301); southwesterly along said road to Wyoming Highway 135 (Sand Draw Road); northerly along said highway to the south boundary of the Wind River Reservation; easterly and northerly along said boundary to its intersection with U.S. Highway 26.
- Area 92. South Wind River. Beginning where U.S. Highway 287 crosses the south boundary of the Wind River Reservation; southeasterly along said highway to Wyoming Highway 28; southwesterly along said highway to the Sweetwater River; northwesterly along said river to the divide between the Sweetwater River and Popo Agie River drainages at Sweetwater Gap; westerly along said divide to the Continental Divide on Mt. Nystrom; northwesterly along said divide to the south boundary of the Wind River Reservation; easterly along said boundary to U.S. Highway 287.
- Area 94. Twin Creek. Beginning where Wyoming Highway 28 intersects U.S. Highway 287 south of the city of Lander; southeasterly along U.S. Highway 287 to the Bison Basin Road (Fremont County Road 281 and B.L.M. Road 3221); southerly along said road to the Cyclone Rim Road (B.L.M. Road 3216); westerly along said road to the Red Creek Road (B.L.M. Road 3219); northwesterly along said road to the Sand Creek Road; northwesterly along said road to the Continental Divide Road; westerly along said road to the Oregon Buttes Road (Fremont County Road 445); northerly along said road to Wyoming Highway 28; northeasterly along said highway to U.S. Highway 287.
- Area 96. Green Mountain. Beginning at the junction of U.S. Highway 287 and Wyoming Highway 73; westerly along said highway to the Bairoil Road (Sweetwater County Road 22); westerly along said road to the Wamsutter-Crooks Gap Road (Sweetwater County Road 23); southerly along said road to the Osborne Road (B.L.M. Road 3212); westerly along said road to the Hadsell Road (B.L.M. Road 3217); westerly along said road to the Bison Basin Road (Fremont County Road 281 and B.L.M. Road 3221); northerly along said road to U.S. Highway 287; southeasterly along said highway to Wyoming Highway 73.
- Area 97. Sweetwater Rocks. Beginning at the junction of Wyoming Highway 220 and U.S. Highway 287; westerly along said highway to Wyoming Highway 135; northerly along said highway to the Cedar Rim Draw Road (B.L.M. Road 2301); northeasterly along said road to the Beaver Rim Road (B.L.M. Road 2401); easterly along said road to the Ore Road (Fremont County Road 5) at Beaver Rim; northeasterly along said rim to the divide between Deer Creek and Dry Creek; northeasterly along said divide to the Dry Creek Road (Natrona County Road 321); southeasterly along said road to Wyoming Highway 220; southwesterly along said highway to U.S. Highway 287.
- Area 98. Chain Lakes. Beginning at the junction of U.S. Highway 287 and Interstate Highway 80 at the city of Rawlins; westerly along said Interstate to the Wamsutter-Crooks Gap Road (Sweetwater County Road 23); northerly along said road to the Bairoil Road (Sweetwater County Road 22); easterly along said road to Wyoming Highway 73; easterly along said highway to U.S. Highway 287; southerly along said highway to Interstate Highway 80.
- Area 100. South Wamsutter. Beginning where Wyoming Highway 789 crosses the Wyoming-Colorado state line; west along said line to the Cow Creek-Powder Wash Road north of Powder Wash, Colorado; northwesterly along said road to the Bitter Creek Road (Sweetwater County Road 19); northwesterly along said road to Interstate Highway 80; easterly along said highway to Wyoming Highway 789 at Creston Junction; southerly along said highway to the Wyoming-Colorado state line.
- Area 101. Black Butte. Beginning at the junction of Wyoming Highway 430 and the Wyoming-Colorado state line; northwesterly along said highway to Interstate Highway 80 in the town of Rock Springs; easterly along said interstate to the Bitter Creek Road (Sweetwater County Road 19); southeasterly along said road to Carson Springs Junction and the Cow Creek-Powder Wash Road; southeasterly along said road to the Wyoming-Colorado state line; westerly along said line to Wyoming Highway 430.

- Area 102. Aspen Mountain. Beginning where Interstate Highway 80 crosses the Green River; easterly along said highway to the town of Rock Springs and Wyoming Highway 430; southeasterly along said highway to the Wyoming-Colorado state line; westerly along said line to the Flaming Gorge Reservoir; northerly along the east shore of said reservoir to the Green River; up the east bank of said river to Interstate Highway 80.
- **Area 105. Beartooth.** All of the area within Wyoming north of Clark's Fork River and west of Wyoming Highway 120.
- Area 106. Crandall-Sunlight. All of the drainage of Soda Butte Creek outside of Yellowstone National Park; all of the south drainage of Clark's Fork River down to and including Dead Indian Creek drainage.
- Area 109. Bald Ridge. All of the drainage of Pat O'Hara Creek, Paint Creek, Trail Creek, Cottonwood Creek, Dry Creek, Newmeyer Creek and Dead Indian Gulch north of the North Fork of the Shoshone River and west of Wyoming Highway I20.
- Area 110. Grinnell. All of the north and west drainage of the North Fork of the Shoshone River down to and including the drainage of Clearwater Creek; all of the south drainage of the North Fork of the Shoshone River down to the drainage of Elk Fork Creek.
- Area 111. Elk Fork. All of the north drainage of the North Fork of the Shoshone River below the drainage of Clearwater Creek; all of the south drainage of the North Fork of the Shoshone River below and including Elk Fork Creek.
- Area 112. Ishawooa. All of the north and west drainage of the South Fork of the Shoshone River up to the drainage of Fall Creek.
- Area 113. Boulder. All of the east and south drainage of the South Fork of the Shoshone River up to the drainage of Needle Creek; all of the drainage of Sage Creek and Dry Creek west of Wyoming Highway 120; all of the drainage of Sulphur Creek.
- Area 114. Wall Mountain. All of the drainage of the South Fork of the Shoshone River above and including the drainage of Fall Creek on the west side of the South Fork of the Shoshone River, and above and including the drainage of Needle Creek on the east side of the South Fork of the Shoshone River.
- Area 115. Thorofare. All of the drainage of the Yellowstone River upstream from Yellowstone Lake and outside of Yellowstone National Park.
- Area 116. Meeteetse. All of the Greybull and Wood River drainages off national forest west of Wyoming Highway 120.
  - Area 117. Franc's Peak. All of the Greybull and Wood River drainages on national forest.
- Area 118. Upper Gooseberry Creek. All of the drainages of Gooseberry Creek and Little Buffalo Creek located west of Wyoming Highway 120.
- Area 119. Anchor. Beginning where the divide between Gooseberry Creek and Grass Creek crosses Wyoming Highway 120; southerly along said highway to the Upper Cottonwood Creek Road (Hot Springs County Road 10); westerly then southerly along said road to the Lake Creek Road; southerly along said road to the Anchor Dam Road at Anchor Reservoir (Owl Creek Road, Hot Springs County Road 1); southerly along said road to the Wind River Reservation boundary; westerly along said boundary to the divide between Owl Creek and the South Fork of the Wood River; easterly along said divide to the divide

between Cottonwood Creek and Gooseberry Creek; northeasterly along said divide to the divide between Gooseberry Creek and Grass Creek; easterly along said divide to Wyoming Highway 120.

Area 120. Hamilton Dome. Beginning at the junction of the Upper Cottonwood Creek Road (Hot Springs County Road 10) and Wyoming Highway 120; southerly along said highway to the town of Thermopolis and the Broadway Street bridge over the Bighorn River; southerly up said river to the Wind River Reservation boundary; westerly, northerly, then westerly along said boundary to the Anchor Dam Road at Anchor Reservoir (Owl Creek Road-Hot Springs County Road 1); northerly and easterly along said road to the Lake Creek Road; northeasterly along said road to the Upper Cottonwood Creek Road (Hot Springs County Road 10); easterly along said road to Wyoming Highway 120; in addition, all non-Indian fee title lands in that portion of Hot Springs County within the exterior boundaries of the Wind River Reservation.

Area 121. Heart Mountain. All of the north drainage of the Shoshone River east of Wyoming Highway 120 and west of Wyoming Highway 295; all of the drainage of the Clark's Fork River east of Wyoming Highway 120 and west of Wyoming Highway 295 and Elk Basin Road.

Area 122. Shoshone River. Beginning where the Elk Basin Road (Wyoming Highway 295) crosses the Wyoming-Montana state line; easterly along said line to the Bighorn River; southerly up said river to Horseshoe Bend boat ramp; westerly along the Horseshoe Bend Road to Wyoming Highway 37; southerly along said highway to U.S. Highway 14A; easterly along said highway to the Bighorn River; southerly up said river to Stucco (WyoBen Bentonite Plant); from Stucco south to B.L.M. Road 1138; northwesterly along said road to U.S. Highway 310; northerly along said highway to the divide between the Shoshone River and Dry Creek; southwesterly along said divide to the Park-Big Horn county line; southerly along said line to U.S. Highway 14-16-20; westerly along said highway to the town of Cody and the Shoshone River; northeasterly down said river to the Willwood Road (Wyoming Highway 295); northerly along said highway to the Wyoming-Montana state line.

Area 123. Yellowtail. Beginning at the Horseshoe Bend boat ramp on the Bighorn River; southerly up said river to U.S. Highway 14A; westerly along said highway to Wyoming Highway 37; northerly along said highway to the Horseshoe Bend Road; easterly along said road to the Horseshoe Bend boat ramp.

Area 124. Emblem. Beginning in the town of Greybull; southerly along U.S. Highway 16-20 to the divide between Antelope Creek and Elk Creek; westerly along said divide to the divide between Elk Creek and Dorsey Creek; westerly along said divide to the divide between Fifteen Mile Creek and the Greybull River; westerly along said divide to Fenton Pass and the Fenton Pass Road (B.L.M. Road 1222); northerly along said road to Bighorn County Lane 40 1/2; southwesterly along said road to Park county Road 3XQ; northerly and westerly along said road to the Lower Greybull Road (Park County Road 3LE); northeasterly along said road to the Park-Bighom county line; northerly along said line to the divide between Dry Creek and the Shoshone River; northeasterly along said divide to U.S. Highway 310 (Wyoming Highway 789); southerly along said highway to B.L.M. Road 1138; southeasterly along said road to Stucco (WyoBen Bentonite Plant) and the Big Hom River; southerly up said river to the town of Greybull.

Area 125. Fifteen Mile. Beginning where Wyoming Highway 120 crosses the divide between the Greybull River and Fifteen Mile Creek; northerly and easterly along said divide to the divide between Dorsey Creek and Elk Creek; easterly along said divide to the divide between Elk Creek and Antelope Creek; easterly along said divide to U.S. Highway 16-20; southerly then easterly along said highway to its junction with the Big Horn Canal three (3) miles west of Manderson; southerly along said canal to its junction with Wyoming Highway 20-U.S. Highway 789 three-quarters (3/4) of a mile south of Worland; southwesterly along said highway to Tie Down Gulch; westerly along said gulch to the divide between Cottonwood Creek and Gooseberry Creek; westerly along said divide to the divide between Gooseberry

Creek and Grass Creek; westerly along said divide to Wyoming Highway 120; northwesterly along said highway to the divide between the Greybull River and Fifteen Mile Creek.

- Area 127. Cottonwood. Beginning where Wyoming Highway 120 crosses the divide between Gooseberry Creek and Grass Creek; easterly along said divide to the divide between Gooseberry Creek and Cottonwood Creek; easterly along said divide to Tie Down Gulch; easterly down said gulch to the Big Horn River; southerly up said river to the Broadway Street bridge at the town of Thermopolis; westerly along said street to Wyoming Highway 120; northwesterly along said highway to the divide between Gooseberry Creek and Cottonwood Creek.
- Area 128. Wind River. All of the drainage of the Wind River west of the west boundary of the Wind River Reservation and those areas of the Spence and Moriarty Wildlife Habitat Management Area that lie east of the East Fork of the Wind River.
- Area 130. Big Sandy. Beginning at the town of Farson and U.S. Highway 191; northerly along said highway to the Big Sandy Reservoir Road (Sweetwater County Road 28); easterly along said road to the Big Sandy River at the Big Sandy Reservoir dam; northerly up said river to the Continental Divide; southeasterly along said divide to Mt. Nystrom; easterly from Mt. Nystrom to Sweetwater Gap and the headwaters of the Sweetwater River; southerly down said river to Wyoming Highway 28; southwesterly along said highway to U.S. Highway 191 at the town of Farson.
- Area 131. Steamboat. Beginning at the junction of Interstate Highway 80 and Wyoming Highway 372; northwesterly along Wyoming Highway 372 to the Fontenelle Dam Road (Lincoln County Road 313); northerly then easterly along said road to the County Line Road (Sweetwater County Road 52); southerly along said road to the Eighteen Mile Road (Sweetwater County Road 49); northeasterly along said road to U.S. Highway 191; southerly along said highway to U.S. Highway 28; northeasterly along said highway to the Oregon Buttes Road (Sweetwater County Road 74); southerly along said road to the Continental Divide Road; northerly along said road to the Sand Creek Road; easterly along said road to the Red Creek Road (B.L.M. Road 3219); southeasterly along said road to the Cyclone Ridge Road (B.L.M. Road 3216); easterly along said road to the Bison Basin Road (B.L.M. Road 3221); southerly along said road to the Osborne Road (B.L.M. Road 3212); easterly along said road to the Wamsutter-Crooks Gap Road (Sweetwater County Road 23); southerly along said road to Interstate Highway 80; westerly along said highway to Wyoming Highway 372.
- Area 132. Cedar Mountain. Beginning where the Flaming Gorge Reservoir crosses the Wyoming-Utah state line; westerly along said line to the Meeks Cabin Dam Road (Uinta County Road 271); northerly along said road to Uinta County Road 204; westerly along said road to Uinta County Road 207; northerly along said road to Uinta County Road 202; northeasterly along said road to Interstate Highway 80; easterly along said highway to the Green River; southerly down the east bank of said river to Flaming Gorge Reservoir; southerly along the east shore of said reservoir to the Wyoming-Utah state line.
- Area 133. Uinta. Beginning where Interstate Highway 80 crosses the Wyoming-Utah state line; easterly along said highway to Uinta County Road 202; southwesterly along said road to Uinta County Road 207; southerly along said road to the Uinta County Road 204; easterly along said road to the Meeks Cabin Dam Road (Uinta County Road 271); southerly along said road to the Wyoming-Utah state line; westerly then northerly along said line to Interstate Highway 80.
- Area 134. Bear River Divide. Beginning where Wyoming Highway 89 crosses the Wyoming-Utah state line west of Sage Junction; northeasterly along said highway to Wyoming U.S. Highway 30; easterly then southerly along said highway to Interstate Highway 80; westerly along said highway to Wyoming Highway 412; northwesterly along said highway to U.S. Highway 189; southerly along said highway to Muddy Creek; westerly along said creek to the Amoco Sulfur Haul Road; southerly then westerly along said road to the Whitney Canyon Road; westerly along said road to Uinta County Road

103; southerly along said road to Wyoming Highway 89; northerly along said highway to the Wyoming-Utah state line; northerly along said line to Wyoming Highway 89.

Area 135. West Green River. Beginning at the junction of Wyoming Highway 372 and Interstate Highway 80; westerly along said interstate highway to U.S. Highway 30; northwesterly along said highway to Sage Junction and Wyoming Highway 89; southwesterly along said highway to the Wyoming-Utah state line; northerly along said line to the Wyoming-Idaho state line; northerly along said line to the divide between the Salt River and Bear River; easterly along said divide to the divide between the Salt River and Smith's Fork; northeasterly along said divide to Commissary Ridge; southeasterly along said ridge to the head of LaBarge Creek; southeasterly down said creek to the Green River; southeasterly along said river to Fontenelle Dam and the Fontenelle Dam Road (Lincoln County Road 313); westerly along said road to Lincoln County Road 316; southerly along said road to Wyoming Highway 372; southeasterly along said highway to Interstate Highway 80.

Area 138. Boulder. Beginning at the Fontenelle Dam on the Green River; northerly up said river to Wyoming Highway 351; easterly along said highway to the New Fork River; northerly up said river to Boulder Creek; easterly up said creek to the Middle Fork of Boulder Creek; easterly up said creek to the Continental Divide; southerly along said divide to the Big Sandy River; southerly down said river to the Big Sandy Reservoir Road (Sweetwater County Road 28); westerly along said road to U.S. Highway 191; southerly along said highway to the 18 Mile Road (Sweetwater County Road 49); southwesterly along said road to the County Line Road (Sweetwater County Road 52); northerly along said road to the Fontenelle Dam Road (Lincoln County Road 313); westerly along said road to Fontenelle Dam and the Green River.

Area 139. Pinedale. Beginning where the East Green River Road (Sublette County Road 23-110) intersects Wyoming Highway 351; northerly along said highway to Cora Junction and U.S. Highway 191; easterly along said highway to Pine Creek; northerly up said creek to Summit Lake; easterly to Mt. Helen and the Continental Divide; southerly along said divide to the Middle Fork of Boulder Creek; westerly down said creek to Boulder Creek; westerly down said creek to the New Fork River; southerly down said river to Wyoming Highway 351; westerly along said highway to the East Green River Road (Sublette County Road 23-110).

Area 140. New Fork. Beginning where U.S. Highway 191 crosses Pine Creek in the town of Pinedale; westerly and northerly along said highway to the Green River at Warren Bridge; northerly up said river to Jim Creek; easterly up said creek to the divide between the New Fork River and the Green River; southerly along said divide to the divide between the Green River and Pine Creek; southeasterly along said divide to Summit Lake and the head of Pine Creek; southerly down said creek to U.S. Highway 191.

Area 141. Green River. Beginning where Tosi Creek enters the Green River; westerly up said creek to the Union Pass Road (U.S.F.S. Road 600); northerly and easterly along said road to the Continental Divide; southerly along said divide to Mt. Helen; westerly to Summit Lake and the divide between the Green River and Pine Creek; northwesterly along said divide to the divide between the Green River and the New Fork River; northerly along said divide to the head of Jim Creek; westerly down said creek to the Green River; northerly up said river to Tosi Creek.

Area 142. Piney-Horse Creek. Beginning where the East Green River Road (Sublette County Road 23-110) intersects Wyoming Highway 351; westerly along said road to the Green River; northerly up said river to Cottonwood Creek; westerly up said creek to South Cottonwood Creek; westerly up said creek to the South Fork of South Cottonwood Creek; westerly up said creek to the divide between the Green River and the Greys River; northerly along said divide to the divide between the Hoback River and the Green River; easterly along said divide to U.S. Highway 191 at Hoback Rim; southerly along said highway to the East Green River Road (Sublette County Road 23-110) at Cora Junction; southerly along said road to Wyoming Highway 351.

- Area 143. South Piney. Beginning where LaBarge Creek enters the Green River; westerly up said creek to the divide between the Green River and Greys River; northerly along said divide to the head of the South Fork of South Cottonwood Creek; easterly down said creek to South Cottonwood Creek; easterly down said creek to Cottonwood Creek; easterly down said creek to the Green River; southerly down said river to LaBarge Creek.
- Area 144. Greys River. Beginning at the confluence of Greys River and the Snake River; easterly up the Snake River to Bailey Creek; southerly up said creek to Dry Wash Draw; easterly up said draw to the top of the Greyback Ridge; southerly along said ridge to the divide between the Greys River and the Green River; southerly, westerly and northerly along said divide to the divide between the Greys River and Smith Fork Creek; northerly and westerly along said divide to the divide between the Greys River and Salt River; northerly along said divide to the ridge between Squaw Creek and the Greys River; northeasterly along said ridge to the confluence of Squaw Creek and the Greys River; westerly down said river to the Snake River.
- Area 145. Salt River. Beginning at the Wyoming-Idaho state line on the Snake River; easterly up said river to the Greys River; easterly up said river to the confluence of the Greys River and Squaw Creek; southwesterly from said confluence to the ridge between Squaw Creek and the Greys River; southerly up said ridge to the divide between the Greys River and the Salt River; southerly along said divide to the divide between the Bear River and the Salt River; westerly along said divide to the Wyoming-Idaho state line; northerly along said line to the Snake River.
- Area 146. Fish Creek. Beginning where Kinky Creek enters the Gros Ventre River; northerly down said river to Fish Creek; northerly up said creek to the North Fork of Fish Creek; northerly up said creek to the Moccasin Basin Road (U.S.F.S. Road 30750) at Calf Creek; northerly up said road to the Continental Divide; southerly along said divide to the Union Pass Road (U.S.F.S. Road 600); southerly along said road to the Darwin Ranch Road (U.S.F.S. Road 620); westerly along said road to Kinky Creek; westerly down said creek to the Gros Ventre River.
- Area 148. Teton. Beginning where U.S. Highway 26-287 crosses the Grand Teton National Park boundary east of Moran; northerly along said boundary to the Targhee National Forest boundary at the northwest corner of the park; northerly along said boundary to the Yellowstone National Park boundary; easterly along said boundary to the Continental Divide; southerly and easterly along said divide to Togwotee Pass and U.S. Highway 26-287; westerly along said highway to the Grand Teton National Park boundary.
- Area 149. Targhee. Beginning where Wyoming Highway 22 crosses the Wyoming-Idaho state line; northerly along said line to the southern boundary of Yellowstone National Park; easterly along said boundary to the Caribou-Targhee National Forest boundary; southerly along said boundary to Teton Pass and Wyoming Highway 22; westerly along said highway to the Wyoming-Idaho state line.
- Area 150. Wilson. Beginning where the Caribou-Targhee National Forest boundary crosses Wyoming Highway 22 at Teton Pass; northerly along said boundary to the Grand Teton National Park boundary; northerly and southerly along said boundary to U.S. Highway 191; southerly along said highway to its junction with Wyoming Highway 22; westerly along said highway to Teton Pass.
- Area 151. Fall Creek. Beginning where Wyoming Highway 22 crosses the Snake River; southerly and westerly down said river to the Wyoming-Idaho state line; northerly along said line to Wyoming Highway 22; easterly along said highway to the Snake River.
- Area 152. Lower Hoback. Beginning where U.S. Highway 191 crosses Flat Creek at the north edge of the town of Jackson; due east to the National Elk Refuge boundary; easterly along said boundary to the Bridger-Teton National Forest boundary and the ridge between Twin Creeks and Cache Creek; southeasterly along said ridge and the divide between Flat Creek and Cache Creek to Cache Peak; easterly

along the divide between Flat Creek and Granite Creek to Pyramid Peak; southerly along the divide between the Gros Ventre River and the Hoback River to Steamboat Peak; southerly and westerly along the divide between Shoal Creek and Dell Creek to the Riling Draw road; southerly along said road to the Dell Creek Road; westerly along said road to the Hoback River; westerly down said river to Cliff Creek; southerly up Cliff Creek to the divide between the Greys River and the Hoback River; northwesterly along said divide to the divide between the Greys River and Willow Creek; northerly along said divide to the divide between Willow Creek and Bailey Creek (Greyback Ridge); northerly along said divide to Dry Wash Draw; westerly down said draw to Bailey Creek; northwesterly down said creek to the Snake River; northerly up said river to Wyoming Highway 22; easterly along said highway to U.S. Highway 191; easterly along said highway to Flat Creek at the north edge of the town of Jackson.

- Area 153. Monument Ridge. Beginning at the head of Cliff Creek; northerly down said creek to the Hoback River; southerly up said river to the South Fork of the Hoback River; easterly to the Hoback Rim and the divide between the Hoback River and the Green River; southwesterly along said divide to the divide between the Hoback River and the Greys River; northerly along said divide to the head of Cliff Creek.
- Area 154. Raspberry Ridge. Beginning where U.S. Highway 191 crosses the divide between the Green River and the Hoback River on the Hoback Rim; southwesterly along said divide to a point due east of the confluence of the South Fork of the Hoback River and the Hoback River; due west to the Hoback River; northerly down said river to the Dell Creek road; easterly along said road to the Riling Draw Road; northerly along said road to the divide between Shoal Creek and Dell Creek; northeasterly along said divide to the divide between the Gros Ventre River and the Hoback River at Steamboat Peak; southeasterly along said divide to the divide between the Green River and the Hoback River at Hodges Peak; southerly along said divide to U.S. Highway 191.
- Area 155. Crystal Peak. Beginning at the National Elk Refuge boundary at the north edge of the town of Jackson; northeasterly along said boundary to the Gros Ventre River; easterly up said river to Kinky Creek; easterly up said creek to the Darwin Ranch Road (U.S.F.S. Road 620); easterly along said road to the divide between the Gros Ventre River and the Green River; southwesterly along said divide to the divide between the Gros Ventre River and the Hoback River at Hodges Peak; westerly along said divide to the divide between Granite Creek and Flat Creek at Pyramid Peak; westerly along said divide to the divide between Flat Creek and Cache Creek at Cache Peak; northerly along said divide to the divide between Twin Creeks and Cache Creek at Jackson Peak; westerly along said divide to the National Elk Refuge boundary; westerly along said boundary to the town of Jackson.
- Area 156. Spread Creek. Beginning where the Grand Teton National Park boundary crosses the Gros Ventre River; northerly along said boundary to U.S. Highway 26-287; easterly along said highway to Togwotee Pass and the Continental Divide; southerly along said divide to the Moccasin Basin Road (U.S.F.S. Road 30750); southerly down said road to the North Fork of Fish Creek at Calf Creek; southerly down said creek to Fish Creek; southwesterly down said creek to the Gros Ventre River; westerly down said river to the Grand Teton National Park boundary.
- Area 157. Boysen. All lands within the Bureau of Reclamation's Riverton and Boysen Unit boundaries and those lands within Boysen State Park south of Cottonwood Creek and west of Boysen Reservoir and those lands within Boysen State Park south of U.S. Highway 20-26.
- Area 160. Beaver Creek. Beginning where U.S. Highway 287 intersects the south boundary of the Wind River Reservation; easterly along said boundary to Wyoming Highway 135; southerly along said highway to U.S. Highway 287; northwesterly along said highway to the south boundary of the Wind River Reservation.
- Area 161. St. Mary's Creek. Beginning on Wyoming Highway 72 at the town of Hanna on Wyoming Highway 72; southerly along said highway to U.S. Highway 30; westerly along said highway to

Interstate Highway 80 at Walcott; westerly along said highway to the North Platte River; northerly down said river to the Medicine Bow River; easterly up said river to the Hanna-Leo Road (Carbon County Road 291); southerly along said road to Wyoming Highway 72 at the town of Hanna.

Area 162. Water Dog Lakes. Beginning where U.S. Highway 191 crosses the Green River at Warren Bridge; northwesterly along said highway to the divide between the Hoback River and the Green River (Hoback Rim); northerly along said divide to the divide between the Green River and the Gros Ventre River at Hodges Peak; northeasterly along said divide to the Darwin Ranch Road (U.S.F.S. Road 620); easterly along said road to the Union Pass Road (U.S.F.S. Road 600); southerly and easterly along said road to Tosi Creek; easterly down said creek to the Green River; southerly down said river to U.S. Highway 191.

Area 163. Middle Fork. Beginning at the junction of the Barnum Mountain Road and the Outlaw Cave Access Road west of the town of Barnum; southerly along the Outlaw Cave Access Road to the Middle Fork of the Powder River; easterly down said river to Buffalo Creek; southerly down said creek to the 33 Mile Road (Natrona County Road 110); northwesterly along said road to the Hazelton Road (Washakie County Road 81); northerly along said road to the Barnum Mountain Road; easterly along said road to the Outlaw Cave Access Road.

Area 164. Nowater. Beginning at the junction of U.S. Highway 16 and Bluebank Road (Bureau of Land Management Road 1411); southerly along said road to the Nowater Stock Drive Road; westerly along said road to the Mud Creek Road; southerly along said road to the divide between Nowater Creek and Kirby Creek; westerly along said divide to the head of Walter's Draw; westerly down said draw to the Big Horn River; northerly down said river to Tie Down Gulch; northwesterly up said gulch to U.S. Highway 20; northeasterly along said highway to U.S. Highway 16; easterly along said highway to the Bluebank Road.

Area 165. YU Bench. Beginning at the junction of Wyoming Highway 120 and U.S. Highway 14-16-20; easterly along said highway to the Park-Bighorn County line; southerly along said line to the Lower Greybull Road (Park County Road 3LE); southwesterly along said road to Park County Road 3XQ; southerly and easterly along said road to big Horn County Lane 40-1/2; northeasterly along said road to the Fenton Pass Road (B.L.M. Road 1222); southerly along said road to the divide between the Greybull River and Fifteen Mile Creek; southwesterly along said divide to Wyoming Highway 120; northwesterly along said highway to U. S. Highway 14-16-20.

Area 168. Medicine Butte. Beginning where Interstate Highway 80 crosses the Wyoming-Utah state line; northerly along said line to Wyoming Highway 89; southeasterly along said highway to its junction with Uinta County Road 103; northerly along said road to the Whitney Canyon Road; easterly along said road to the Amoco Sulfur Haul Road; easterly then northerly along said road to Muddy Creek; easterly down said creek to U.S. Highway 189; northerly along said highway to Wyoming Highway 412; southeasterly along said highway to Interstate Highway 80; westerly along said highway to the Wyoming-Utah state line.

Area 169. Tisdale Mountain. Beginning where Interstate Highway 25 crosses the South Fork of the Powder River; southeasterly along said highway to the Midwest interchange and the Smoky Gap Road (Natrona County Road 115); westerly along said road to the Dead Horse Road (Natrona County Road 114); southwesterly along said road to the Wild Horse Trail Road (Natrona County Road 113); westerly along said road to the 33 Mile Road (Natrona County Road 110); northwesterly along said road to the Willow Creek Road (Natrona County Road 111); northeasterly along said road to the Lone Bear Road (Natrona County Road 112); southerly along said road to Willow Creek; northwesterly down said creek to the South Fork of the Powder River; northerly down said river to Interstate 25.

Area 170. Riverview. All non-Indian owned fee title lands within the following described area: Beginning where Wyoming Highway 789 crosses the Big Wind River near the City of Riverton;

northwesterly up said river to Diversion Dam and the southern Riverton Reclamation Unit boundary; easterly, southerly, and northeasterly along said boundary to the Boysen State Park boundary south of Wyoming Highway 789; southerly, easterly, then northerly along said boundary to the eastern boundary of the Wind River Reservation; southerly, then westerly along said boundary to Wyoming Highway 135; northwesterly along said highway to Wyoming Highway 136; northwesterly along said highway to Wyoming Highway 789; northwesterly along said highway to the Big Wind River near the City of Riverton.

Area 171. Crowheart Butte. All non-Indian owned fee title lands within the exterior boundaries of the Wind River Reservation; excluding Deer Hunt Areas 157 and 170, those areas of the Spence and Moriarity Wildlife Management Area that lie east of the East Fork of the Wind River, and those lands within Hot Springs County.

WYOMING GAME AND FISH COMMISSION

By:

Richard Klouda, Presiden

Dated: April 22, 2014

## **DRAFT 4-22-14.10**

### WYOMING GAME AND FISH COMMISSION

### **CHAPTER 6**

### **DEER HUNTING SEASONS**

**Section 1. Authority.** This regulation is promulgated by authority of W.S.  $\S 23-1-302$ ,  $\S 23-1-703$  and  $\S 23-2-104$ .

Section 2. Hunting Seasons Established. There shall be open seasons during 2013 for the hunting of deer as set forth in this Chapter and in accordance with Chapter 2, General Hunting Regulation-

# Section 32. Regular Hunting Seasons.

Hunt areas, season dates and limitations.

Hunt		Dates of	f Seasons	Limited		
Area	Type	Opens	Closes	Quota	<u>License</u>	Limitations
1		Nov. 1	Nov.		General	General license; antlered
			<del>22</del> 21			Antlered deer off private land;
						any deer on private land
1, 2 <u>, 3</u>	8	Nov. 1	Nov.	800	Limited	Limited quota licenses; doe
			<del>22</del> <u>21</u>	<u>1200</u>	<u>quota</u>	<b><u>Doe</u></b> or fawn white-tailed deer
						valid on private land
$\frac{1}{1}$ , $\frac{2}{1}$	6	Nov. 1	Nov.	<del>25</del> <u>50</u>	<b>Limited</b>	Limited quota licenses;doe Doe
			<del>22</del> <u>21</u>		<u>quota</u>	or fawn valid on private land
2		Nov. 1	Nov.		General	General license; antlered
			<del>22</del> 21			Antlered deer off private land;
						any deer on private land
3		Nov. 1	Nov.		General	General license; antlered
			<del>22</del> <u>21</u>			Antlered deer off private land;
						any deer on private land
1, 2, 3	6	Nov. 1	Nov. 22	<del>25</del>		Limited quota licenses; doe or
						fawn valid on private land
4		Nov. 1	Nov. 20		General	General license; antlered
						Antlered deer off private land;
						any deer on private land except
						the lands of the State of
						Wyoming's Ranch A property
						shall be closed
<u>4</u>	6	Nov. 1	Nov. 20	150	<u>Limited</u>	Limited quota licenses; doe
					<u>quota</u>	<u><b>Doe</b></u> or fawn valid on private
						land
5		Nov. 1	Nov. 20		<u>General</u>	General license; antlered
						Antlered deer off private land;
						any deer on private land
<u>5</u>	6	Nov. 1	Nov. 20	25	<u>Limited</u>	Limited quota licenses; doe
					<u>quota</u>	<u>Doe</u> or fawn
6		Nov. 1	Nov. 20		<u>General</u>	General license; antlered
						Antlered deer off private land;

Hunt		Dates of	f Seasons	Limited		
Area	Type	Opens	Closes	Quota	<u>License</u>	Limitations
						any deer on private land
6, 9	6	Nov. 1	Nov. 20	<del>25</del> 10	Limited	Limited quota licenses;
					quota	doe <b>Doe</b> or fawn valid <del>in those</del>
						portions of Area 6 and Area 9
						east of U.S. Highway 85
7		Oct. 1	Oct. 15		General	General license; antlered
						Antlered mule deer or any
						white-tailed deer

Hunt		Dates of	f Seasons	Limited		
Area	Type	Opens	Closes	Quota	License	Limitations
8		Oct. 1	Oct. 15		General	General license; antlered
						Antlered mule deer or any
						white-tailed deer
9		Oct. 1	Oct. 15		<u>General</u>	General license; antlered
						Antlered mule deer or any
						white-tailed deer
10		Oct. 1	Oct. 7		<u>General</u>	General license; antlered
						<u>Antlered</u> mule deer three (3)
						points or more on either antler
10.11		0 1	<b>.</b>	<b>7</b> 00		or any white-tailed deer
10, 11,	3	Oct. 1	Nov. 30	<del>500</del>	<u>Limited</u>	Limited quota licenses; any
12, 13,				<u>400</u>	<u>quota</u>	Any white-tailed deer
14 <del>, 15</del>	0	0 . 1	N. 20	<b>700</b>		X
<u>10, 11,</u>	8	Oct. 1	Nov. 30	<del>500</del>	<u>Limited</u>	Limited quota licenses; doe
<u>12, 13,</u>				<u>300</u>	<u>quota</u>	<b><u>Doe</u></b> or fawn white-tailed deer
14		0 1	0 15		~ ,	
11		Oct. 1	Oct. 15		<u>General</u>	General license; antlered
						Antlered mule deer or any
10		0.4.1	0.4.15		G 1	white-tailed deer
12		Oct. 1	Oct. 15		<u>General</u>	General license; antlered
						Antlered mule deer or any
12		Oct. 16	Nov. 30		C1	white-tailed deer
<u>12</u>		Oct. 16	NOV. 30		<u>General</u>	General license; any Any
12	6	0-4-1	Nov. 30	50	T imaide al	white-tailed deer
<u>12</u>	0	Oct. 1	Nov. 30	50	<u>Limited</u>	Limited quota licenses; doe
13		Oct. 1	Oct. 15		<u>quota</u>	Doe or fawn General license; antlered
13		Oct. 1	Oct. 13		<u>General</u>	Antlered mule deer or any
						white-tailed deer
13		Oct. 16	Nov. 30		General	General license; any Any
13		OCt. 10	1404. 30		General	white-tailed deer
14		Oct. 1	Oct. 15		General	General license; antlered
14		OCt. 1	Oct. 13		General	Antlered mule deer or any
						white-tailed deer
14		Oct. 16	Nov. 30		General	General license; any Any
						white-tailed deer
15		Oct. 1	Oct. 1514		General	General license; antlered
			- · · · · · · · · · · · · · · · · · · ·			Antlered mule
						deer or any white-tailed deer
15	3	Nov. 1	Nov. 30	275	Limited	Any white-tailed deer
					quota	
15	3	Dec. 1	Dec. 31			Unused Area 15 Type 3
						licenses valid for antlerless
						white-tailed deer
<u>15</u>	6	Oct. 1	Oct.	<del>25</del> 350	Limited	Limited quota licenses; doe Doe
			15 <u>Dec. 31</u>		quota	or fawn
<u>15</u>	8	Oct. 1	Dec. 31	250	Limited	Doe or fawn white-tailed deer
					quota	
<del>-16</del>		Oct. 1	Oct. 15			General license; antlered mule
						deer or any white tailed deer
	2	Nov. 1	Dec. 31	<del>-50</del>		Limited quota licenses; any deer

Hunt		Dates of	f Seasons	Limited		
Area	Type	Opens	Closes	Quota	<u>License</u>	Limitations
						valid east of U.S. Highway 85
	<del>-6</del>	Nov. 1	Dec. 31	<del>-100</del>		Limited quota licenses; doe or
						fawn valid east of U.S. Highway
						<del>85</del>
<del>16, 55</del>	3	Nov. 1	Nov. 30	<del>150</del>		Limited quota licenses; any
						white tailed deer
		Dec. 1	Dec. 31			Unused Area 16, 55 Type 3
						licenses valid for doe or fawn
						white tailed deer
	8	Nov. 1	Dec. 31	<del>150</del>		Limited quota licenses; doe or
						fawn white tailed deer
17		Oct. 1	Oct. 20		General	General license; antlered
						Antlered mule deer or any
						white-tailed deer
<u>17</u>		Nov. 1	Nov. 30		General	General license; any Any
						white-tailed deer
<u>17</u>	8	Oct. 1	Nov. 30	200	<b>Limited</b>	Limited quota licenses; doe
					quota	<b><u>Doe</u></b> or fawn white-tailed deer

Hunt		Dates of	Seasons	Limited		
Area	Type	Opens	Closes	Quota	License	Limitations
18		Oct. 1	Oct. 20		General	General license; antlered
						Antlered mule deer or any
						white-tailed deer
	6	Oct. 1	Oct. 20	<del>50</del>		Limited quota licenses; doe or
						fawn valid on private land
<u>18</u>	<u>8</u>	Oct. 1	Nov. 30	<u>50</u>	Limited	Doe or fawn white-tailed
					<u>quota</u>	deer valid on private land
19		Oct. 1	Oct. 20		<u>General</u>	General license; antlered
						Antlered mule deer or any
						white-tailed deer
<u>19</u>		Nov. 1	Nov. 15		<u>General</u>	General license; any Any
						white-tailed deer
19, 20	6	Oct. 1	Oct.	25	<b>Limited</b>	Limited quota licenses; doe
			<u>3120</u>		<u>quota</u>	<u>Doe</u> or fawn valid on private
						land
20		Oct. 1	Oct. 20		General	General license; antlered
						Antlered mule deer or any
•		N7 1	N. 15			white-tailed deer
<u>20</u>		Nov. 1	Nov. 15		<u>General</u>	General license; any Any
21		0 . 1	0 . 15		G 1	white-tailed deer
21		Oct. 1	Oct. 15		<u>General</u>	General license; antlered
						Antlered mule deer or any white-tailed deer
22	1	0-4 1	Oct. 14	600	T imited	
22	1	Oct. 1	Oct. 14		<u>Limited</u>	Limited quota licenses;
				<u>400</u>	<u>quota</u>	antlered Antlered mule deer or any white-tailed deer
22	3	Oct. 1	Nov. 30	<del>100</del> 50	Limited	Limited quota licenses;
<u>22</u>	3	Oct. 1	100.30	10030	quota	any Any white-tailed deer
	6	Oct. 1	Oct. 14	100	quota	Limited quota licenses; doe or
	O	Oct. 1	Oct. 14	100		fawn
22	8	Oct. 1	Nov. 30	10025	Limited	Limited quota licenses; doe
	Ü	000.1	1107.50	100 <u>20</u>	quota	<b>Doe</b> or fawn white-tailed deer
23		Oct. 1	Oct. 14		General	General license; antlered
						Antlered deer off private
						land, any deer on private land
<u>23</u>		Nov. 1	Nov. 30		General	General license; any Any
						white-tailed deer
23, 26	3	Nov. 1	Nov. 30	100	Limited	Limited quota licenses; any
					quota	Any white-tailed deer
23, 26	6	Oct. 1	Dec. 15	<del>1,500</del> <b>1700</b>	Limited	Limited quota licenses; doe
					<u>quota</u>	<u><b>Doe</b></u> or fawn valid on private
						land
24		Oct. 15	Oct. 31		<u>General</u>	General license; antlered
						Antlered deer off private
						land, any deer on private land
<u>24</u>		Nov. 1	Nov. 30		<u>General</u>	General license; any Any
						white-tailed deer
<u>24</u>		Dec. 1	Dec. 15		General	General license; antlerless
	_					Antlerless white-tailed deer
<u>24</u>	3	Nov. 1	Nov. 30	<del>300</del> 150	Limited	Limited quota licenses; any
					<u>quota</u>	Any white-tailed deer

Hunt		Dates of	Seasons	Limited		
Area	Type	Opens	Closes	Quota	License	Limitations
<u>24</u>	6	Sep. 1	Dec. 15	<del>600</del> <u>400</u>	<u>Limited</u> <u>quota</u>	Limited quota licenses; doeDoe or fawn valid on private land
<u>24</u>	8	Sep. 1	Dec. 15	Unlimited	<u>Limited</u> <u>quota</u>	Doe or fawn white-tailed deer
25		Oct. 15	Oct. 31		General	General license; antlered Antlered mule deer or any white-tailed deer
26		Oct. 1	Oct. 14		General	General license; antlered Antlered deer off private land, any deer on private land
<u>26</u>		Nov. 1	Nov. 30		General	General license; any Any white-tailed deer
27		Oct. 15	Oct. 31		<u>General</u>	General license; any Any deer
<u>27</u>		Nov. 1	Nov. 30		General	General license; any Any white-tailed deer
<u>27</u>		Dec. 1	Dec. 31 <u>15</u>		General	General license; antlerless Antlerless white-tailed deer
<u>27</u>	8	Sep. 1	Sep. 30	1200	<u>Limited</u> <u>quota</u>	Limited quota licenses; doe  Doe or fawn white-tailed deer valid on private land
<u>27</u>	8	Oct. 15	Dec. 31 <u>15</u>			Unused Area 27 Type 8 licenses valid in the entire area
28		Oct. 15	Oct. 31		General	General license; antlered Antlered mule deer or any white-tailed deer
29		Oct. 1	Oct. 14		General	General license; antlered  Antlered deer off private land, any deer on private land
<u>29</u>		Nov. 1	Nov. 15		General	General license; any Any white-tailed deer
<u>29</u>		Nov. 16	Dec. 31 <u>15</u>		General	General license; antlerless Antlerless white- tailed deer
<u>29</u>	8	Sep. 1	Sep. 30	700	<u>Limited</u> <u>quota</u>	Limited quota licenses; doe  Doe or fawn white-tailed deer valid on private land north of Crazy Woman Creek
<u>29</u>	8	Oct. 1	Dec. 31 <u>15</u>			Unused Area 29 Type 8 licenses valid in the entire area
30		Oct. 15	Oct. 31		General	General license; any Any deer
30		Nov. 1	Nov. 30		General	General license; any Any white-tailed deer
<u>30</u>		Dec. 1	Dec. 31 <u>15</u>		General	General license; antlerless Antlerless white- tailed deer
<u>30</u>	8	Sep. 1	Sep. 30	<del>700</del> <u>500</u>	Limited	Limited quota licenses;

Hunt		Dates of	Seasons	<b>Limited</b>		
Area	Type	Opens	Closes	Quota	<u>License</u>	Limitations
					quota	doeDoe or fawn white-tailed
						deer valid on private land
<u>30</u>	8	Oct. 15	Dec.			Unused Area 30 Type 8
			<del>31</del> 15			licenses valid in the entire
						area
31		Oct. 1	Oct. 10		General	General license; antlered
						Antlered deer
32		Oct. 15	Oct. 31		General	General license; any Any
						deer
<u>32</u>		Nov. 1	Nov. 15		General	General license; any Any
						white-tailed deer
32, 163	8	Oct. 15	Nov. 15	50	Limited	Limited quota licenses; doe
					quota	<b><u>Doe</u></b> or fawn white-tailed deer

33	any Any r antlerless e-tailed deer censes; valid on censes; doe
33         Nov. 1         Nov. 15         General white-tailed deem white-tailed deem white-tailed deem white-tailed deem white-tailed deem white-tailed deem general license; Antlerless white and limited quota limited	any Any r antlerless e-tailed deer censes; valid on censes; doe
Sep. 1   Sep. 30   Sep. 1   Sep. 30   Sep. 1   Sep. 30   Sep. 1   Sep. 30   Sep. 1   Sep. 30   Sep. 1   Sep. 30   Sep. 1   Sep. 30   Sep. 1   Sep. 30   Sep. 1   Sep. 30   Sep. 1   Sep. 30   Sep. 1   Sep. 30   Sep. 1   Sep. 30   Sep. 1   Sep. 30   r antlerless e-tailed deer censes; valid on censes; doe	
33         Nov. 16         Dec. 15         General Seneral S	antlerless e-tailed deer censes; valid on censes; doe
Antlerless white   Sep. 1   Sep. 30   e-tailed deer censes; valid on censes; doe	
33         6         Oct. 15         Dec. 15         50         Limited quota lide doe Doe or fawn private land           33         8         Sep. 1         Sep. 30         500         Limited quota lide quota li	censes; valid on censes; doe
338Sep. 1Sep. 30500Limited quota liquotaLimited quota liquota liquota338Oct. 15Dec. 15Unused Area 33	valid on censes; doe
	censes; doe
33         8         Sep. 1         Sep. 30         500         Limited quota         Limited quota lie poe         Doe or fawn wh valid on private           33         8         Oct. 15         Dec. 15         Unused Area 33	
quotaDoe or fawn wh valid on private338Oct. 15Dec. 15Unused Area 33	
33         8         Oct. 15         Dec. 15         Unused Area 33	ite-tailed deer
33 8 Oct. 15 Dec. 15 Unused Area 33	
<del></del>	
licenses valid in	
34   1   Oct. 15   Oct. 31   <u>250150</u>   <u>Limited</u>   <u>Limited quota li</u>	
quota antlered Antlere	
34   3   Oct. 15   Nov. 30   5035   <u>Limited</u>   <u>Limited quota li</u>	•
quota Any white-tailed	
6 Oct. 15 Oct. 31 50 Limited quota lie	
fawn valid on pr	
of the Bucknum	
(Natrona County	
within the Caspe	<del>er Creek</del>
<del>-</del>	
35 Oct. 15 Oct. 31 General General General icense;	
36 Oct. 15 Oct. 22 General General Icense; Antlered mule of	
points or more o	
or any white-tail	
36   8   Oct. 15   Oct. 22   25   Limited   Limited quota li	
guota Doe or fawn wh	
37 1 Oct. 15 Oct. 31 150 Limited Limited quota li	
quota Any deer	censes, any
37 3 Nov. 1 Nov. 30 15 Limited Limited quota li	censes: anv
quota Any white-tailed	
37         6         Sep. 15         Nov. 15         7525         Limited         Limited quota limited	
guota Doe or fawn val	
one-half (1/2) m	
land	. <i>6</i>
37, 127 8 Sep. 15 Nov. 30 50 Limited quota li	censes; doe or
fawn white taile	
39 Oct. 15 Oct. 25 General General license;	
Antlered deer	
40 Oct. 15 Oct. 31 General General license;	antlered
Antlered deer v	
national forest; a	
national forest	-
40 6 Oct. 15 Oct. 31 10050 Limited Limited quota li	censes; doe
quota Doe or fawn val	
land	-

Hunt		Dates of	Seasons	Limited		
Area	Type	Opens	Closes	Quota	License	Limitations
40	8	Oct. 15	Nov. 30	50	Limited	Limited quota licenses; doe
					<u>quota</u>	<b><u>Doe</u></b> or fawn white-tailed deer
41		Oct. 15	Oct. 24		General	General license; any Any deer
<u>41</u>	3	Nov. 1	Nov. 30	50	Limited	Limited quota licenses; any
					<u>quota</u>	Any white-tailed deer
<u>41</u>	6	Oct. 1	Oct. 31	50	Limited	Limited quota licenses; doe
					<u>quota</u>	<u>Doe</u> or fawn valid on or within
						one-half (1/2) mile of irrigated
						land
41, 47	8	Oct. 1	Nov. 30	<del>150</del> 100	<u>Limited</u>	Limited quota licenses; doe
					<u>quota</u>	<b>Doe</b> or fawn white-tailed deer
46		Oct. 15	Oct. 24		General	General license; antlered
						Antlered deer
47		Oct. 15	Oct. 24		General	General license; any Any deer
		0 1	0 . 21	<b>7</b> 0		×
	6	Oct. 1	Oct. 31	<del>50</del>		Limited quota licenses; doe or
47. 51	2	0 . 15	N. 20	7.5.50	T	fawn valid on private land
47, 51	3	Oct. 15	Nov. 30	<del>75</del> <u>50</u>	<u>Limited</u>	Limited quota licenses; any
<b>5</b> 0		0.4.15	0.4.24		quota	Any white-tailed deer
50		Oct. 15	Oct. 24		<u>General</u>	General license; antlered
51		Oct. 15	Oct. 24		Camanal	Antlered deer
51	6	Oct. 13	Nov. 30	10050	General	General license; any Any deer
51	6	Oct. 1	NOV. 30	<del>100</del> <u>50</u>	<u>Limited</u>	Limited quota licenses; doe  Doe or fawn valid within one
					<u>quota</u>	(1) mile of Shell Creek
<u>51</u>	8	Oct. 1	Nov. 30	10050	Limited	Limited quota licenses; doe
31	8	Oct. 1	1101.30	100 <u>50</u>	quota	<b>Doe</b> or fawn white-tailed deer
52		Oct. 15	Oct. 24		General	General license; any Any deer
32	6	Oct. 13	Nov. 30	25	General	Limited quota licenses; doe or
		Oct. 1	1101.30	23		fawn valid on private land
						north of Crystal Creek
53		Oct. 15	Oct. 31		General	General license;
						antlered Antlered deer
<del>55</del>		Oct. 1	Oct. 11			General license; antlered mule
						deer or any white tailed deer
	6	Oct. 1	Dec. 31	100		Limited quota licenses; doe or
						fawn valid in Goshen County
						and north of the Laramie River
						in Platte County
<del>57</del>		Oct. 1	Oct. 11			General license; antlered mule
						deer or any white tailed deer
	3	Nov. 1	Nov. 30	<del>75</del>		Limited quota licenses; any
						white-tailed deer
	6	Oct. 1	Dec. 31	<del>75</del>		Limited quota licenses; doe or
			:			fawn
	8	Nov. 1	Dec. 31	<del>75</del>		Limited quota licenses; doe or
					-	fawn white tailed deer
59		Oct. 15	Oct. 25		General	General license; antlered
						Antlered mule deer or any
50.00	2	No. 1	N. 20	150	T 224 - 3	white-tailed deer
59, 60,	3	Nov. 1	Nov. 30	150	Limited	Limited quota licenses; any

Hunt		Dates of	Seasons	Limited		
Area	Type	Opens	Closes	Quota	<u>License</u>	Limitations
62, 63,					quota	Any white-tailed deer; all
64						lands within the Curt Gowdy
						State Park, archery only; the
						Wyoming Game and Fish
						Commission's Tom
						Thorne/Beth Williams Wildlife
						Research Center at Sybille
						south of Wyoming Highway
						34 shall be closed
<u>59, 60,</u>	<u>3</u>	Dec. 1	Dec. 31			Unused Area 59, 60, 62, 63, 64
<u>62, 63,</u>						Type 3 licenses valid for doe
<u>64</u>						or fawn white-tailed deer in
						Area 63 and Area 64
<u>59, 60,</u>	8	Nov. 1	Dec. 31	<del>75</del> 125	<b>Limited</b>	Limited quota licenses; doe
<u>62, 63,</u>					<u>quota</u>	<b><u>Doe</u></b> or fawn white-tailed deer;
<u>64</u>						all lands within Curt Gowdy
						State Park, archery only; the
						Wyoming Game and Fish
						Commission's Tom
						Thorne/Beth Williams Wildlife
						Research Center at Sybille
						south of Wyoming Highway
						34 shall be closed

Hunt		Dates of	Seasons	Limited		
Area	Type	Opens	Closes	Quota	License	Limitations
60	1	Oct. 20	Nov. 5	100	<u>Limited</u>	Limited quota licenses;
					<u>quota</u>	antlered Antlered deer on
						national forest, any deer valid off national forest; all lands
						within Curt Gowdy State
						Park, archery only
60	2	Oct. 20	Nov. 5	150	Limited	Limited quota licenses; any
					quota	Any deer valid off national
						forest; all lands within Curt
						Gowdy State Park, archery
<b>60</b>		N. C	N 20			only
<u>60</u>		Nov. 6	Nov. 30			Unused Area 60 Type 1 and
						Type 2 licenses valid for doe or fawn white-tailed deer
						valid off national forest; all
						lands within Curt Gowdy
						State Park, archery only
<u>60</u>	6	Oct. 20	Nov. 30	50	Limited	Limited quota licenses; doe
					<u>quota</u>	<u>Doe</u> or fawn; all lands within
						Curt Gowdy State Park,
<i>C</i> 1		0.4.1	0.4.6		G 1	archery only
61		Oct. 1	Oct. <u>67</u>		General	General license; antlered Antlered mule deer three (3)
						points or more on either antler
						or any white-tailed deer
62		Oct. 15	Oct. 25		General	General license; antlered
						Antlered mule deer or any
						white-tailed deer
62, 63,	6	Oct. 15	Oct. 31	<del>250</del> 100	<b>Limited</b>	Limited quota licenses; doe
64					<u>quota</u>	<b><u>Doe</u></b> or fawn valid on private
(2 (2		Nov. 1	Dec. 31			land Unused Area 62, 63, 64 Type
62, 63, 64	<u>6</u>	NOV. 1	Dec. 31			6 licenses valid for doe or
<del>54</del>						fawn white-tailed deer
63		Oct. 15	Oct. 25		General	General license; antlered
		000.10	000.20		General	Antlered mule deer or any
						white-tailed deer, except the
						Wyoming Game and Fish
						Commission's Tom
						Thorne/Beth Williams
						Wildlife Research Center at Sybille shall be closed
64		Oct. 15	Oct. 25		General	General license; antlered
0-7		001. 13	001. 23		General	Antlered mule deer or any
						white-tailed deer except the
						Wyoming Game and Fish
						Commission's Tom
						Thorne/Beth Williams
						Wildlife Habitat Management
						Area and the Laramie Peak
						Wildlife Habitat Management
						Area north of the Tunnel

Hunt		Dates of	Seasons	Limited		
Area	Type	Opens	Closes	Quota	License	Limitations
						Road (Albany County Road
						727) shall be closed
<u>64</u>	2	Oct. 15	Oct. 25	100	Limited	Limited quota licenses;
					<u>quota</u>	antlered Antlered mule deer
						or any white-tailed deer
65		Oct. 15	Oct. 21		General	General license; antlered
						Antlered mule deer or any
						white-tailed deer
65, 66,	3	Oct. 15	Nov. 30	<del>500</del> 300	Limited	Limited quota licenses; any
88, 89					<u>quota</u>	Any white-tailed deer
65, 66,	8	Oct. 15	Nov. 30	<del>700</del> 400	Limited	Limited quota licenses; doe
<u>88, 89</u>					<u>quota</u>	<b><u>Doe</u></b> or fawn white-tailed deer

Hunt		Dates of	Seasons	Limited		
Area	Type	Opens	Closes	Quota	License	Limitations
66		Oct. 15	Oct. 21		General	General license; antlered
						Antlered mule deer three (3)
						points or more on either antler
						or any white-tailed deer
67						CLOSED
70		Oct. 15	Oct. 21		General	General license; antlered
						Antlered mule deer three (3)
						points or more on either antler
						or any white-tailed deer
<u>70, 74</u>	<u>3</u>	Oct. 1	Nov.	<u>25</u>	Limited	Any white-tailed deer
			<u>30</u>		<u>quota</u>	
<u>70</u>	6	Oct. 15	Nov.	25	<b>Limited</b>	Limited quota licenses; doe
			30		<u>quota</u>	<u><b>Doe</b></u> or fawn valid on private
						land
73		Oct. 15	Oct. 25		General	General license; antlered
						Antlered mule deer or any
						white-tailed deer
74		Oct. 1	Oct. 6 <u>7</u>		General	General license;
						antlered Mule deer mule deer
						three (3) points or more on
						either antler or any white-
						tailed deer
75		Oct. 1	Oct. 6 <u>7</u>		<u>General</u>	General license;
						antlered Antlered mule deer
						three (3) points or more on
						either antler or any white-
						tailed deer
<del>70, 74,</del>	3	Oct. 1	Nov.	25	<b>Limited</b>	Limited quota licenses; any
75, 76,			30		<u>quota</u>	Any white-tailed deer
77						
76		Oct. 1	Oct. <u>67</u>		General	General license;
						antlered Antlered mule deer
						three (3) points or more on
						either antler or any white-
						tailed deer
77		Oct. 1	Oct. <u>67</u>		General	General license; antlered
						Antlered mule deer three (3)
						points or more on either antler
<b>5</b> 0		0 1	0 . 1 :	200		or any white-tailed deer
78	1	Oct. 1	Oct. 14	300	Limited	Limited quota licenses;
					<u>quota</u>	antlered Antlered mule deer
70.70		0 . 1		25		or any white-tailed deer
78, 79,	3	Oct. 1	Nov.	25	Limited	Limited quota licenses; any
80, 81,			30		<u>quota</u>	Any white-tailed deer
161		g .	_	2.5		
<u>78, 79,</u>	8	Sep. 1	Dec.	25	Limited	Limited quota licenses; doe
80, 81,			15		<u>quota</u>	<b><u>Doe</u></b> or fawn white-tailed deer
<u>161</u>	1	0 . 1	0 . 11	200		X
79	1	Oct. 1	Oct. 14	300	<u>Limited</u>	Limited quota licenses;
					<u>quota</u>	antlered mule deer
		j				or any white-tailed deer

Hunt		Dates of	Seasons	<b>Limited</b>		
Area	Type	Opens	Closes	Quota	License	Limitations
80, 83	1	Oct. 1	Oct. 14	200	Limited	Limited quota licenses;
					quota	antlered Antlered mule deer
						or any white-tailed deer
81	1	Oct. 1	Oct. 14	200	<b>Limited</b>	Limited quota licenses;
					<u>quota</u>	antlered Antlered mule deer
						or any white-tailed deer
82		Oct. 1	Oct. 9		General	General license; antlered
						Antlered mule deer three (3)
						points or more on either antler
						or any white-tailed deer
<u>82</u>		Oct. 1	Oct. 14		<b>General</b>	General youth license; any
					<u>youth</u>	<u>Any</u> deer
					<u>license</u>	
84	1	Oct. 1	Oct. 14	75 <u>50</u>	<b>Limited</b>	Limited quota licenses;
					<u>quota</u>	antlered Antlered mule deer
						or any white-tailed deer
87	1	Oct. 15	Oct. 31	<del>50</del> 25	<b>Limited</b>	Limited quota licenses;
					<u>quota</u>	antlered Antlered deer
88		Oct. 15	Oct. 21		General	General license; antlered
						Antlered mule deer or any
						white-tailed deer
<u>88</u>	6	Oct. 15	Nov.	<del>50</del> 25	<b>Limited</b>	Limited quota licenses; doe
			30		<u>quota</u>	<b><u>Doe</u></b> or fawn valid on private
						land
89	1	Oct. 15	Oct. 31	<del>125</del> <u>75</u>	Limited	Limited quota licenses;
					<u>quota</u>	antlered Antlered deer
90	1	Oct. 1	Oct. 31	<del>75</del> <u>50</u>	Limited	Limited quota licenses; any
					<u>quota</u>	<u>Any</u> deer

Hunt		Dates of	Seasons	Limited		
Area	Type	Opens	Closes	Quota	License	Limitations
92		Oct. 15	Oct. 22		General	General license; antlered
						Antlered mule deer three (3)
						points or more on either antler
						or any white-tailed deer
<u>92</u>		<u>Oct. 1</u>	Oct. 22		<u>General</u>	Any deer
			<u>22</u>		<u>youth</u>	
					<u>license</u>	
92, 94,	3	Nov. 1	Nov.	<del>50</del> 25	Limited	Limited quota licenses; any
160			20		<u>quota</u>	Any white-tailed deer
92, 94,	8	Nov. 1	Nov.	<del>100</del> 25	<b>Limited</b>	Limited quota licenses; doe
<u>160</u>			20		<u>quota</u>	<b><u>Doe</u></b> or fawn white-tailed deer
94		Oct. 15	Oct. 22		General	General license; antlered
						Antlered mule deer three (3)
						points or more on either antler
						or any white-tailed deer
<u>94</u>		Oct. 1	Oct. 22		General	Any deer
			<u>22</u>		<u>youth</u>	
					<u>license</u>	
96		Oct. 15	Oct. 22		General	General license; antlered
						Antlered mule deer three (3)

Hunt		Dates of	Seasons	Limited		
Area	Type	Opens	Closes	Quota	<u>License</u>	Limitations
						points or more on either antler
						or any white-tailed deer
<u>96</u>		Oct. 15	Oct.		General	Any deer
			<u>26</u>		<u>youth</u>	
0.7		0 1 7	0 . 22		license	
97		Oct. 15	Oct. 22		<u>General</u>	General license; antlered
						Antlered mule deer three (3) points or more on either antler
						or any white-tailed deer
97		Oct. 15	Oct.		General	Any deer
<u> </u>		<u> </u>	<u>26</u>		youth	1117, 4001
					license	
<u>97</u>	3	Nov. 1	Nov.	25	Limited	Limited quota licenses; any
			30		quota	Any white-tailed deer
<u>97</u>	8	Nov. 1	Nov.	25	Limited	Limited quota licenses; doe
			30		quota	<b><u>Doe</u></b> or fawn white-tailed deer
98		Oct. 15	Oct. 22		General	General license; antlered
						<u>Antlered</u> mule deer three (3)
						points or more on either antler
						or any white-tailed deer,
						archery or muzzle-loading
100		0-4 1	Ont. 15		C1	firearms only
100		Oct. 1	Oct. 4 <u>5</u>		<u>General</u>	General license; antlered Antlered mule deer three (3)
						points or more on either antler
						or any white-tailed deer
100		Oct. 1	Oct. 67		General	General youth license; any
100		001	3 <b>3</b> . 3 <u></u>		youth	Any deer
					license	
101	1	Oct. 15	Oct. 31	50	Limited	Limited quota licenses;
					<u>quota</u>	antlered Antlered deer
102	1	Oct. 15	Oct. 31	400 <u>300</u>	<b>Limited</b>	Limited quota licenses; any
					<u>quota</u>	<u>Any</u> deer
105		Oct. 1	Oct. 31		General	General license; antlered
						Antlered deer valid on
105		N7 1	N. 5		G 1	national forest
<u>105</u>		Nov. 1	Nov. 5		General	General license; any Any deer valid off national forest
105		Nov. 6	Nov.		Canaral	General license; antlerless
<u>105</u>		INOV. O	30		<u>General</u>	Antlerless deer valid off
			30			national forest
105	6	Nov. 1	Nov.	200100	Limited	Limited quota licenses; doe
	-		30	<u></u>	quota	<b>Doe</b> or fawn valid off national
						forest
105,	1	Nov. 1	Nov.	50	Limited	Limited quota licenses;
106,			15		quota	antlered Antlered deer
109						
106		Oct. 1	Oct. 31		General	General license; antlered
						Antlered mule deer or any
100	1					white-tailed deer
<del>109</del>	8	Nov. 15	Nov.	<del>25</del>		Limited quota licenses; doe or

Hunt		Dates of	Seasons	<b>Limited</b>		
Area	Type	Opens	Closes	Quota	License	Limitations
			<del>30</del>			fawn white tailed deer
110		Oct. 15	Nov.		General	General license; antlered
			10			<u>Antlered</u> deer
<u>110,</u>	8	Oct. 15	Dec.	100	<b>Limited</b>	Limited quota licenses; doe
<u>111</u>			31		<u>quota</u>	<u><b>Doe</b></u> or fawn white-tailed deer
Hunt			Seasons	<b>Limited</b>		
Area	Type	Opens	Closes	Quota	<u>License</u>	Limitations
111		Oct. 15	Nov. 10		<u>General</u>	General license;
	_					antlered Antlered deer
<u>111</u>	6	Oct. 15	Nov. 10	25	<u>Limited</u>	Limited quota licenses; doe
					<u>quota</u>	<u>Doe</u> or fawn valid off national forest
<u>111</u>	7	Oct. 1	Nov. 20	25	<b>Limited</b>	Limited quota licenses; doe
					<u>quota</u>	<u>Doe</u> or fawn
112		Oct. 15	Nov. 10		General	General license; antlered
						Antlered deer valid on
						national forest
<u>112</u>		Nov. 1	Nov. 10		<u>General</u>	General license; any Any
						deer valid off national forest
<u>112,</u>	<u>3</u>	<u>Nov. 1</u>	Nov. 30	<u>25</u>	<u>Limited</u>	Any white-tailed deer
<u>113</u>					<u>quota</u>	
112,	6	Oct. 15	Nov. 10	25	<b>Limited</b>	Limited quota licenses; doe
113					<u>quota</u>	<u>Doe</u> or fawn valid off national
						forest
<u>112,</u>	8	Oct. 15	Dec. 31	100	<u>Limited</u>	Limited quota licenses; doe
113					quota	<b>Doe</b> or fawn white-tailed deer
113		Oct. 15	Nov. 10		General	General license; antlered
						Antlered deer valid on
112		Nov. 1	Nov. 10		C	national forest
<u>113</u>					General	General license; any Any deer valid off national forest
114		Oct. 15	Nov. 10		<u>General</u>	General license; antlered
						<u>Antlered</u> deer
115		Sep. 10	Oct. 22		<u>General</u>	General license; antlered
						Antlered deer
116	1	Oct. 15	Oct. 31	75	Limited	Limited quota licenses; any
11.5	2	NT -	N. 20	100==	quota	Any deer
116,	3	Nov. 1	Nov. 30	<del>100</del> <u>75</u>	<u>Limited</u>	Limited quota licenses; any
117,					<u>quota</u>	Any white-tailed deer
118	0	G 1	0-4-14	50	T 224 3	Dec. on Comment 14, 4, 21, 1
<u>116.</u>	<u>8</u>	<u>Sep. 1</u>	Oct. 14	<u>50</u>	<u>Limited</u>	Doe or fawn white-tailed
117, 118					<u>quota</u>	deer valid on private land in
	8	Oct. 15	Nov. 30	100		the Wood River drainage Limited quota licenses; doe
116, 117,	0	OCI. 13	1107. 30	100		or fawn white tailed deer
$\frac{117}{118}$						Unused Area 116, 117, 118
110						Type 8 licenses valid in the
						entire area
117	1	Sep. 15	Oct. 15	50	Limited	Limited quota licenses;
***		50p. 15	330.13		quota	antlered Antlered mule deer
					4	or any white-tailed deer
	1		·	l	1	

Hunt		Dates of	Seasons	<b>Limited</b>		
Area	Type	Opens	Closes	Quota	License	Limitations
118	1	Oct. 15	Oct. 31	40	Limited	Limited quota licenses; any
		<u> </u>			<u>quota</u>	Any deer
119	1	Nov. 1	Nov. 15	100	Limited	Limited quota licenses; any
					<u>quota</u>	<u>Any</u> deer
<u>119</u>	6	Sep. 15	Nov. 15	25	Limited	Limited quota licenses; doe
					<u>quota</u>	<u>Doe</u> or fawn valid on irrigated land
119,	3	Oct. 1	Nov. 30	<u>60<b>40</b></u>	<b>Limited</b>	Limited quota licenses; any
120					<u>quota</u>	Any white-tailed deer
119,	8	Sep. 15	Dec. 15	350 <u>100</u>	<b>Limited</b>	Limited quota licenses;
120					<u>quota</u>	doe Doe or fawn white-tailed
						deer
120	1	Nov. 1	Nov. 15	<del>75</del> <u>50</u>	<u>Limited</u>	Limited quota licenses; any
					<u>quota</u>	Any deer
<u>120</u>	6	Sep. 15	Nov. 15	<del>50</del> 25	<u>Limited</u>	Limited quota licenses; doe
					<u>quota</u>	<u><b>Doe</b></u> or fawn valid on private
						land
121		Nov. 1	Nov. 10		<u>General</u>	General license; any Any
	<u> </u>					deer
<u>121</u>		Nov. 11	Nov. 30		General	General license; antlerless
						Antlerless deer
<u>121</u>	3	Nov. 1	Nov. 30	<del>100</del> <u>50</u>	Limited	Limited quota licenses; any
					quota	Any white-tailed deer
<u>121</u>	6	Oct. 15	Dec. 31	<del>500</del> 400	Limited	Limited quota licenses; doe
			1	_	<u>quota</u>	Doe or fawn
			L			
Hunt		Dates of	Seasons	Limited		
Area	Туре	Opens	Seasons Closes	<del>Limited</del> Quota	<u>License</u>	Limitations
	Туре		Closes Nov.		<u>License</u> <u>General</u>	General license; any Any
Area 122	Туре	Opens Nov. 1	Nov.		General	General license; any Any deer
Area	Туре	Opens	Nov. 10 Nov.			General license; any Any deer General license; antlerless
122 122		Opens Nov. 1 Nov. 11	Nov. 10 Nov. 30	Quota	General General	General license; any Any deer General license; antlerless Antlerless deer
Area 122	<b>Type</b> 3	Opens Nov. 1	Nov. 10 Nov. 30 Nov.		General  General  Limited	General license; any Any deer General license; antlerless Antlerless deer Limited quota licenses; any
Area	3	Opens Nov. 1 Nov. 11 Nov. 1	Nov. 10 Nov. 30 Nov. 30	Quota 50	General  General  Limited quota	General license; any Any deer General license; antlerless Antlerless deer Limited quota licenses; any Any white-tailed deer
122 122		Opens Nov. 1 Nov. 11	Nov. 10 Nov. 30 Nov. 30 Dec.	Quota	General  General  Limited quota Limited	General license; any Any deer General license; antlerless Antlerless deer Limited quota licenses; any Any white-tailed deer Limited quota licenses; doe
Area	3	Opens Nov. 1 Nov. 11 Nov. 1	Nov. 10 Nov. 30 Nov. 30	Quota 50	General  General  Limited quota	General license; any Any deer General license; antlerless Antlerless deer Limited quota licenses; any Any white-tailed deer Limited quota licenses; doe Doe or fawn valid on or
Area	3	Opens Nov. 1 Nov. 11 Nov. 1	Nov. 10 Nov. 30 Nov. 30 Dec.	Quota 50	General  General  Limited quota Limited	General license; any Any deer General license; antlerless Antlerless deer Limited quota licenses; any Any white-tailed deer Limited quota licenses; doe Doe or fawn valid on or within one-half (1/2) mile of
Area	3	Opens Nov. 1 Nov. 11 Nov. 1	Nov. 10 Nov. 30 Nov. 30 Dec.	Quota 50	General  General  Limited quota Limited	General license; any Any deer General license; antlerless Antlerless deer Limited quota licenses; any Any white-tailed deer Limited quota licenses; doe Doe or fawn valid on or within one-half (1/2) mile of irrigated land within the
Area	3	Nov. 1  Nov. 1  Oct. 15	Nov. 10 Nov. 30 Nov. 30 Dec. 31	Quota 50 50400	General  General  Limited quota Limited	General license; any Any deer General license; antlerless Antlerless deer Limited quota licenses; any Any white-tailed deer Limited quota licenses; doe Doe or fawn valid on or within one-half (1/2) mile of irrigated land within the Shoshone River drainage
Area	3	Opens Nov. 1 Nov. 11 Nov. 1	Nov. 10 Nov. 30 Nov. 30 Dec. 31	Quota 50	General  General  Limited quota Limited	General license; any Any deer General license; antlerless Antlerless deer Limited quota licenses; any Any white-tailed deer Limited quota licenses; doe Doe or fawn valid on or within one-half (1/2) mile of irrigated land within the Shoshone River drainage Limited quota licenses; doe or
Area	3	Nov. 1  Nov. 1  Oct. 15	Nov. 10 Nov. 30 Nov. 30 Dec. 31	Quota 50 50400	General  General  Limited quota Limited	General license; any Any deer General license; antlerless Antlerless deer Limited quota licenses; any Any white-tailed deer Limited quota licenses; doe Doe or fawn valid on or within one-half (1/2) mile of irrigated land within the Shoshone River drainage Limited quota licenses; doe or fawn valid on or within one-
Area	3	Nov. 1  Nov. 1  Oct. 15	Nov. 10 Nov. 30 Nov. 30 Dec. 31	Quota 50 50400	General  General  Limited quota Limited	General license; any Any deer General license; antlerless Antlerless deer Limited quota licenses; any Any white-tailed deer Limited quota licenses; doe Doe or fawn valid on or within one-half (1/2) mile of irrigated land within the Shoshone River drainage Limited quota licenses; doe or fawn valid on or within one-half (1/2) mile of irrigated
Area	3	Nov. 1  Nov. 1  Oct. 15	Nov. 10 Nov. 30 Nov. 30 Dec. 31	Quota 50 50400	General  General  Limited quota Limited	General license; any Any deer General license; antlerless Antlerless deer Limited quota licenses; any Any white-tailed deer Limited quota licenses; doe Doe or fawn valid on or within one-half (1/2) mile of irrigated land within the Shoshone River drainage Limited quota licenses; doe or fawn valid on or within one-half (1/2) mile of irrigated land within the Shoshone
Area	3 6	Opens   Nov. 1   Nov. 11   Nov. 1   Oct. 15	Nov. 10 Nov. 30 Nov. 30 Dec. 31	Quota 50 50400	General  General  Limited quota  Limited quota	General license; any Any deer General license; antlerless Antlerless deer Limited quota licenses; any Any white-tailed deer Limited quota licenses; doe Doe or fawn valid on or within one-half (1/2) mile of irrigated land within the Shoshone River drainage Limited quota licenses; doe or fawn valid on or within one-half (1/2) mile of irrigated land within the Shoshone River drainage
Area	3	Nov. 1  Nov. 1  Oct. 15	Closes   Nov.   10   Nov.   30   Nov.   30   Dec.   31     Dec.   31	Quota 50 50400	General  Limited quota  Limited quota  Limited quota	General license; any Any deer General license; antlerless Antlerless deer Limited quota licenses; any Any white-tailed deer Limited quota licenses; doe Doe or fawn valid on or within one-half (1/2) mile of irrigated land within the Shoshone River drainage Limited quota licenses; doe or fawn valid on or within one-half (1/2) mile of irrigated land within the Shoshone River drainage Limited quota licenses; doe  Limited quota licenses; doe
Area	3 6	Opens Nov. 1 Nov. 11 Nov. 1 Oct. 15 Oct. 15	Closes   Nov.   10   Nov.   30   Nov.   30   Dec.   31     Dec.   31	Quota 50 50400	General  Limited quota Limited quota  Limited quota  Limited quota	General license; any Any deer General license; antlerless Antlerless Antlerless deer Limited quota licenses; any Any white-tailed deer Limited quota licenses; doe Doe or fawn valid on or within one-half (1/2) mile of irrigated land within the Shoshone River drainage Limited quota licenses; doe or fawn valid on or within one half (1/2) mile of irrigated land within the Shoshone River drainage Limited quota licenses; doe Doe or fawn white-tailed deer
Area	3 6	Opens   Nov. 1   Nov. 11   Nov. 1   Oct. 15	Closes   Nov.   10   Nov.   30   Nov.   30   Dec.   31     Dec.   31	Quota 50 50400	General  Limited quota  Limited quota  Limited quota	General license; any Any deer General license; antlerless Antlerless deer Limited quota licenses; any Any white-tailed deer Limited quota licenses; doe Doe or fawn valid on or within one-half (1/2) mile of irrigated land within the Shoshone River drainage Limited quota licenses; doe or fawn valid on or within one half (1/2) mile of irrigated land within the Shoshone River drainage Limited quota licenses; doe Doe or fawn white-tailed deer General license; any Any
Area   122   122   122   122   123   123	3 6 7	Opens Nov. 1 Nov. 11 Nov. 1 Oct. 15 Oct. 15 Oct. 15	Closes   Nov.   10   Nov.   30   Nov.   30   Dec.   31   Dec.   31   Oct.   31	Quota  50  50400  450	General  Limited quota Limited quota  Limited quota  Control  Limited quota  Control  Control	General license; any Any deer General license; antlerless Antlerless deer Limited quota licenses; any Any white-tailed deer Limited quota licenses; doe Doe or fawn valid on or within one-half (1/2) mile of irrigated land within the Shoshone River drainage Limited quota licenses; doe or fawn valid on or within one-half (1/2) mile of irrigated land within the Shoshone River drainage Limited quota licenses; doe Doe or fawn white-tailed deer General license; any Any deer
Area	3 6	Opens Nov. 1 Nov. 11 Nov. 1 Oct. 15 Oct. 15	Closes   Nov.   10   Nov.   30   Nov.   30   Dec.   31   Dec.   31   Oct.   31   Dec.   Quota 50 50400	General  Limited quota Limited quota  Limited quota  Limited quota  Limited quota  General	General license; any Any deer General license; antlerless Antlerless deer Limited quota licenses; any Any white-tailed deer Limited quota licenses; doe Doe or fawn valid on or within one-half (1/2) mile of irrigated land within the Shoshone River drainage Limited quota licenses; doe or fawn valid on or within one-half (1/2) mile of irrigated land within the Shoshone River drainage Limited quota licenses; doe Doe or fawn white-tailed deer General license; any Any deer Limited quota licenses; doe	
Area	3 6 7	Opens Nov. 1 Nov. 11 Nov. 1 Oct. 15 Oct. 15 Oct. 15	Closes   Nov.   10   Nov.   30   Nov.   30   Dec.   31   Dec.   31   Oct.   31	Quota  50  50400  450	General  Limited quota Limited quota  Limited quota  Control  Limited quota  Control  Control	General license; any Any deer General license; antlerless Antlerless deer Limited quota licenses; any Any white-tailed deer Limited quota licenses; doe Doe or fawn valid on or within one-half (1/2) mile of irrigated land within the Shoshone River drainage Limited quota licenses; doe or fawn valid on or within one-half (1/2) mile of irrigated land within the Shoshone River drainage Limited quota licenses; doe Doe or fawn white-tailed deer General license; any-Any deer Limited quota licenses; doe Doe or fawn valid on private
Area	3 6 7	Opens Nov. 1 Nov. 11 Nov. 1 Oct. 15 Oct. 15 Oct. 15	Closes   Nov.   10   Nov.   30   Nov.   30   Dec.   31   Dec.   31   Oct.   31   Dec.   Quota  50  50400  450	General  Limited quota Limited quota  Limited quota  Limited quota  Limited quota  General	General license; any Any deer General license; antlerless Antlerless deer Limited quota licenses; any Any white-tailed deer Limited quota licenses; doe Doe or fawn valid on or within one-half (1/2) mile of irrigated land within the Shoshone River drainage Limited quota licenses; doe or fawn valid on or within one-half (1/2) mile of irrigated land within the Shoshone River drainage Limited quota licenses; doe Doe or fawn white-tailed deer General license; any Any deer Limited quota licenses; doe	

Hunt		Dates of	Seasons	<b>Limited</b>		
Area	Type	Opens	Closes	Quota	License	Limitations
124		Nov. 1	Nov. 10		General	General license; any Any deer
<u>124</u>	3	Nov. 1	Nov. 30	50	Limited quota	Limited quota licenses; any Any white-tailed deer
124	6	Oct. 1	Nov. 30	<del>250</del> <u>50</u>	Limited quota	Limited quota licenses; doe <u>Doe</u> or fawn valid on or within one-half (1/2) mile of irrigated land
124	7	Nov. 4 <u>Oct. 1</u>	Nov. 30	<u>250100</u>	<u>Limited</u> <u>quota</u>	Limited quota licenses; doe  Doe or fawn valid west of Wyoming Highway 30 and Bighorn County Road 8, on or within one-half (1/2) mile of irrigated land
<u>124</u>	8	Oct. 1	Nov. 30	<del>200</del> <u>50</u>	<u>Limited</u> quota	Limited quota licenses; doe  Doe or fawn white-tailed deer
125	1	Nov. 1	Nov. 15	100	<u>Limited</u> <u>quota</u>	Limited quota licenses; any Any deer
	6	Sep. 1	<del>Sep.</del> <del>30</del>	25		Limited quota licenses; doe or fawn valid on or within one half (1/2) mile of irrigated land
127		Oct. 15	Oct. 24		<u>General</u>	General license; antlered Antlered deer off private land, any deer on private land
		Oct. 25	Oct. 31			General license; any white tailed deer
<u>127</u>	3	Nov. 1	Nov. 30	15	Limited quota	Limited quota licenses; any Any white-tailed deer
127	6	Sep. 15	Nov. 15	75 <u>25</u>	<u>Limited</u> quota	Limited quota licenses; doe <u>Doe</u> or fawn valid on or within one-half (1/2) mile of irrigated land
128		Oct. 1	Oct. 15		<u>General</u>	General license; antlered Antlered mule deer or any white-tailed deer
<u>128</u>	1	Nov. 1	Nov. 20	50	<u>Limited</u> <u>quota</u>	Limited quota licenses; any Any deer
<u>128</u>	3	Nov. 1	Nov. 20	50	Limited quota	Limited quota licenses; any Any white-tailed deer
	6	Nov. 1	Nov. 20	25		Limited quota licenses; doe or fawn
128	7	Nov. 1	Nov. 20	10025	<u>Limited</u> <u>quota</u>	Limited quota licenses; doe  Doe or fawn valid in Area 128, excluding the Wiggins Fork River, East Fork River and Torrey Creek drainageson private land
Hunt	T	Dates of	•	Limited	T	T ! !44!
Area	Type	Opens	Closes	Quota	License	Limitations
130		Oct. 1	Oct.		General	General license; antlered

Hunt		Dates of	Seasons	Limited		
Area	Type	Opens	Closes	Quota	License	Limitations
			6 <u>7</u>			Antlered mule deer or any white-tailed deer
<u>130</u>	1	Oct. 15	Oct. 31	25	Limited quota	Limited quota licenses; antlered Antlered deer
130	6	Oct. 15	Dec.	75	Limited	Limited quota licenses; doe
			31		<u>quota</u>	<u>Doe</u> or fawn valid on private
						land within Sweetwater
121						County
131		Oct. 1	Oct. 4 <u>5</u>		<u>General</u>	General license; antlered
						Antlered mule deer four (4) points or more on either
						antler or any white-tailed
						deer
		Oct. 1	Oct. 6			General youth license; any
						<del>deer</del>
<u>131</u>	7	Oct. 1	Oct. 31	50	Limited	Limited quota licenses; doe
					quota	<b><u>Doe</u></b> or fawn valid south of
						the Big Island Road
						(Sweetwater County Road 4)
						and west of the Blue Rim
						Road (Sweetwater County
						Road 5) or in that portion of Area 131-within the Farson-
						Eden Irrigation Project
132		Oct. 1	Oct.		General	General license; antlered
132		000.1	<del>11</del> 14		General	Antlered deer three (3) points
			_			or more on either antler
		Oct. 1	Oct. 14			General youth license; any
						deer
132,	7	Oct. 1	Oct. 14	50	<b>Limited</b>	Limited quota licenses; doe
133, 168					<u>quota</u>	<u><b>Doe</b></u> or fawn valid on irrigated land
133		Oct. 1	Oct.		General	General license; antlered
			<del>11</del> 14			Antlered deer three (3)
						points or more on either
						antler
		Oct. 1	Oct. 14			General youth license; any
134		Oct. 1	Oct.		Conorel	General liganese antlared
134		Oct. 1	1114		General	General license; antlered Antlered deer three (3)
			1147			points or more on either
						antler
		Oct. 1	Oct. 14			General youth license; any
						deer
135		Oct. 1	Oct.		<u>General</u>	General license; antlered
			<del>11</del> 14			<u>Antlered</u> deer
		Oct. 1	Oct. 14			General youth license; any deer
138		Sep. 15	Oct. 67		General	General license; antlered
						Antlered mule deer or any
						white-tailed deer

Hunt		Dates of	Seasons	Limited		
Area	Type	Opens	Closes	Quota	<u>License</u>	Limitations
138,	3	Oct. 1	Nov.	50	Limited	Limited quota licenses; any
139,			30		<u>quota</u>	Any white-tailed deer
140,						
142,						
143						
139		Sep. 15	Oct. 67		General	General license; antlered
		1	_			Antlered mule deer or any
						white-tailed deer
140		Sep. 15	Oct. 67		General	General license; antlered
			_			Antlered mule deer or any
						white-tailed deer
141,	1	Oct. 1	Oct. 21	100	Limited	Limited quota licenses;
162	1	J C C C T	OCC. 21	100	quota	antlered Antlered deer
141,	1	Oct. 22	Oct. 31		quota	Unused Area 141, 162 Type 1
162	<b>-</b>	Oct. 22	Oct. 31			licenses valid for antlered
102						deer on national forest
142		Sep. 15	Oct. 67		General	General license; antlered
142		Зер. 13	Oct. <u>01</u>		General	Antlered mule deer or any
						white-tailed deer
143		Cap 15	Oat 67		Camanal	
143		Sep. 15	Oct. 6 <u>7</u>		<u>General</u>	General license; antlered
						Antlered mule deer or any white-tailed deer
1.4.4		0 15	0			
144		Sep. 15	Oct. <u>67</u>		General	General license; antlered
						Antlered mule deer or any
1.45		0 15	0			white-tailed deer
145		Sep. 15	Oct. <u>67</u>		<u>General</u>	General license; antlered
						Antlered mule deer or any
	0	NY 4	T 01	27.60		white-tailed deer
<u>145</u>	8	Nov. 1	Jan. 31	<del>35</del> <u>60</u>	Limited	Limited quota licenses; doe
115		~ 15	0		<u>quota</u>	<b>Doe</b> or fawn white-tailed deer
146		Sep. 15	Oct. <u>67</u>		General	General license; antlered
						Antlered mule deer or any
						white-tailed deer
148		Sep. 15	Oct. 25		<u>General</u>	General license; antlered
						<u>Antlered</u> deer
Hunt	_	Dates of		Limited		<b>**</b> • • •
Area	Type	Opens	Closes	Quota	License	Limitations
149		Sep. 15	Oct. <u>67</u>		General	General license; antlered
						Antlered mule deer or any
						white-tailed deer
150		Sep. 15	Oct. <u>67</u>		<u>General</u>	General license; antlered
						Antlered mule deer or any
						white-tailed deer valid west
						of Wyoming Highway 390
<u>150</u>		Sep. 15	Oct. <u>67</u>		<u>General</u>	General license; antlered
						Antlered mule deer or any
						white-tailed deer valid east
						of Wyoming Highway 390,
						archery only
151		Sep. 15	Oct. <u>67</u>		General	General license;
						antlered mule deer

Hunt		Dates of		Limited		
Area	Type	Opens	Closes	Quota	License	Limitations
						or any white-tailed deer
152		Sep. 15	Oct. 67		General	General license; antlered
						Antlered mule deer or any
						white-tailed deer
153		Sep. 15	Oct. 67		General	General license; antlered
						Antlered mule deer or any
						white-tailed deer
154		Sep. 15	Oct. 67		<u>General</u>	General license; antlered
						Antlered mule deer or any
						white-tailed deer
155		Sep. 15	Oct. 67		<u>General</u>	General license; antlered
						Antlered mule deer or any
						white-tailed deer
156		Sep. 15	Oct. 67		General	General license; antlered
						Antlered mule deer or any
						white-tailed deer
157,	1	Oct. 1	Oct. 31	300	<b>Limited</b>	Limited quota licenses; any
170					<u>quota</u>	<u>Any</u> deer
<u>157,</u>	3	Nov. 1	Nov.	<del>200</del> <u>75</u>	Limited	Limited quota licenses; any
<u>170</u>			30		<u>quota</u>	Any white-tailed deer
<u>157,</u>	6	Oct. 1	Nov.	400	<b>Limited</b>	Limited quota licenses; doe
<u>170</u>			10		<u>quota</u>	<u>Doe</u> or fawn
<u>157,</u>	8	Oct. 1	Oct. 31	<del>325</del> <u>75</u>	<b>Limited</b>	Limited quota licenses; doe
<u>170</u>					<u>quota</u>	<u><b>Doe</b></u> or fawn white-tailed deer
<u>157,</u>	<u>8</u>	Nov. 1	Nov.			Unused Area 157, 170 Type 8
<u>170</u>			30			licenses valid on private land
160		Oct. 15	Oct. 22		General	General license;
						antlered mule deer
						three (3) points or more on
						either antler or any white-
4.60		0.1	0.1			tailed deer
<u>160</u>		<u>Oct. 1</u>	Oct.		General	Any deer
			<u>22</u>		<u>youth</u>	
160	-	0.4.1	0.4.22	25	license	Timited and times and
<u>160</u>	6	Oct. 1	Oct. 22	25	<u>Limited</u>	Limited quota licenses; doe
					<u>quota</u>	<u>Doe</u> or fawn valid on private
161	1	Oct. 1	Oct. 14	50 <b>25</b>	T imited	land  Limited quota licenses;
101	1	Oct. 1	Oct. 14	<del>50</del> 25	<u>Limited</u>	antlered Antlered mule deer
					<u>quota</u>	or any white-tailed deer
163		Oct. 15	Oct. 21		General	General license; antlered
103		OCI. 13	OCt. 21		General	Antlered mule deer or any
						white-tailed deer
<u>163</u>		Nov. 1	Nov.		General	General license; any Any
100		1107.1	15		General	white-tailed deer
164		Oct. 1	Oct. 10		General	General license; any Any
101		000. 1	000.10		General	deer
164	3	Nov. 1	Nov.	25	Limited	Limited quota licenses; any
<del></del>		1,0,1	30	-5	quota	Any white-tailed deer
	6	Oct. 1	Oct. 31	50	94000	Limited quota licenses; doe or
						fawn valid on or within one
L	1	<u> </u>	<u> </u>	L	ı	14 THE TAILS ON OF WITHIN ONC

Hunt		Dates of Seasons		<b>Limited</b>		
Area	Type	Opens	Closes	Quota	<u>License</u>	Limitations
						half (1/2) mile of irrigated
						land

Hunt		Dates of S	Seasons	Limited		
Area	Type	Opens	Closes	Quota	License	Licenses
165	1	Oct. 15	Oct. 31	125	Limited	Limited quota licenses; any
					quota	<u>Any</u> deer
<u>165</u>	3	Oct. 15	Nov.	<del>75</del> <u>50</u>	Limited	Limited quota licenses; any
			30		<u>quota</u>	Any white-tailed deer
<u>165</u>	6	Oct. 15	Oct. 31	75	<b>Limited</b>	Limited quota licenses; doe
					<u>quota</u>	<b><u>Doe</u></b> or fawn valid on private
						land
<u>165</u>	8	Nov. 1	Nov.	<del>100</del> <u>50</u>	<b>Limited</b>	Limited quota licenses; doe
			30		<u>quota</u>	<b>Doe</b> or fawn white-tailed deer
168		Oct. 1	Oct.		General	General license; antlered
			<del>11</del> 14			Antlered deer three (3)
						points or more on either
						<u>antler</u>
		Oct. 1	Oct. 14			General youth license; any
						deer
169		Oct. 15	Oct. 21		<u>General</u>	General license; antlered
						Antlered mule deer or any
						white-tailed deer
<u>169</u>		Nov. 1	Nov.		<u>General</u>	General license; any Any
			15			white-tailed deer
171		Oct. 1	Oct. 31		<u>General</u>	General license; any Any
						deer
<u>171</u>	3	Nov. 1	Nov.	75	<b>Limited</b>	Limited quota licenses; any
			30		<u>quota</u>	Any white-tailed deer
<u>171</u>	6	Oct. 1	Nov.	250	<b>Limited</b>	Limited quota licenses; doe
			30		<u>quota</u>	<u>Doe</u> or fawn

Please see Important Hunting Information section of the Deer Hunting Regulations brochure regarding Chronic Wasting Disease.

**Section 43. Special Archery Seasons.** Hunt Areas listed in this section shall have special archery hunting seasons during the dates specified in this section. Archers shall possess a general deer license or a limited quota deer license in addition to an archery license in order to hunt deer during any special archery season.

Archers with general deer licenses shall only hunt in those Hunt Areas specified in Section 32 as open to hunting with a general license and may take any deer.

Archers with limited quota deer licenses shall only hunt in the hunt area(s) and for the sex and species of deer set forth by the limitations of their license as specified in Section 32 of this Chapter.

Archers with a General or Nonresident Region J deer license can hunt all of Area 64 during the Special Archery Season.

	Dates of Seasons	
Hunt Area	Opens	Closes
37, 120, 127	Aug. 15	Sep. 30
<del>1 36</del> <b>1-15, 17-36</b> , 39-41, 46, 47, 50-53, <del>55, 57, </del> 59-66, 70, 73-84, 87-90, 92, 94,	Sep. 1	Sep. 30
96-98, 100-102, 105, 106, 109-114, 116-119, 121-125, 128, 130-135, 141, 157,		
160-165, 168-171. Curt Gowdy State Park in Area 60 closed.		
138-140, 142-146, 148-156	Sep. 1	Sep. 14

115 Sep. 1 Sep. 9

## Section <u>54</u>. Disabled Hunter Season Extension.

- (a) Any person qualified for and in possession of a Disabled Hunter Permit issued by the Department in accordance with Wyoming Game and Fish-Commission Regulation regulation Chapter 35, Regulation for Disabled Hunter and Disabled Hunter Companion Permits, may hunt deer five (5) days prior to the earliest opening date in the Hunt Area(s) and for the sex and species of deer set forth by the limitations of their license as specified in Section 32 of this Chapter.
- (b) Hunters participating in a disabled hunter season extension shall be in possession of a Disabled Hunter Permit which shall be immediately produced for inspection upon request of an officer authorized to enforce this regulation.

Section 65. Youth Deer Seasons. Youth hunters who possess a full price youth deer license may take any deer during an antlered deer season in the Hunt Area(s) where their license is valid as specified in Section 32 of this Chapter.

### Section 76. Nonresident Region General Deer License Quotas.

- (a) Nonresident region general deer licenses shall only be valid within the specific region for which they are issued and for only those Hunt Areas in the Region as listed in this section.
- (b) Quotas of nonresident region general deer licenses are established for the regions and shall not exceed the numbers specified in this section.

Region	Deer Hunt Areas	Quotas
A	1-6	2,750
В	7-14, 21	<del>1,500</del> <b>1,000</b>
С	17-20, 23, 26, 29, 31	<del>2,200</del> <b>2,100</b>
D	66, 70, 74-77	<del>600</del> <b>400</b>
Е	88, 92, 94, 96-98, 128, 148, 160, 171	600
F	105, 106, 110-115, 121-124, 127	<del>1,450</del> <b>1,250</b>
G	135, 143-145	600
Н	130, 138-140, 142, 146, 149-156	800
J	59, 61-65, 73	<del>1,100</del> <b>900</b>
K	132-134, 168	500
M	35, 36, 39, 40, 164	1,000
R	41, 46, 47, 50-53	<del>1,000</del> <u>7<b>50</b></u>
Т	15 <del>, 16, 55, 57</del>	<del>500</del> <b>400</b>
W	82, 100, 131	900
Y	24, 25, 27, 28, 30, 32, 33, 163, 169	2,000

#### Section 87. Hunt Area Descriptions.

Area and Number.

**Area 1. Crook.** Beginning where Wyoming Highway 112 crosses the Wyoming-Montana state line; southwesterly along said highway to Wyoming Highway 24 in the town of Hulett; southerly along said highway to U.S. Highway 14; westerly along said highway to the Cabin Creek Road (Crook County Road 116); northwesterly along said road to the Oshoto Road (Crook County Road 263); westerly along

said road to the "D" Road (Crook County Road 68); northerly along said road to the Rocky Point Road in Campbell County (Campbell County Road 85); northerly along said road to the Wyoming-Montana state line; easterly along said line to Wyoming Highway 112.

- **Area 2. Bearlodge.** Beginning where Wyoming Highway 112 crosses the Wyoming-Montana state line; easterly along said line to the Wyoming-South Dakota state line; southerly along said line to Interstate Highway 90; westerly along said Interstate Highway to the town of Sundance and U.S. Highway 14; westerly and northerly along said highway to Wyoming Highway 24; northerly along said highway to Wyoming Highway 112 at the town of Hulett; northeasterly along said highway to the Wyoming-Montana state line.
- **Area 3. Keyhole.** Beginning at the intersection of Interstate Highway 90 and U.S. Highway 14 in the town of Sundance; westerly along Interstate Highway 90 to its intersection with the "D" Road; northerly along said road to the Oshoto Road (Crook County Road 263); easterly along said road to the Cabin Creek Road (Crook County Road 116); southerly and easterly along said road to U.S. Highway 14; easterly and southerly along said highway to Interstate Highway 90 at the town of Sundance.
- **Area 4. Sand Creek.** Beginning where Interstate Highway 90 crosses the Wyoming-South Dakota state line; southerly along said line to U.S. Highway 85; southerly along said highway to Wyoming Highway 585; northwesterly along said highway to the town of Sundance and Interstate Highway 90; easterly along said Interstate Highway to the Wyoming-South Dakota state line.
- Area 5. Inyan Kara. Beginning where Interstate Highway 90 crosses Wyoming Highway 585 in the town of Sundance; southeasterly along Wyoming Highway 585 to the Skull Creek Road (Weston County Road 14); westerly along said road to the Green Mountain Road (Weston County Road 11); northerly along said road to the Dry Creek Road (Weston County Road 13); northwesterly along said road to Wyoming Highway 116; southwesterly along said highway to U.S. Highway 16 in the town of Upton; northwesterly along said highway to Interstate Highway 90 at the town of Moorcroft; easterly along said Interstate Highway to Wyoming Highway 585 at the town of Sundance.
- Area 6. Skull Creek. Beginning where U.S. Highway 85 crosses the Wyoming-South Dakota state line; southerly along said line to U.S. Highway 16; northwesterly along said highway to Wyoming Highway 116 in the town of Upton; northeasterly along said highway to the Dry Creek Road (Weston County Road 13); southerly and easterly along said road to the Green Mountain Road (Weston County Road 11); southerly along said road to the Skull Creek Road (Weston County Road 14); easterly along said road to Wyoming Highway 585; southeasterly along said highway to U.S. Highway 85; northerly along said highway to the Wyoming-South Dakota state line.
- **Area 7. South Osage.** Beginning at the junction of U.S. Highway 16 and Wyoming Highway 450; southwesterly along Wyoming Highway 450 to Wyoming Highway 116; northerly along said highway to U.S. Highway 16 in the town of Upton; southeasterly along said highway to Wyoming Highway 450.
- Area 8. Upton-Four Horse. Beginning at the junction of Wyoming Highway 116 and Wyoming Highway 450; westerly along Wyoming Highway 450 to the Keeline Road (U.S.F.S. Road 930); northwesterly along said road to Black Thunder Creek; easterly down said creek to Bacon Creek; northerly up said creek to Newel Prong; northerly up said prong to the Cheyenne River/Belle Fourche River Divide; northeasterly along said divide to the divide between Four Horse Creek and Raven Creek; northwesterly along said divide to the Belle Fourche River; northeasterly down said river to Interstate Highway 90; easterly along said highway to U.S. Highway 16; southeasterly along said highway to Wyoming Highway 116 at the town of Upton; southerly along said highway to Wyoming Highway 450.
- **Area 9. Blacktail Creek.** Beginning where U.S. Highway 16 crosses the Wyoming-South Dakota state line; southerly along said line to the Dewey Road (Weston County Road 2); northwesterly along said road to U.S. Highway 85; southerly along said highway to the Cheyenne River Road (Weston County Road 54); westerly along said road to the Lynch Road (Weston County Road 7A); northerly along

said road to Wyoming Highway 450; northeasterly along said highway to U.S. Highway 16; southeasterly along said highway to the Wyoming-South Dakota state line.

Area 10. Rochelle Hills. Beginning at the junction of Wyoming Highway 59 and Wyoming Highway 450; easterly along Wyoming Highway 450 to the Lynch Road (Weston County Road 7A); southerly along said road to the Weston-Converse County line and the Clareton Road (Converse County Road 39); southerly along said road to the Dull Center Road (Converse County Road 38); easterly along said road to the Converse-Niobrara County line and the North Lance Creek Road (Niobrara County Road 14); easterly and southerly along said road to the Slagle Road (Niobrara County Road 4); southerly along said road to the Cow Creek Road (Niobrara County Road 3); westerly along said road to the Converse-Niobrara County line and the Cow Creek Road (Converse County Road 45); southerly along said road to the Converse-Niobrara County line and the K-Field Road (Niobrara County Road 50); southerly along said road to the Converse-Niobrara County line and the Walker Creek Road (Converse County Road 43); westerly along said road to Dry Creek; westerly up said creek to the Iberlin Ranch Road; northerly along said road to the Thunder Basin National Grassland boundary and U.S.F.S. Road 958C; northwesterly along said road to the East Bill Road (U.S.F.S. Road 958); westerly along said road to the Dull Center Road (Converse County Road 38); westerly along said road to Wyoming Highway 59; northerly along said highway to the junction of Wyoming Highway 59 and Wyoming Highway 450.

Area 11. Mule Creek. Beginning where the Dewey Road (Weston County Road 2) crosses the Wyoming-South Dakota state line; southerly along said line to U.S. Highway 18; westerly along said highway to the Old Highway 85 Road (Niobrara County Road 9); southwesterly along said road to U.S. Highway 85; southerly along said highway to the Wasserburger Road (Niobrara County Road 13); westerly along said road to the North Lance Creek Road (Niobrara County Road 14); northwesterly along said road to the Niobrara-Converse county line and the Dull Center Road (Converse County Road 38); westerly along said road to the Clareton Road (Converse County Road 39); northeasterly along said road to the Converse-Weston county line and the Lynch Road (Weston County Road 7A); northerly along said road to the Cheyenne River Road (Weston County Road 54); easterly along said road to U.S. Highway 85; northerly along said highway to the Dewey Road Weston County Road 2); southeasterly along said road to the Wyoming-South Dakota state line.

Area 12. Hat Creek. Beginning where U.S. Highway 18 intersects the Wyoming-South Dakota state line; southerly along said line to the Wyoming-Nebraska state line; southerly along said line to the Hat Creek Road (Niobrara County Road 64); westerly along said road to U.S. Highway 85; northerly along said highway to Wyoming Highway 270; westerly along said highway to Wyoming Highway 272; northerly along said highway to the North Lance Creek Road (Niobrara County Road 14); northerly along said road to the Wasserburger Road (Niobrara County Road 13); easterly along said road to U.S. Highway 85; northerly along said highway to the Old Highway 85 Road (Niobrara County Road 9); northeasterly along said road to U.S. Highway 18; easterly along said highway to the Wyoming-South Dakota state line.

Area 13. Lusk. Beginning where the Hat Creek Road (Niobrara County Road 64) intersects the Wyoming-Nebraska state line; southerly along said line to U.S. Highway 20; westerly along said highway to the Twenty Mile Creek Road (Converse County Road 46) at the town of Lost Springs; northerly along said road to the Manning Road (Converse County Road 53); easterly along said road to the Twenty Mile Road (Niobrara County Road 23) at the Converse-Niobrara county line; easterly along said road to Wyoming Highway 271; easterly along said highway to Wyoming Highway 270 at the town of Lance Creek; northerly and easterly along said highway to U.S. Highway 85; southerly along said highway to the Hat Creek Road (Niobrara County Road 64); easterly along said road to the Wyoming-Nebraska state line.

**Area 14. Twenty Mile.** Beginning at the junction of Wyoming Highway 59 and the Dull Center Road (Converse County Road 38); easterly along said road to the East Bill Road (U.S.F.S. Road 958); easterly along said road to U.S.F.S. Road 958C; southeasterly along said road to the Iberlin Ranch Road; southerly along said road to Dry Creek; easterly down said creek to the Walker Creek Road (Converse County Road 43); easterly along said road to the Converse-Niobrara county line and the K-Field Road

(Niobrara County Road 50); northerly along said road to the Converse-Niobrara county line and the Cow Creek Road (Converse County Road 45); northerly along said road to the Converse-Niobrara county line and the Cow Creek Road (Niobrara County Road 3); easterly along said road to the Slagle Road (Niobrara County Road 4); northerly along said road to the North Lance Creek Road (Niobrara County Road 14); easterly and southerly along said road to Wyoming Highway 272; southerly along said highway to Wyoming Highway 270; southwesterly along said highway to the town of Lance Creek and Wyoming Highway 271; westerly along said highway to the Twenty Mile Road (Niobrara County Road 23); westerly along said road to the Converse-Niobrara county line and the Manning Road (Converse County Road 53); southwesterly along said road to the Twenty Mile Creek Road (Converse County Road 46); southerly along said road to U.S. Highway 20 at the town of Lost Springs; southwesterly along said highway to Interstate Highway 25; southerly along said highway to the North Platte River; westerly and northerly up said river to Wyoming Highway 59 at the town of Douglas; northerly along said highway to the Dull Center Road (Converse County Road 38).

Area 15. South KeelineSoutheast Wyoming. Beginning where U.S. Highway 20 intersects the Wyoming-Nebraska state line; southerly along said line to the Niobrara Goshen county line trail and road (Goshen County Road 197); westerly along said trail and road to the Cundall Ranch Road (Goshen County Road 235); southwesterly along said road to U.S. Highway 85; northerly along said highway to the Niobrara Goshen county line; westerly along said line to the radar tower and the Radar Tower Road (Goshen County Road 238); westerly along said road to Wyoming Highway 270; southerly along said highway to the Jirch Road (Platte County Road 201); westerly along said road to the Flat Top Road (Platte County Road 121); westerly along said road to the Cedar Top Road (Platte County Road 175); northerly along said road to Spanish Creek; westerly down said creek to Muddy Creek; southerly down said creek to Glendo Reservoir and the North Platte River; northwesterly up said river to Interstate Highway 25; northerly along said highway to U.S. Highway 20 at Orin Junction; easterly along said highway to the Wyoming Nebraska state line.southerly along said line to the Wyoming-Colorado state line; westerly along said line to Interstate Highway 25; northerly along said highway to U.S. Highway 26; easterly along said highway to the North Platte River; northwesterly up said river to Interstate Highway 25; northerly along said highway to U.S. Highway 20; easterly along said highway to the Wyoming-Nebraska state line.

Area 16. Meadowdale/Jay Em. Beginning where U.S. Highway 26 crosses the Wyoming Nebraska state line; westerly along said highway to the North Platte River; up said river to Muddy Creek; northerly up said creek to Spanish Creek; easterly up said creek to the Cedar Top Road (Platte County Road 175); southerly along said road to the Flat Top Road (Platte County Road 121); easterly along said road to the Jireh Road (Platte County Road 201); easterly along said road to Wyoming Highway 270; northerly along said highway to the Radar Tower Road (Goshen County Road 238); easterly along said road to the radar tower and the Niobrara Goshen county line; easterly along said line to U.S. Highway 85; southerly along said highway to the Cundall Ranch Road (Goshen County Road 235); northeasterly along said road to the Niobrara Goshen county line trail and road (Goshen County Road 197); east along said trail and road to the Wyoming Nebraska state line; south along said line to U.S. Highway 26.

**Area 17. Northwest Gillette.** Beginning where the Buffalo Creek Road intersects the Wyoming-Montana state line; southerly along said road to the Beason Road; southerly along said road to the Recluse Road; southerly along said road to U.S. Highway 14-16; southeasterly along said highway to Interstate Highway 90; westerly along said highway to the Powder River; northerly down said river to the Wyoming-Montana state line; easterly along said line to the Buffalo Creek Road.

**Area 18. Campbell.** Beginning where the Rocky Point Road crosses the Wyoming-Montana state line; southerly along said road to the "D" Road; southerly along said road to Interstate Highway 90; westerly along said highway to U.S. Highway 14-16; northerly along said highway to the Recluse Road; northerly along said road to the Beason Road; northerly along said road to the Buffalo Creek Road;

northerly along said road to the Wyoming-Montana state line; easterly along said line to the Rocky Point Road.

- **Area 19. Pumpkin Buttes.** Beginning at the intersection of Interstate Highway 90 and the 4-J Road at the city of Gillette; southerly along said road to Wyoming Highway 50; southwesterly along said highway to Wyoming Highway 192; northwesterly along said highway to the Streeter Road (Johnson County Road 135); northerly along said road to the Powder River; northerly down said river to Interstate Highway 90; easterly along said highway to the intersection of Interstate Highway 90 and the 4-J Road at the city of Gillette.
- **Area 20. Clarkelen.** Beginning at the intersection of Interstate Highway 90 and Wyoming Highway 59 at the city of Gillette; southerly along said highway to Wyoming Highway 387; southwesterly along said highway to Wyoming Highway 50; northeasterly along said highway to the 4-J Road; northeasterly along said road to Interstate Highway 90; easterly along said highway to Wyoming Highway 59.
- Area 21. Thunder Basin. Beginning where Interstate Highway 90 crosses the Belle Fourche River; southwesterly up said river to the divide between Four Horse Creek and Raven Creek; southerly along said divide to the divide between the Cheyenne River and Belle Fourche River; southwesterly along said divide to Newel Prong; southerly down said prong to Bacon Creek; southerly down said creek to Black Thunder Creek; westerly up said creek to the Keeline Road (U.S.F.S. Road 930); southeasterly along said road to Wyoming Highway 450; westerly along said highway to Wyoming Highway 59; northerly along said highway to Interstate Highway 90 at the city of Gillette; easterly along said highway to the Belle Fourche River.
- **Area 22. Douglas.** Beginning where Interstate Highway 25 crosses the North Platte River in the city of Casper; northerly along said highway to Wyoming Highway 259; northerly along said highway to the town of Midwest and Wyoming Highway 387; northeasterly along said highway to Wyoming Highway 59 at Reno Junction; southerly along said highway to the North Platte River at the town of Douglas; westerly up said river to Interstate Highway 25 in the city of Casper.
- **Area 23. Clearmont.** Beginning where the Powder River crosses the Wyoming-Montana state line; southerly up said river to U.S. Highway 14; westerly along said highway to Interstate Highway 90; northwesterly along said highway to the Wyoming-Montana state line; easterly along said line to the Powder River.
- **Area 24. Sheridan.** Beginning where Interstate Highway 90 crosses the Wyoming-Montana state line; southerly along said highway to the Piney Creek interchange and U.S. Highway 87; northwesterly along said highway to Wyoming Highway 193; northwesterly along said highway to South Piney Creek; westerly up said creek to the Bighorn National Forest boundary; northwesterly along said boundary to the Wyoming-Montana state line; easterly along said line to Interstate Highway 90.
- Area 25. Tongue-Goose. Beginning where the Wyoming-Montana state line and the east boundary of the Bighorn National Forest intersect; southeasterly along said boundary to South Piney Creek; southwesterly up said creek to the divide along the Big Horn Mountain range; northwesterly along said divide to U.S. Highway 14 at Granite Pass; northerly along said highway to the Hunt Mountain Road (U.S.F.S. Road 10); northwesterly along said road to U.S. Highway 14A; northwesterly along said highway to the Devils Canyon Road (U.S.F.S. Road 14); northerly along said road to the Sheep Mountain Road (U.S.F.S. Road 11); northerly along said road to the Wyoming-Montana state line; easterly along said line to the east boundary of the Bighorn National Forest.
- **Area 26.** Ucross. Beginning where U.S. Highway 14 crosses the Powder River; southerly up said river to Interstate Highway 90; northwesterly along said highway to U.S. Highway 14; easterly along said highway to the Powder River.

- **Area 27. Buffalo.** Beginning where Wyoming Highway 193 crosses South Piney Creek; southeasterly along said highway to U.S. Highway 87; southeasterly along said highway to Interstate Highway 90; southerly along said highway to Interstate Highway 25; southerly along said highway to the Trabing Road (Johnson County Road 13); westerly along said road to Wyoming Highway 196; southerly along said highway to the Crazy Woman Canyon Road (Johnson County Road 14); westerly along said road to the Bighorn National Forest boundary; northerly along said boundary to South Piney Creek; easterly down said creek to Wyoming Highway 193.
- **Area 28. Hunter Mesa.** Beginning where South Piney Creek crosses the east boundary of the Bighorn National Forest; southerly and westerly along said boundary to the Gold Mine Road (U.S.F.S. Road 452); northerly along said road to the Canyon Creek Road (U.S.F.S. Road 25); northerly along said road to U.S. Highway 16 and the divide along the Big Horn Mountain range at Powder River Pass; northerly along said divide to the head of South Piney Creek; northeasterly down said creek to the east boundary of the Bighorn National Forest.
- **Area 29. Johnson.** Beginning where Interstate Highway 90 crosses the Powder River; southerly up said river to the Streeter Road (Johnson County Road 135); southerly along said road to Wyoming Highway 192; southeasterly along said highway to the West Sussex Oil Field Road at the town of Linch; westerly along said road to old U.S. Highway 87; west from the junction of the West Sussex Oil Field Road and old U.S. Highway 87 to Interstate Highway 25; northerly along said highway to Interstate Highway 90; southeasterly along said highway to the Powder River.
- Area 30. Upper Powder River. Beginning at the junction of the Trabing Road (Johnson County Road 13) and Interstate Highway 25; southerly along Interstate Highway 25 to the point east of the U.S. Highway 196-Mesa Road (Johnson County Road 115) junction; west to the U.S. Highway 196-Mesa Road junction; southwesterly along the Mesa Road to the Mayoworth Road (Johnson County Road 266) at the town of Mayoworth; westerly along said road to the Slip Road (Johnson County Road 67); westerly along said road to the Hazelton Road (Johnson County Road 3); northerly along said road to the Gold Mine Road (U.S.F.S. Road 452); northwesterly along said road to the Bighorn National Forest boundary; easterly and northerly along said boundary to the Crazy Woman Canyon Road (Johnson County Road 14); easterly along said road to Wyoming Highway 196; northerly along said highway to the Trabing Road; easterly along said road to Interstate Highway 25.
- Area 31. Salt Creek. Beginning at the junction of the West Sussex Oil Field Road and Wyoming Highway 192 at the town of Linch; southeasterly along said highway to Wyoming Highway 387; southwesterly along said highway to Interstate Highway 25; northwesterly along said highway to the point on Interstate Highway 25 due west of the junction of old U.S. Highway 87 and the West Sussex Oil Field Road; east from Interstate Highway 25 to the junction of old U.S. Highway 87 and the West Sussex Oil Field Road; easterly along said road to Wyoming Highway 192 at the town of Linch.
- Area 32. Beartrap Creek. Beginning where the Slip Road (Johnson County Road 67) crosses Arch Creek west of the town of Mayoworth; southerly down said creek to Beartrap Creek; southerly down said creek to the North Fork of the Red Fork of the Powder River; southeasterly down said river to the Ken Graves Ranch Road; southerly down said road to the Barnum Road (Johnson County Road 78); southerly along said road to the Barnum Mountain Road; westerly along said road to the Hazelton Road (Washakie County Road 81-Johnson County Road 3); northerly along said road to the Slip Road; southeasterly along said road to Arch Creek.
- **Area 33. Red Fork.** Beginning at the town of Kaycee and Interstate Highway 25; southeasterly along said highway to the South Fork of the Powder River; southerly up said river to Willow Creek; southwesterly up said creek to the Lone Bear Road (Natrona County Road 112); northerly along said road to the Willow Creek Road (Natrona County Road 111); southwesterly along said road to the 33 Mile Road (Natrona County Road 110); northwesterly along said road to Buffalo Creek; northerly down said creek to

the Middle Fork of the Powder River; westerly up said river to the Outlaw Cave Access Road; northerly along said road to the Barnum Road (Johnson County Road 78) at the town of Barnum; northerly along said road to the Ken Graves Ranch Road; northerly along said road to the North Fork of the Red Fork of the Powder River at the Ken Graves Ranch; northwesterly up said river to Beartrap Creek; northwesterly up said creek to Arch Creek; northerly up said creek to the Slip Road (Johnson County Road 67); easterly along said road to the Mayoworth Road (Johnson County Road 266); easterly along said road to the Mesa Road (Johnson County Road 115) at Mayoworth; northeasterly along said road to Wyoming Highway 196; due east from the junction of the Mesa Road and Wyoming Highway 196 to the Interstate Highway 25; southerly along said highway to the town of Kaycee.

Area 34. Natrona. Beginning at the intersection of Interstate Highway 25 and U.S. Highway 20-26 in the city of Casper, westerly along U. S. Highway 20-26 to Natrona County Road 104 at Waltman; northerly along said road to Natrona County Road 103; northwesterly along said road to Natrona County Road 102; northerly along said road to Natrona County Road 101; northeasterly along said road to Badwater Creek; northeasterly along said creek to the divide between Badwater Creek, Deep Creek, and Buffalo Creek; northeasterly along said divide to the divide between the Middle Fork and North Fork of Buffalo Creek; easterly along said divide to the North Fork of Buffalo Creek; northeasterly along said creek to Natrona County Road 109; northeasterly along said road to Washakie County Road 6215; northeasterly along said road to the 33-Mile Road (Natrona County Road 110) at Kidd Flat; southeasterly along said road to Natrona County Road 113; easterly along said road to Natrona County Road 114; northeasterly along said road to Natrona County Road 115; easterly along said road to Wyoming Highway 387; easterly along said highway to Wyoming Highway 259 in the town of Midwest; southerly along said highway to Interstate Highway 25; southerly along said highway to U.S. Highway 20-26 in the city of Casper.

Area 35. Upper Nowood. Beginning at Cottonwood Pass and the Nowood Road; northeasterly along said road to Deep Creek; up said creek to Lost Creek; up said creek to the Cherry Creek Hill Stock Drive Road; northeasterly along said road to the Hazelton Road; southerly along said road to Washakie County Road 6215 at Kidd Flat; southwesterly along said road to Natrona County Road 109; southwesterly along said road to the North Fork of Buffalo Creek; southwesterly along said creek to the divide between the Middle Fork and North Fork of Buffalo Creek; westerly along said divide to the divide between Badwater Creek, Deep Creek and Buffalo Creek; southwesterly along said divide to the Bighorn Trail; westerly along said trail to the Oakie Road (Natrona County Road 101); westerly along said road to Sioux Pass and the Devil's Slide Road; westerly along said road to the divide between Nowood Creek and Badwater Creek; southwesterly then northwesterly along said divide to the Nowood Road at Cottonwood Pass.

**Area 36. Badwater.** Beginning at the town of Shoshoni and U.S. Highway 20-26; westerly along said highway to the east shoreline of Boysen Reservoir; northerly along said shoreline to Boysen Dam and the Wind River; northerly down said river to Gold Creek (excluding Indian tribal trust lands immediately north of U.S. Highway 20-26 near Boysen Reservoir and northeast of Boysen Dam); easterly up Gold Creek to the divide between Buffalo Creek and Badwater Creek on Copper Mountain; easterly along said divide to West Bridger Creek; easterly down said creek to the Kirby Creek Road (Hot Springs County Road 7); northerly along said road to Little V-H Draw; northeasterly up said draw to the Packsaddle Road; southerly along said road to the Bridger Creek Road; northeasterly along said road to the Pine Creek Road at the Gardner Summer Ranch; easterly up said road to the Seaman Ranch Road; easterly, southerly, then easterly along said road to the divide between Nowood Creek and Badwater Creek at Cottonwood Pass; southeasterly then northeasterly along said divide to the Devil's Slide Road; easterly along said road to Sioux Pass and the Oakie Trail (Natrona County Road 101); easterly along said trail to the Big Horn Trail; easterly along said trail to the divide between Badwater Creek, Deep Creek, and the Middle Fork of Buffalo Creek; southwesterly down Badwater Creek to Natrona County Road 101; southwesterly along said road to Natrona County Road 102; southerly along said road to Natrona County Road 103; southeasterly along said road to Natrona County Road 104; southerly along said road to Waltman and U.S. Highway 20-26; westerly along said highway to the town of Shoshoni.

Area 37. Copper Mountain. Beginning at the confluence of the Big Horn River and Walter's Draw; easterly up said draw to the divide between Nowater Creek and Kirby Creek; easterly along said divide to the Murphy Dome-Mud Creek Road (Bureau of Land Management B.L.M. Road 1409); southerly along said road to Wyoming Highway 172 (Black Mountain Road); westerly along said highway to Kirby Creek Road (Hot Springs County Road 7); southeasterly along said road to West Bridger Creek; westerly up said creek to the divide between Buffalo Creek and Badwater Creek; westerly along said divide to the head of Gold Creek; westerly down said creek to the east boundary of the Wind River Reservation; north and west along said boundary to the Big Horn River; northerly down said river to Walter's Draw.

Area 39. Bates Creek. Beginning at the intersection of the Kirby Creek Road (Hot Springs County Road 7) and Wyoming Highway 172 (Black Mountain Road); easterly along said highway to Murphy Dome-Mud Creek Road (Bureau of Land Management B.L.M. Road 1409); northeasterly along said road to the Nowater Stock Drive Road (Bureau of Land Management B.L.M. Road 1404); easterly along said road to the Upper Nowood Road; southerly along said road to the Seaman Ranch Road (Lysite Mountain Road) at Cottonwood Pass; westerly then northerly along said road to the Pine Creek Road; westerly along said road to the Bridger Creek Road at the Gardner Summer Ranch; southwesterly along said road to the Packsaddle Road; northerly along said road to the head of Little V-H draw; southwesterly down said draw to the Kirby Creek Road (Hot Springs County Road 7); northerly along said road to Wyoming Highway 172.

Area 40. Buffalo Creek. Beginning at the intersection of U.S. Highway 16 and the Bluebank Road (Bureau of Land Management B.L.M. Road 1411); northeasterly along said highway to the Canyon Creek Road (U.S.F.S. Road 25); southerly along said road to the Gold Mine Road (U.S.F.S. Road 452); southerly along said road to the Hazelton Road (Big Horn Divide Road); southerly along said road to the Cherry Creek Hill Stock Drive Road; westerly along said road to Lost Creek; northwesterly down said creek to Deep Creek; northerly down said creek to the Upper Nowood Road; southwesterly along said road to the Nowater Stock Drive (Bureau of Land Management B.L.M. Road 1404); northwesterly along said road to the Bluebank Road (Bureau of Land Management B.L.M. Road 1411); northerly along said road to the intersection with U.S. Highway 16.

Area 41. Lower Nowood. Beginning at the intersection of U.S. Highway 16-20 and Wyoming Highway 31 near the town of Manderson; easterly along Highway 31 to the Alkali Road (Bureau of Land ManagementB.L.M. Road 1111) near the town of Hyattville; northerly along said road to the Cold Springs Road (Big Horn County Road 268; Bureau of Land ManagementB.L.M. /U.S.F.S. Road 344); northeasterly along said road to the Bighorn National Forest boundary; southeasterly along said boundary to U.S. Highway 16; westerly along said highway to U.S. Highway 20 (Wyoming Highway 789); southerly along said highway to its junction with the Big Horn Canal three-quarters (3/4) of a mile south of the town of Worland; northerly on said canal to U.S. Highway 16-20; easterly along said highway to Wyoming Highway 31.

**Area 46.** Cloud Peak. Beginning at Granite Pass on U.S. Highway 14 and the divide along the Bighorn Mountain range; southeasterly along said divide to the U.S. Highway 16 at Powder River Pass; westerly along said highway to the Bighorn National Forest Boundary; northerly along said boundary to the Alkali Road (U.S.F.S. Road 338); easterly along said road to the Shell Ranger Station-Paint Rock Lakes Road (U.S.F.S. Road 17); northwesterly along said road to U.S. Highway 14; northerly along said highway to Granite Pass.

**Area 47. Webber Canyon.** Beginning at the junction of U.S. Highway 16-20 and U.S. Highway 14 in the town of Greybull; easterly along U.S. Highway 14 to the Paint Rock Lakes Road (U.S.F.S. Road 17); southeasterly along said road to the Alkali Road (U.S.F.S. Road 338) westerly along said road to the Bighorn National Forest boundary; southeasterly along said boundary to the Cold Springs Road (Big Horn County Road 268; Bureau of Land Management B.L.M./U.S.F.S. Road 344); southwesterly along said road to Wyoming Highway 31; westerly along said highway to U.S. Highway 16-20; northerly along said highway to U.S. Highway 14 in the town of Greybull.

- **Area 50. Upper Shell-Beaver Creek.** Beginning at the Bighorn National Forest boundary and U.S. Highway 14A; easterly along said highway to the Hunt Mountain Road (U.S.F.S. Road 10); southwesterly along said road to U.S. Highway 14; southerly then westerly along said highway to the Bighorn National Forest boundary; northwesterly along said boundary to U.S. Highway 14A.
- **Area 51. Beaver Creek.** Beginning at the Big Horn River in the town of Greybull; northerly down said river to Bear Creek; northeasterly up said creek to the Bighorn National Forest boundary; southeasterly along said boundary to U.S. Highway 14; westerly along said highway to the Big Horn River.
- **Area 52. Crystal Creek.** Beginning at the Big Horn River and U.S. Highway 14A nine (9) miles east of the town of Lovell; easterly along said highway to the Bighorn National Forest boundary; southeasterly along said boundary to Bear Creek; southwesterly down said creek to the Big Horn River; northerly down said river to U.S. Highway 14A.
- **Area 53. Devils Canyon.** Beginning where U.S. Highway 14A crosses the Big Horn River; northerly down said river to the Wyoming-Montana state line; easterly along said line to the Sheep Mountain Road (U.S.F.S. Road 11); southerly along said road to the Devils Canyon Road (U.S.F.S. Road 14); southerly along said road to U.S. Highway 14A; westerly along said highway to the Big Horn River.
- Area 55. Rock Eagle. Beginning where U.S. Highway 26 crosses the Wyoming-Nebraska state line; south along said line to Wyoming Highway 151; westerly along said highway to U.S. Highway 85; northerly along said highway to Wyoming Highway 313; westerly along said highway to the town of Chugwater and Interstate Highway 25; northerly along said highway to U.S. Highway 26; easterly along said highway to the Wyoming Nebraska state line.
- Area 57. Southeast. Beginning at the junction of Wyoming Highway 151 and the Wyoming Nebraska state line; south along said line to the Wyoming Colorado state line; west along said line to Interstate Highway 25; northerly along said highway to the town of Chugwater and Wyoming Highway 313; easterly along said highway to U.S. Highway 85; southeasterly along said highway to Wyoming Highway 151; easterly along said highway to the Wyoming Nebraska state line.
- **Area 59. Little Bear.** Beginning at the junction of Wyoming Highway 211 and Interstate Highway 25 near the town of Chugwater; southerly along Interstate Highway 25 to Wyoming Highway 211 near the city of Cheyenne; northwesterly along said highway to the Horse Creek-Iron Mountain Road (Laramie County Road 106-2-Platte County Road 10); northeasterly along said road to Wyoming Highway 211; northeasterly along said road to Interstate Highway 25.
- **Area 60. Pole Mountain.** Beginning in the city of Laramie and the Rogers Canyon-Ninth Street Road (Albany County Road 17-Laramie County Road 228); northeasterly along said road to Wyoming Highway 211 (Horse Creek-Chugwater Road); southeasterly along said highway to Interstate Highway 25; southerly along said highway to Interstate Highway 80; westerly along said highway to the city of Laramie.
- **Area 61. Harriman.** Beginning at the city of Laramie and Interstate Highway 80; southeasterly along said highway to Interstate Highway 25 near the city of Cheyenne; southerly along said highway to the Wyoming-Colorado state line; west along said line to U.S. Highway 287; northerly along said highway to Interstate Highway 80.
- **Area 62. Iron Mountain.** Beginning at the junction of U.S. Highway 30 and Wyoming Highway 34; northeasterly along Wyoming Highway 34 to the Sybille Canyon Road (Albany County Road 12); easterly along said road to the Bell Ranch Road; southeasterly along said road to the McLees Road (Laramie County Road 103-1); southeasterly along said road to Wyoming Highway 211; southerly along said highway to the Fisher Canyon-Rogers Canyon Road (Laramie County Road 228-1-Albany County

Road 17) at Horse Creek Station; westerly along said road to U.S. Highway 30; northerly along said highway to Wyoming Highway 34.

**Area 63. Richeau.** Beginning at the junction of Wyoming Highway 34 and the Sybille Canyon Road (Albany County Road 12); northeasterly along said highway to Interstate Highway 25; southerly along said highway to Wyoming Highway 211; southwesterly along said highway to Platte County Road 210-Laramie County Road 103; southwesterly along said road to the McLees Road (Laramie County Road 103); westerly along said road to the Bell Ranch Road; northwesterly along said road to the Sybille Canyon Road (Albany County Road 12); southerly and westerly along said road to Wyoming Highway 34.

Area 64. Laramie Peak. Beginning at the junction of Interstate Highway 25 and Wyoming Highway 34; southwesterly along Highway 34 to the Flat Top-Round Top Road west of Morton Pass; northwesterly along said road to the Big Laramie River (at the steel bridge); northerly down said river to the Dodge Ranch Road; northerly along said road to the Garrett Road (Albany County Road 713); northwesterly along said road to the Bear Creek Road (Albany County Road 77); northerly along said road to U.S.F.S. Road 671; northerly and westerly along said road to the Esterbrook Road (Albany County Road 710-Converse County Road 5 and 7-U.S.F.S. Road 653); northeasterly along said road to the Glendo-Esterbrook Road (Ridge Road; Converse County Road 6-Platte County Road 135); easterly along said road to the Glendo Park Road (Platte County Road 17) at the town of Glendo; easterly along said road to the North Platte River; southeasterly down said river to U.S. Highway 26; westerly along said highway to Interstate Highway 25; southerly along said highway to Wyoming Highway 34.

Area 65. South Converse. Beginning at the confluence of Deer Creek and the North Platte River at the town of Glenrock; easterly and southerly down said river to the Glendo Reservoir Dam and the Glendo Park Road (Platte County Road 17); westerly along said road to the town of Glendo and the Glendo-Esterbrook Road (Ridge Road; Platte County Road 135-Converse County Road 6); westerly along said road to the Esterbrook Road (Converse County Road 5 and 7-U.S.F.S. Road 653-Albany County Road 710); southwesterly along said road to the divide between Horseshoe Creek and the North Laramie River; westerly and northerly along said divide to the head of South Fork Creek, a tributary of LaBonte Creek; northeasterly along said creek to U.S.F.S. Road 658; westerly along said road to the Fetterman Road (Albany County Road 61); northerly along said road to the divide between Corduroy Creek and Rocky Ford Creek; westerly along said divide to the divide between LaPrele Creek and the Little Medicine Bow River; westerly along said divide to the Cold Springs Road (Converse County Road 24); southwesterly along said road to U.S.F.S. Road 660; northwesterly along said road to Curry Creek; northwesterly down said creek to Deer Creek; northerly down said creek to the North Platte River at the town of Glenrock.

Area 66. Bates Hole-Hat Six. Beginning at the confluence of Deer Creek and the North Platte River at the town of Glenrock; southerly along said creek to Curry Creek; southeasterly up said creek to U.S.F.S. Road 660; northwesterly along said road to its termination at the Squaw Springs Trail Road; southwesterly along said road to the Bates Creek Road (Natrona County Road 402); southwesterly along said road to the Spring Creek Road; westerly along said road to the Lone Tree Road (Bureau of Land Management B.L.M. Road 3141); southerly along said road to the Shirley Ridge Road (Carbon County Road 2); southwesterly along said road to Wyoming Highway 77; southerly along said highway to the Chalk Mountain Road (Bureau of Land Management B.L.M. 3129); westerly and northerly along said road to the Dry Creek Road (Carbon County Road 103); northwesterly along said road to the south fork of Canyon Creek; westerly and northerly down said fork to Canyon Creek; westerly down said creek to Pathfinder Reservoir and the North Platte River; northerly and easterly down said river to Wolf Creek; southerly up said creek to its head; southerly one and one-eighth (1-1/8) miles to the Casper Mountain area boundary marker; due east two and one-quarter (2-1/4) miles to the west boundary of Star Wallow; southerly along said boundary one and one-half (1-1/2) miles to the switchback of the Circle Drive Road (Natrona County Road 505); southerly along said road to the head of the Clear Fork of Muddy Creek; easterly down said fork to the Casper Mountain area boundary marker; north two (2) miles to the southeast corner of Crimson Dawn Park; northerly and westerly along the east and north boundary of said park to the north entrance road; northerly along said road to the East End Road (Natrona County Road 506);

northeasterly along said road to the head of the East Fork of Elkhorn Creek; northerly down said creek to the lower timberline on Casper Mountain; westerly along said timberline to the Casper Mountain Road (Wyoming Highway 251); northerly along said road to the Casper city limits; easterly and northerly along said city limits to Interstate Highway 25; easterly along said highway to the Cole Creek Road (Wyoming Highway 256); northerly along said highway to the North Platte River; easterly down said river to Deer Creek at the town of Glenrock.

Area 67. Casper Mountain. Beginning where Wolf Creek enters the North Platte River; easterly down said river to Cole Creek Road (Wyoming Highway 256); southerly along said highway to Interstate Highway 25; westerly along said highway to the Casper city limits; southerly and westerly along said city limits to Casper Mountain Road (Wyoming Highway 251); southerly along said road to the lower timberline on Casper Mountain; easterly along said timberline to the East Fork of Elkhorn Creek; southerly up said creek to the East End Road (Natrona County Road 506); southwesterly along said road to the north entrance road to Crimson Dawn Park; southerly along said road to the Crimson Dawn Park boundary; easterly and southerly along said boundary to the southeast corner of the park; southerly to the Clear Fork of Muddy Creek and the Casper Mountain area boundary marker; southwesterly up said creek to the Circle Drive Road (Natrona County Road 505); northerly along said road to the switchback; northerly one and one-half (1-1/2) miles along the west boundary of Star Wallow; west two and one-fourth (2-1/4) miles to the Casper Mountain area boundary marker; northerly to the head of Wolf Creek; northerly down said creek to the North Platte River.

Area 70. Shirley Mountain. Beginning where Wyoming Highway 487 intersects U.S. Highway 30 at the town of Medicine Bow; westerly along U.S. Highway 30 to Wyoming Highway 72; northerly along said highway to the town of Hanna and the Hanna-Leo Road (Carbon County Road 291); northerly along said road to the Medicine Bow River; westerly down said river to Seminoe Reservoir and the North Platte River; northerly down said river to where Canyon Creek enters Pathfinder Reservoir; easterly up said creek to the south fork of Canyon Creek; easterly and southerly up said fork to the Dry Creek Road (Carbon County Road 103); southeasterly along said road to the Chalk Mountain Road (Bureau of Land ManagementB.L.M. Road 3129); easterly and southerly along said road to Wyoming Highway 77; northerly along said highway to the Shirley Ridge Road (Carbon County Road 2); northeasterly along said road to Wyoming Highway 487; southerly along said highway to the intersection with U.S. Highway 30 at the town of Medicine Bow.

Area 73. Boswell. Beginning at the junction of the Marshall Road (Albany County Road 610) and U.S. Highway 30 north of the town of Rock River; northwesterly along said highway to the junction with Wyoming Highway 487 at the town of Medicine Bow; northerly along said highway to the Lone Tree Road (Bureau of Land ManagementB.L.M. Road 3141); northerly along said road to the Spring Creek Road; easterly along said road to the Bates Creek Road (Natrona County Road 402); northeasterly along said road to the Squaw Springs Trail Road; northeasterly along said road to U.S.F.S. Road 660; southeasterly along said road to the Cold Springs Road (Converse County Road 24); easterly along said road to the divide between the Little Medicine Bow River and LaPrele Creek; easterly along said divide to the divide between Corduroy Creek and Rocky Ford Creek; easterly along said divide to the Fetterman Road (Albany County Road 61); southerly along said road to U.S.F.S. Road 658; easterly along said road to South Fork Creek, a tributary to LaBonte Creek; southerly up said creek to the divide between Horseshoe Creek and the North Laramie River; southerly and easterly along said divide to the Esterbrook Road (Albany County Road 710); northeasterly along said road to U.S.F.S. Road 671; easterly and southerly along said road to the Bear Creek Road (Albany County Road 77); southwesterly along said road to the Garrett Road (Albany County Road 713); southeasterly along said road to the Dodge Ranch Road; southerly along said road to the Big Laramie River; southerly up said river to the Round Top-Flat Top Road at the steel bridge; southeasterly along said road to Wyoming Highway 34; southwesterly along said highway to U.S. Highway 30; northwesterly along said highway to the Marshall Road (Albany County Road 610).

- **Area 74. Kyle.** Beginning where U.S. Highway 30 intersects Wyoming Highway 72; southeasterly along said highway to the city of Laramie and Interstate Highway 80; northwesterly along said highway to Wyoming Highway 72; northerly along said highway to U.S. Highway 30.
- Area 75. Four Mile. Beginning at the city of Laramie and Wyoming Highway 130; westerly along said highway to the divide between the Laramie River and the North Platte River; northerly along said divide to Medicine Bow Peak and the divide between the Medicine Bow River and Brush Creek; northeasterly along said divide to the North Brush Creek Road (U.S.F.S. Road 100); northerly along said road to the Sand Lake Road (U.S.F.S. Road 101); northwesterly along said road to the Cedar Pass Road (U.S.F.S. Road 261); southwesterly along said road to U.S.F.S. Road 115; northerly along said road to the Pass Creek Basin Road; northerly along said road to the Pass Creek Road (Carbon County Road 404); northerly along said road to Wyoming Highway 72; northwesterly along said highway to Interstate Highway 80 to the west Elk Mountain interchange; southeasterly along said highway to Wyoming Highway 130.
- **Area 76. Sheep Mountain.** Beginning at the city of Laramie and Wyoming Highway 230; southwesterly along said highway to Wyoming Highway 10 at Woods Landing; southerly along said highway to the Wyoming-Colorado state line; west along said line to Wyoming Highway 230; northeasterly along said highway to U.S.F.S. Road 512; northwesterly along said road to U.S.F.S. Road 543; northerly along said road to Douglas Creek at Keystone; northerly up said creek to the divide between the Laramie River and the North Platte River; northerly along said divide to Wyoming Highway 130; easterly along said highway to Wyoming Highway 230.
- **Area 77. Boulder Ridge.** Beginning at the city of Laramie and U.S. Highway 287; southerly along said highway to the Wyoming-Colorado state line; westerly along said line to Wyoming Highway 10; northerly along said highway to Wyoming Highway 230 at Woods Landing; northeasterly along said highway to U.S. Highway 287.
- Area 78. French Creek. Beginning where Wyoming Highway 130 crosses the divide between the Laramie River and the North Platte River; southerly along said divide to Douglas Creek; southerly down said creek to U.S.F.S. Road 543 at Keystone; southerly along said road to U.S.F.S. Road 512; southeasterly along said road to Wyoming Highway 230; southwesterly along said highway to the Wyoming-Colorado state line; westerly along said line to Wyoming Highway 230; northwesterly along said highway to Wyoming Highway 130; easterly along said highway to the divide between the Laramie River and the North Platte River.
- Area 79. Kennaday Peak. Beginning where Interstate Highway 80 crosses the North Platte River; easterly along said highway to U.S. Highway 30; easterly along said highway to Wyoming Highway 72; southerly along said highway to the Pass Creek Road (Carbon County Road 404); southerly along said road to the Pass Creek Basin Road; southerly along said road to U.S.F.S. Road 115; southerly along said road to the Cedar Pass Road (U.S.F.S. Road 261); northeasterly along said road to the Sand Lake Road (U.S.F.S. Road 101); southeasterly along said road to the North Brush Creek Road (U.S.F.S. Road 100); southerly along said road to the divide between Brush Creek and the Medicine Bow River; southeasterly along said divide to Medicine Bow Peak and the divide between the Laramie River and the North Platte River; southerly along said divide to Wyoming Highway 130; westerly and northerly along said highway to the North Platte River in the town of Saratoga; northerly down said river to Interstate Highway 80.
- **Area 80. Spring Creek.** Beginning at the Continental Divide on Wyoming Highway 70; northerly along said divide to the Rawlins-Sandstone Road; northerly along said road to Sage Creek; northeasterly down said creek to the North Platte River; southerly up said river to the town of Saratoga and Wyoming Highway 130; southerly along said highway to Wyoming Highway 230; southerly along said highway to Wyoming Highway 70 at the town of Riverside; southwesterly along said highway to the Continental Divide.

- **Area 81. Blackhall.** Beginning at the Wyoming-Colorado state line and Wyoming Highway 230; westerly along said line to the Continental Divide; northerly along said divide to Wyoming Highway 70; northeasterly along said highway to Wyoming Highway 230 at the town of Riverside; easterly and southeasterly along said highway to the Wyoming-Colorado state line.
- Area 82. Baggs. Beginning at the junction of Wyoming Highway 789 and the Wyoming-Colorado state line; northerly along said highway to Muddy Creek north of Dad; easterly up said creek to the Muddy Creek Road (Bureau of Land ManagementB.L.M. Road 3306); easterly along said road to Miller Hill Road (Bureau of Land ManagementB.L.M. Road 3328); southeasterly along said road to McCarty Canyon Road (Carbon County Road 503); northeasterly along said road to Sage Creek Road (Carbon County Road 401); southerly along said road to the Continental Divide at Middlewood Hill; southerly along said divide to the Wyoming-Colorado state line; westerly along said line to Wyoming Highway 789.
- **Area 83. Bolten Rim.** Beginning where Wyoming Highway 71 crosses Interstate Highway 80 at the city of Rawlins; easterly along said Interstate to the North Platte River; southerly up said river to Sage Creek; southwesterly up said creek to the Sage Creek Road (Carbon County Road 401); northerly along said road to Wyoming Highway 71; northerly along said highway to Interstate Highway 80.
- Area 84. Atlantic Rim. Beginning where Wyoming Highway 71 crosses Interstate Highway 80 at the city of Rawlins; southerly along said highway to the Sage Creek Road (Carbon County Road 401); southerly along said road to the McCarty Canyon Road (Carbon County Road 503); southwesterly along said road to the Miller Hill Road (Bureau of Land Management B.L.M. Road 3328); northwesterly along said road to the Muddy Creek Road (Bureau of Land Management B.L.M. Road 3306); westerly along said road to Muddy Creek; westerly down said creek to Wyoming Highway 789; northerly along said highway to Interstate Highway 80; easterly along said highway to Wyoming Highway 71.
- **Area 87. Ferris.** Beginning at the junction of U.S. Highway 287 and Interstate Highway 80 at the city of Rawlins; northerly along said highway to Muddy Gap Junction and Wyoming Highway 220; northeasterly along said highway to the Pathfinder Road (Natrona County Road 409); southerly along said road to the Pathfinder Dam service road; southerly along said road to the North Platte River at Pathfinder Dam; southerly up said river to Interstate Highway 80; westerly along said Interstate to U.S. Highway 287.
- Area 88. Kendrick. Beginning where U.S. Highway 20-26 crosses the North Platte River in the city of Casper; southwesterly up said river to the Pathfinder Dam; northerly along the Pathfinder Dam service road to Wyoming Highway 220; westerly along said highway to the Rattlesnake Divide between Eagle Creek and Fish Creek; northerly along said divide to the Oregon Trail Road (Natrona County Road 319) at the top of Ryan Hill (Prospect Hill); northeasterly along said road to the Kendrick Canal at the Iron Creek Oil Field; northerly along said canal to U.S. Highway 20-26; easterly along said highway to the North Platte River.
- Area 89. Rattlesnake. Beginning where the Gas Hills Road (Natrona County Road 212) intersects U.S. Highway 20-26 at the town of Waltman; easterly along said highway to the Kendrick Canal; southerly along said canal to the Oregon Trail Road (Natrona County Road 319) at the Iron Creek Oil Field; southwesterly along said road to the Rattlesnake Divide at Ryan Hill (Prospect Hill); southerly along said divide between Eagle Creek and Fish Creek to Wyoming Highway 220; westerly along said highway to the Dry Creek Road (Natrona County Road 321); northwesterly along said road to the Gas Hills Road (Natrona County Road 212); northeasterly along said road to U.S. Highway 20-26 at the town of Waltman.
- **Area 90. Muskrat.** Beginning where U.S. Highway 26 intersects the Wind River Reservation boundary; easterly along said highway to the town of Waltman and the Gas Hills Road (Natrona County Road 212); southwesterly along said road to the Dry Creek Road (Natrona County Road 321); southeasterly along said road to the divide between Deer Creek and Dry Creek; southwesterly along said divide to Beaver Rim; southwesterly along said rim to the Ore Road; southerly along said road to the Beaver Rim Road

(Bureau of Land Management B.L.M. Road 2401); westerly along said road to the Cedar Rim Draw Road (Bureau of Land Management B.L.M. Road 2301); southwesterly along said road to Wyoming Highway 135 (Sand Draw Road); northerly along said highway to the south boundary of the Wind River Reservation; easterly and northerly along said boundary to its intersection with U.S. Highway 26.

- **Area 92. South Wind River.** Beginning where U.S. Highway 287 crosses the south boundary of the Wind River Reservation; southeasterly along said highway to Wyoming Highway 28; southwesterly along said highway to the Sweetwater River; northwesterly along said river to the divide between the Sweetwater River and Popo Agie River drainages at Sweetwater Gap; westerly along said divide to the Continental Divide on Mt. Nystrom; northwesterly along said divide to the south boundary of the Wind River Reservation; easterly along said boundary to U.S. Highway 287.
- Area 94. Twin Creek. Beginning where Wyoming Highway 28 intersects U.S. Highway 287 south of the city of Lander; southeasterly along U.S. Highway 287 to the Bison Basin Road (Fremont County Road 281 and Bureau of Land Management B.L.M. Road 3221); southerly along said road to the Cyclone Rim Road (Bureau of Land Management B.L.M. Road 3216); westerly along said road to the Red Creek Road (Bureau of Land Management B.L.M. Road 3219); northwesterly along said road to the Sand Creek Road; northwesterly along said road to the Continental Divide Road; westerly along said road to the Oregon Buttes Road (Fremont County Road 445); northerly along said road to Wyoming Highway 28; northeasterly along said highway to U.S. Highway 287.
- Area 96. Green Mountain. Beginning at the junction of U.S. Highway 287 and Wyoming Highway 73; westerly along said highway to the Bairoil Road (Sweetwater County Road 22); westerly along said road to the Wamsutter-Crooks Gap Road (Sweetwater County Road 23); southerly along said road to the Osborne Road (Bureau of Land Management B.L.M. Road 3212); westerly along said road to the Hadsell Road (Bureau of Land Management B.L.M. Road 3217); westerly along said road to the Bison Basin Road (Fremont County Road 281 and Bureau of Land Management B.L.M. Road 3221); northerly along said road to U.S. Highway 287; southeasterly along said highway to Wyoming Highway 73.
- Area 97. Sweetwater Rocks. Beginning at the junction of Wyoming Highway 220 and U.S. Highway 287; westerly along said highway to Wyoming Highway 135; northerly along said highway to the Cedar Rim Draw Road (Bureau of Land Management B.L.M. Road 2301); northeasterly along said road to the Beaver Rim Road (Bureau of Land Management B.L.M. Road 2401); easterly along said road to the Ore Road (Fremont County Road 5) at Beaver Rim; northeasterly along said rim to the divide between Deer Creek and Dry Creek; northeasterly along said divide to the Dry Creek Road (Natrona County Road 321); southeasterly along said road to Wyoming Highway 220; southwesterly along said highway to U.S. Highway 287.
- **Area 98.** Chain Lakes. Beginning at the junction of U.S. Highway 287 and Interstate Highway 80 at the city of Rawlins; westerly along said Interstate to the Wamsutter-Crooks Gap Road (Sweetwater County Road 23); northerly along said road to the Bairoil Road (Sweetwater County Road 22); easterly along said road to Wyoming Highway 73; easterly along said highway to U.S. Highway 287; southerly along said highway to Interstate Highway 80.
- **Area 100. South Wamsutter.** Beginning where Wyoming Highway 789 crosses the Wyoming-Colorado state line; west along said line to the Cow Creek-Powder Wash Road north of Powder Wash, Colorado; northwesterly along said road to the Bitter Creek Road (Sweetwater County Road 19); northwesterly along said road to Interstate Highway 80; easterly along said highway to Wyoming Highway 789 at Creston Junction; southerly along said highway to the Wyoming-Colorado state line.
- **Area 101. Black Butte.** Beginning at the junction of Wyoming Highway 430 and the Wyoming-Colorado state line; northwesterly along said highway to Interstate Highway 80 in the town of Rock Springs; easterly along said interstate to the Bitter Creek Road (Sweetwater County Road 19); southeasterly along said road to Carson Springs Junction and the Cow Creek-Powder Wash Road;

southeasterly along said road to the Wyoming-Colorado state line; westerly along said line to Wyoming Highway 430.

- **Area 102. Aspen Mountain.** Beginning where Interstate Highway 80 crosses the Green River; easterly along said highway to the town of Rock Springs and Wyoming Highway 430; southeasterly along said highway to the Wyoming-Colorado state line; westerly along said line to the Flaming Gorge Reservoir; northerly along the east shore of said reservoir to the Green River; up the east bank of said river to Interstate Highway 80.
- **Area 105. Beartooth.** All of the area within Wyoming north of Clark's Fork River and west of Wyoming Highway 120.
- **Area 106.** Crandall-Sunlight. All of the drainage of Soda Butte Creek outside of Yellowstone National Park; all of the south drainage of Clark's Fork River down to and including Dead Indian Creek drainage.
- **Area 109. Bald Ridge.** All of the drainage of Pat O'Hara Creek, Paint Creek, Trail Creek, Cottonwood Creek, Dry Creek, Newmeyer Creek and Dead Indian Gulch north of the North Fork of the Shoshone River and west of Wyoming Highway 120.
- **Area 110. Grinnell.** All of the north and west drainage of the North Fork of the Shoshone River down to and including the drainage of Clearwater Creek; all of the south drainage of the North Fork of the Shoshone River down to the drainage of Elk Fork Creek.
- **Area 111. Elk Fork.** All of the north drainage of the North Fork of the Shoshone River below the drainage of Clearwater Creek; all of the south drainage of the North Fork of the Shoshone River below and including Elk Fork Creek.
- **Area 112. Ishawooa.** All of the north and west drainage of the South Fork of the Shoshone River up to the drainage of Fall Creek.
- **Area 113. Boulder.** All of the east and south drainage of the South Fork of the Shoshone River up to the drainage of Needle Creek; all of the drainage of Sage Creek and Dry Creek west of Wyoming Highway 120; all of the drainage of Sulphur Creek.
- **Area 114. Wall Mountain.** All of the drainage of the South Fork of the Shoshone River above and including the drainage of Fall Creek on the west side of the South Fork of the Shoshone River, and above and including the drainage of Needle Creek on the east side of the South Fork of the Shoshone River.
- **Area 115. Thorofare.** All of the drainage of the Yellowstone River upstream from Yellowstone Lake and outside of Yellowstone National Park.
- **Area 116. Meeteetse.** All of the Greybull and Wood River drainages off national forest west of Wyoming Highway 120.
  - Area 117. Franc's Peak. All of the Greybull and Wood River drainages on national forest.
- **Area 118. Upper Gooseberry Creek.** All of the drainages of Gooseberry Creek and Little Buffalo Creek located west of Wyoming Highway 120.
- **Area 119. Anchor.** Beginning where the divide between Gooseberry Creek and Grass Creek crosses Wyoming Highway 120; southerly along said highway to the Upper Cottonwood Creek Road (Hot Springs County Road 10); westerly then southerly along said road to the Lake Creek Road; southerly along said road to the Anchor Dam Road at Anchor Reservoir (Owl Creek Road, Hot Springs County Road 1);

southerly along said road to the Wind River Reservation boundary; westerly along said boundary to the divide between Owl Creek and the South Fork of the Wood River; easterly along said divide to the divide between Cottonwood Creek and Gooseberry Creek; northeasterly along said divide to the divide between Gooseberry Creek and Grass Creek; easterly along said divide to Wyoming Highway 120.

Area 120. Hamilton Dome. Beginning at the junction of the Upper Cottonwood Creek Road (Hot Springs County Road 10) and Wyoming Highway 120; southerly along said highway to the town of Thermopolis and the Broadway Street bridge over the Bighorn River; southerly up said river to the Wind River Reservation boundary; westerly, northerly, then westerly along said boundary to the Anchor Dam Road at Anchor Reservoir (Owl Creek Road-Hot Springs County Road 1); northerly and easterly along said road to the Lake Creek Road; northeasterly along said road to the Upper Cottonwood Creek Road (Hot Springs County Road 10); easterly along said road to Wyoming Highway 120; in addition, all non-Indian fee title lands in that portion of Hot Springs County within the exterior boundaries of the Wind River Reservation.

**Area 121. Heart Mountain.** All of the north drainage of the Shoshone River east of Wyoming Highway 120 and west of Wyoming Highway 295; all of the drainage of the Clark's Fork River east of Wyoming Highway 120 and west of Wyoming Highway 295 and Elk Basin Road.

Area 122. Shoshone River. Beginning where the Elk Basin Road (Wyoming Highway 295) crosses the Wyoming-Montana state line; easterly along said line to the Bighorn River; southerly up said river to Horseshoe Bend boat ramp; westerly along the Horseshoe Bend Road to Wyoming Highway 37; southerly along said highway to U.S. Highway 14A; easterly along said highway to the Bighorn River; southerly up said river to Stucco (WyoBen Bentonite Plant); from Stucco south to Bureau of Land ManagementB.L.M. Road 1138; northwesterly along said road to U.S. Highway 310; northerly along said highway to the divide between the Shoshone River and Dry Creek; southwesterly along said divide to the Park-Big Horn county line; southerly along said line to U.S. Highway 14-16-20; westerly along said highway to the town of Cody and the Shoshone River; northeasterly down said river to the Willwood Road (Wyoming Highway 295); northerly along said highway to the Wyoming-Montana state line.

**Area 123. Yellowtail.** Beginning at the Horseshoe Bend boat ramp on the Bighorn River; southerly up said river to U.S. Highway 14A; westerly along said highway to Wyoming Highway 37; northerly along said highway to the Horseshoe Bend Road; easterly along said road to the Horseshoe Bend boat ramp.

Area 124. Emblem. Beginning in the town of Greybull; southerly along U.S. Highway 16-20 to the divide between Antelope Creek and Elk Creek; westerly along said divide to the divide between Elk Creek and Dorsey Creek; westerly along said divide to the divide between Fifteen Mile Creek and the Greybull River; westerly along said divide to Fenton Pass and the Fenton Pass Road (Bureau of Land ManagementB.L.M. Road 1222); northerly along said road to Bighorn County Lane 40 1/2; southwesterly along said road to Park county Road 3XQ; northerly and westerly along said road to the Lower Greybull Road (Park County Road 3LE); northeasterly along said road to the Park-Bighorn county line; northerly along said line to the divide between Dry Creek and the Shoshone River; northeasterly along said divide to U.S. Highway 310 (Wyoming Highway 789); southerly along said highway to Bureau of Land ManagementB.L.M. Road 1138; southeasterly along said road to Stucco (WyoBen Bentonite Plant) and the Big Horn River; southerly up said river to the town of Greybull.

Area 125. Fifteen Mile. Beginning where Wyoming Highway 120 crosses the divide between the Greybull River and Fifteen Mile Creek; northerly and easterly along said divide to the divide between Dorsey Creek and Elk Creek; easterly along said divide to the divide between Elk Creek and Antelope Creek; easterly along said divide to U.S. Highway 16-20; southerly then easterly along said highway to its junction with the Big Horn Canal three (3) miles west of Manderson; southerly along said canal to its junction with Wyoming Highway 20-U.S. Highway 789 three-quarters (3/4) of a mile south of Worland; southwesterly along said highway to Tie Down Gulch; westerly along said gulch to the divide between

Cottonwood Creek and Gooseberry Creek; westerly along said divide to the divide between Gooseberry Creek and Grass Creek; westerly along said divide to Wyoming Highway 120; northwesterly along said highway to the divide between the Greybull River and Fifteen Mile Creek.

**Area 127. Cottonwood.** Beginning where Wyoming Highway 120 crosses the divide between Gooseberry Creek and Grass Creek; easterly along said divide to the divide between Gooseberry Creek and Cottonwood Creek; easterly along said divide to Tie Down Gulch; easterly down said gulch to the Big Horn River; southerly up said river to the Broadway Street bridge at the town of Thermopolis; westerly along said street to Wyoming Highway 120; northwesterly along said highway to the divide between Gooseberry Creek and Cottonwood Creek.

**Area 128. Wind River.** All of the drainage of the Wind River west of the west boundary of the Wind River Reservation and those areas of the Spence and Moriarty Wildlife Habitat Management Area that lie east of the East Fork of the Wind River.

**Area 130. Big Sandy.** Beginning at the town of Farson and U.S. Highway 191; northerly along said highway to the Big Sandy Reservoir Road (Sweetwater County Road 28); easterly along said road to the Big Sandy River at the Big Sandy Reservoir dam; northerly up said river to the Continental Divide; southeasterly along said divide to Mt. Nystrom; easterly from Mt. Nystrom to Sweetwater Gap and the headwaters of the Sweetwater River; southerly down said river to Wyoming Highway 28; southwesterly along said highway to U.S. Highway 191 at the town of Farson.

Area 131. Steamboat. Beginning at the junction of Interstate Highway 80 and Wyoming Highway 372; northwesterly along Wyoming Highway 372 to the Fontenelle Dam Road (Lincoln County Road 313); northerly then easterly along said road to the County Line Road (Sweetwater County Road 52); southerly along said road to the Eighteen Mile Road (Sweetwater County Road 49); northeasterly along said road to U.S. Highway 191; southerly along said highway to U.S. Highway 28; northeasterly along said highway to the Oregon Buttes Road (Sweetwater County Road 74); southerly along said road to the Continental Divide Road; northerly along said road to the Sand Creek Road; easterly along said road to the Red Creek Road (Bureau of Land ManagementB.L.M. Road 3219); southeasterly along said road to the Cyclone Ridge Road (Bureau of Land ManagementB.L.M. Road 3216); easterly along said road to the Hadsell Road (Bureau of Land ManagementB.L.M. Road 3217); easterly along said road to the Osborne Road (Bureau of Land ManagementB.L.M. Road 3212); easterly along said road to the Wamsutter-Crooks Gap Road (Sweetwater County Road 23); southerly along said road to Interstate Highway 80; westerly along said highway to Wyoming Highway 372.

Area 132. Cedar Mountain. Beginning where the Flaming Gorge Reservoir crosses the Wyoming-Utah state line; westerly along said line to the Meeks Cabin Dam Road (Uinta County Road 271); northerly along said road to Uinta County Road 204; westerly along said road to Uinta County Road 207; northerly along said road to Uinta County Road 202; northeasterly along said road to Interstate Highway 80; easterly along said highway to the Green River; southerly down the east bank of said river to Flaming Gorge Reservoir; southerly along the east shore of said reservoir to the Wyoming-Utah state line.

**Area 133. Uinta.** Beginning where Interstate Highway 80 crosses the Wyoming-Utah state line; easterly along said highway to Uinta County Road 202; southwesterly along said road to Uinta County Road 207; southerly along said road to the Uinta County Road 204; easterly along said road to the Meeks Cabin Dam Road (Uinta County Road 271); southerly along said road to the Wyoming-Utah state line; westerly then northerly along said line to Interstate Highway 80.

**Area 134. Bear River Divide.** Beginning where Wyoming Highway 89 crosses the Wyoming-Utah state line west of Sage Junction; northeasterly along said highway to Wyoming U.S. Highway 30; easterly then southerly along said highway to Interstate Highway 80; westerly along said highway to Wyoming Highway 412; northwesterly along said highway to U.S. Highway 189; southerly

along said highway to Muddy Creek; westerly along said creek to the Amoco Sulfur Haul Road; southerly then westerly along said road to the Whitney Canyon Road; westerly along said road to Uinta County Road 103; southerly along said road to Wyoming Highway 89; northerly along said highway to the Wyoming-Utah state line; northerly along said line to Wyoming Highway 89.

Area 135. West Green River. Beginning at the junction of Wyoming Highway 372 and Interstate Highway 80; westerly along said interstate highway to U.S. Highway 30; northwesterly along said highway to Sage Junction and Wyoming Highway 89; southwesterly along said highway to the Wyoming-Utah state line; northerly along said line to the Wyoming-Idaho state line; northerly along said line to the divide between the Salt River and Bear River; easterly along said divide to the divide between the Salt River and Smith's Fork; northeasterly along said divide to Commissary Ridge; southeasterly along said ridge to the head of LaBarge Creek; southeasterly down said creek to the Green River; southeasterly along said river to Fontenelle Dam and the Fontenelle Dam Road (Lincoln County Road 313); westerly along said road to Lincoln County Road 316; southerly along said road to Wyoming Highway 372; southeasterly along said highway to Interstate Highway 80.

Area 138. Boulder. Beginning at the Fontenelle Dam on the Green River; northerly up said river to Wyoming Highway 351; easterly along said highway to the New Fork River; northerly up said river to Boulder Creek; easterly up said creek to the Middle Fork of Boulder Creek; easterly up said creek to the Continental Divide; southerly along said divide to the Big Sandy River; southerly down said river to the Big Sandy Reservoir Road (Sweetwater County Road 28); westerly along said road to U.S. Highway 191; southerly along said highway to the 18 Mile Road (Sweetwater County Road 49); southwesterly along said road to the County Line Road (Sweetwater County Road 52); northerly along said road to the Fontenelle Dam Road (Lincoln County Road 313); westerly along said road to Fontenelle Dam and the Green River.

Area 139. Pinedale. Beginning where the East Green River Road (Sublette County Road 23-110) intersects Wyoming Highway 351; northerly along said highway to Cora Junction and U.S. Highway 191; easterly along said highway to Pine Creek; northerly up said creek to Summit Lake; easterly to Mt. Helen and the Continental Divide; southerly along said divide to the Middle Fork of Boulder Creek; westerly down said creek to Boulder Creek; westerly down said creek to the New Fork River; southerly down said river to Wyoming Highway 351; westerly along said highway to the East Green River Road (Sublette County Road 23-110).

**Area 140. New Fork.** Beginning where U.S. Highway 191 crosses Pine Creek in the town of Pinedale; westerly and northerly along said highway to the Green River at Warren Bridge; northerly up said river to Jim Creek; easterly up said creek to the divide between the New Fork River and the Green River; southerly along said divide to the divide between the Green River and Pine Creek; southeasterly along said divide to Summit Lake and the head of Pine Creek; southerly down said creek to U.S. Highway 191.

**Area 141. Green River.** Beginning where Tosi Creek enters the Green River; westerly up said creek to the Union Pass Road (U.S.F.S. Road 600); northerly and easterly along said road to the Continental Divide; southerly along said divide to Mt. Helen; westerly to Summit Lake and the divide between the Green River and Pine Creek; northwesterly along said divide to the divide between the Green River and the New Fork River; northerly along said divide to the head of Jim Creek; westerly down said creek to the Green River; northerly up said river to Tosi Creek.

Area 142. Piney-Horse Creek. Beginning where the East Green River Road (Sublette County Road 23-110) intersects Wyoming Highway 351; westerly along said road to the Green River; northerly up said river to Cottonwood Creek; westerly up said creek to South Cottonwood Creek; westerly up said creek to the South Fork of South Cottonwood Creek; westerly up said creek to the divide between the Green River and the Greys River; northerly along said divide to the divide between the Hoback River and the Green River; easterly along said divide to U.S. Highway 191 at Hoback Rim; southerly along said highway to the East Green River Road (Sublette County Road 23-110) at Cora Junction; southerly along said road to Wyoming Highway 351.

- **Area 143. South Piney.** Beginning where LaBarge Creek enters the Green River; westerly up said creek to the divide between the Green River and Greys River; northerly along said divide to the head of the South Fork of South Cottonwood Creek; easterly down said creek to South Cottonwood Creek; easterly down said creek to the Green River; southerly down said river to LaBarge Creek.
- Area 144. Greys River. Beginning at the confluence of Greys River and the Snake River; easterly up the Snake River to Bailey Creek; southerly up said creek to Dry Wash Draw; easterly up said draw to the top of the Greyback Ridge; southerly along said ridge to the divide between the Greys River and the Green River; southerly, westerly and northerly along said divide to the divide between the Greys River and Smith Fork Creek; northerly and westerly along said divide to the divide between the Greys River and Salt River; northerly along said divide to the ridge between Squaw Creek and the Greys River; northeasterly along said ridge to the confluence of Squaw Creek and the Greys River; westerly down said river to the Snake River.
- **Area 145. Salt River.** Beginning at the Wyoming-Idaho state line on the Snake River; easterly up said river to the Greys River; easterly up said river to the confluence of the Greys River and Squaw Creek; southwesterly from said confluence to the ridge between Squaw Creek and the Greys River; southerly up said ridge to the divide between the Greys River and the Salt River; southerly along said divide to the divide between the Bear River and the Salt River; westerly along said divide to the Wyoming-Idaho state line; northerly along said line to the Snake River.
- **Area 146. Fish Creek.** Beginning where Kinky Creek enters the Gros Ventre River; northerly down said river to Fish Creek; northerly up said creek to the North Fork of Fish Creek; northerly up said creek to the Moccasin Basin Road (U.S.F.S. Road 30750) at Calf Creek; northerly up said road to the Continental Divide; southerly along said divide to the Union Pass Road (U.S.F.S. Road 600); southerly along said road to the Darwin Ranch Road (U.S.F.S. Road 620); westerly along said road to Kinky Creek; westerly down said creek to the Gros Ventre River.
- **Area 148. Teton.** Beginning where U.S. Highway 26-287 crosses the Grand Teton National Park boundary east of Moran; northerly along said boundary to the Targhee National Forest boundary at the northwest corner of the park; northerly along said boundary to the Yellowstone National Park boundary; easterly along said boundary to the Continental Divide; southerly and easterly along said divide to Togwotee Pass and U.S. Highway 26-287; westerly along said highway to the Grand Teton National Park boundary.
- **Area 149. Targhee.** Beginning where Wyoming Highway 22 crosses the Wyoming-Idaho state line; northerly along said line to the southern boundary of Yellowstone National Park; easterly along said boundary to the Caribou-Targhee National Forest boundary; southerly along said boundary to Teton Pass and Wyoming Highway 22; westerly along said highway to the Wyoming-Idaho state line.
- **Area 150.** Wilson. Beginning where the Caribou-Targhee National Forest boundary crosses Wyoming Highway 22 at Teton Pass; northerly along said boundary to the Grand Teton National Park boundary; northerly and southerly along said boundary to U.S. Highway 191; southerly along said highway to its junction with Wyoming Highway 22; westerly along said highway to Teton Pass.
- **Area 151. Fall Creek.** Beginning where Wyoming Highway 22 crosses the Snake River; southerly and westerly down said river to the Wyoming-Idaho state line; northerly along said line to Wyoming Highway 22; easterly along said highway to the Snake River.
- **Area 152. Lower Hoback.** Beginning where U.S. Highway 191 crosses Flat Creek at the north edge of the town of Jackson; due east to the National Elk Refuge boundary; easterly along said boundary to the Bridger-Teton National Forest boundary and the ridge between Twin Creeks and Cache Creek;

southeasterly along said ridge and the divide between Flat Creek and Cache Creek to Cache Peak; easterly along the divide between Flat Creek and Granite Creek to Pyramid Peak; southerly along the divide between the Gros Ventre River and the Hoback River to Steamboat Peak; southerly and westerly along the divide between Shoal Creek and Dell Creek to the Riling Draw road; southerly along said road to the Dell Creek Road; westerly along said road to the Hoback River; westerly down said river to Cliff Creek; southerly up Cliff Creek to the divide between the Greys River and the Hoback River; northwesterly along said divide to the divide between the Greys River and Willow Creek; northerly along said divide to the divide between Willow Creek and Bailey Creek (Greyback Ridge); northerly along said divide to Dry Wash Draw; westerly down said draw to Bailey Creek; northwesterly down said creek to the Snake River; northerly up said river to Wyoming Highway 22; easterly along said highway to U.S. Highway 191; easterly along said highway to Flat Creek at the north edge of the town of Jackson.

**Area 153. Monument Ridge.** Beginning at the head of Cliff Creek; northerly down said creek to the Hoback River; southerly up said river to the South Fork of the Hoback River; easterly to the Hoback Rim and the divide between the Hoback River and the Green River; southwesterly along said divide to the divide between the Hoback River and the Greys River; northerly along said divide to the head of Cliff Creek.

Area 154. Raspberry Ridge. Beginning where U.S. Highway 191 crosses the divide between the Green River and the Hoback River on the Hoback Rim; southwesterly along said divide to a point due east of the confluence of the South Fork of the Hoback River and the Hoback River; due west to the Hoback River; northerly down said river to the Dell Creek road; easterly along said road to the Riling Draw Road; northerly along said road to the divide between Shoal Creek and Dell Creek; northeasterly along said divide to the divide between the Gros Ventre River and the Hoback River at Steamboat Peak; southeasterly along said divide to the divide between the Green River and the Hoback River at Hodges Peak; southerly along said divide to U.S. Highway 191.

Area 155. Crystal Peak. Beginning at the National Elk Refuge boundary at the north edge of the town of Jackson; northeasterly along said boundary to the Gros Ventre River; easterly up said river to Kinky Creek; easterly up said creek to the Darwin Ranch Road (U.S.F.S. Road 620); easterly along said road to the divide between the Gros Ventre River and the Green River; southwesterly along said divide to the divide between Granite Creek and Flat Creek at Pyramid Peak; westerly along said divide to the divide between Flat Creek and Cache Creek at Cache Peak; northerly along said divide to the divide between Twin Creeks and Cache Creek at Jackson Peak; westerly along said divide to the National Elk Refuge boundary; westerly along said boundary to the town of Jackson.

Area 156. Spread Creek. Beginning where the Grand Teton National Park boundary crosses the Gros Ventre River; northerly along said boundary to U.S. Highway 26-287; easterly along said highway to Togwotee Pass and the Continental Divide; southerly along said divide to the Moccasin Basin Road (U.S.F.S. Road 30750); southerly down said road to the North Fork of Fish Creek at Calf Creek; southerly down said creek to Fish Creek; southwesterly down said creek to the Gros Ventre River; westerly down said river to the Grand Teton National Park boundary.

**Area 157. Boysen.** All lands within the Bureau of Reclamation's Riverton and Boysen Unit boundaries and those lands within Boysen State Park south of Cottonwood Creek and west of Boysen Reservoir and those lands within Boysen State Park south of U.S. Highway 20-26.

**Area 160. Beaver Creek.** Beginning where U.S. Highway 287 intersects the south boundary of the Wind River Reservation; easterly along said boundary to Wyoming Highway 135; southerly along said highway to U.S. Highway 287; northwesterly along said highway to the south boundary of the Wind River Reservation.

**Area 161. St. Mary's Creek.** Beginning on Wyoming Highway 72 at the town of Hanna on Wyoming Highway 72; southerly along said highway to U.S. Highway 30; westerly along said highway to Interstate Highway 80 at Walcott; westerly along said highway to the North Platte River; northerly down said river to the Medicine Bow River; easterly up said river to the Hanna-Leo Road (Carbon County Road 291); southerly along said road to Wyoming Highway 72 at the town of Hanna.

Area 162. Water Dog Lakes. Beginning where U.S. Highway 191 crosses the Green River at Warren Bridge; northwesterly along said highway to the divide between the Hoback River and the Green River (Hoback Rim); northerly along said divide to the divide between the Green River and the Gros Ventre River at Hodges Peak; northeasterly along said divide to the Darwin Ranch Road (U.S.F.S. Road 620); easterly along said road to the Union Pass Road (U.S.F.S. Road 600); southerly and easterly along said road to Tosi Creek; easterly down said creek to the Green River; southerly down said river to U.S. Highway 191.

Area 163. Middle Fork. Beginning at the junction of the Barnum Mountain Road and the Outlaw Cave Access Road west of the town of Barnum; southerly along the Outlaw Cave Access Road to the Middle Fork of the Powder River; easterly down said river to Buffalo Creek; southerly down said creek to the 33 Mile Road (Natrona County Road 110); northwesterly along said road to the Hazelton Road (Washakie County Road 81); northerly along said road to the Barnum Mountain Road; easterly along said road to the Outlaw Cave Access Road.

**Area 164. Nowater.** Beginning at the junction of U.S. Highway 16 and Bluebank Road (Bureau of Land Management Road 1411); southerly along said road to the Nowater Stock Drive Road; westerly along said road to the Mud Creek Road; southerly along said road to the divide between Nowater Creek and Kirby Creek; westerly along said divide to the head of Walter's Draw; westerly down said draw to the Big Horn River; northerly down said river to Tie Down Gulch; northwesterly up said gulch to U.S. Highway 20; northeasterly along said highway to U.S. Highway 16; easterly along said highway to the Bluebank Road.

**Area 165. YU Bench.** Beginning at the junction of Wyoming Highway 120 and U.S. Highway 14-16-20; easterly along said highway to the Park-Bighorn County line; southerly along said line to the Lower Greybull Road (Park County Road 3LE); southwesterly along said road to Park County Road 3XQ; southerly and easterly along said road to big Horn County Lane 40-1/2; northeasterly along said road to the Fenton Pass Road (<u>Bureau of Land ManagementB.L.M.</u> Road 1222); southerly along said road to the divide between the Greybull River and Fifteen Mile Creek; southwesterly along said divide to Wyoming Highway 120; northwesterly along said highway to U. S. Highway 14-16-20.

Area 168. Medicine Butte. Beginning where Interstate Highway 80 crosses the Wyoming-Utah state line; northerly along said line to Wyoming Highway 89; southeasterly along said highway to its junction with Uinta County Road 103; northerly along said road to the Whitney Canyon Road; easterly along said road to the Amoco Sulfur Haul Road; easterly then northerly along said road to Muddy Creek; easterly down said creek to U.S. Highway 189; northerly along said highway to Wyoming Highway 412; southeasterly along said highway to Interstate Highway 80; westerly along said highway to the Wyoming-Utah state line.

Area 169. Tisdale Mountain. Beginning where Interstate Highway 25 crosses the South Fork of the Powder River; southeasterly along said highway to the Midwest interchange and the Smoky Gap Road (Natrona County Road 115); westerly along said road to the Dead Horse Road (Natrona County Road 114); southwesterly along said road to the Wild Horse Trail Road (Natrona County Road 113); westerly along said road to the 33 Mile Road (Natrona County Road 110); northwesterly along said road to the Willow Creek Road (Natrona County Road 111); northeasterly along said road to the Lone Bear Road (Natrona County Road 112); southerly along said road to Willow Creek; northwesterly down said creek to the South Fork of the Powder River; northerly down said river to Interstate 25.

Area 170. Riverview. All non-Indian owned fee title lands within the following described area: Beginning where Wyoming Highway 789 crosses the Big Wind River near the City of Riverton; northwesterly up said river to Diversion Dam and the southern Riverton Reclamation Unit boundary; easterly, southerly, and northeasterly along said boundary to the Boysen State Park boundary south of Wyoming Highway 789; southerly, easterly, then northerly along said boundary to the eastern boundary of the Wind River Reservation; southerly, then westerly along said boundary to Wyoming Highway 135; northwesterly along said highway to Wyoming Highway 136; northwesterly along said highway to Wyoming Highway 789; northwesterly along said highway to the Big Wind River near the City of Riverton.

**Area 171. Crowheart Butte.** All non-Indian owned fee title lands within the exterior boundaries of the Wind River Reservation; excluding Deer Hunt Areas 157 and 170, those areas of the Spence and Moriarity Wildlife Management Area that lie east of the East Fork of the Wind River, and those lands within Hot Springs County.

Section 9. Savings Clause. If any provision of this regulation shall be held to be illegal or unconstitutional, such a ruling shall not affect other provisions of this regulation which can be given effect without the illegal or unconstitutional provision; and, to this end, the provisions of this regulation shall be severable.

WYOMING GAME AND FISH CO	OMMISSION
_	
By:	dent

Dated: April 25, 201322, 2014

## WYOMING GAME AND FISH COMMISSION

## CHAPTER 7

## **ELK HUNTING SEASONS**

Section 1. Authority. This regulation is promulgated by authority of W.S. §23-1-302, §23-1-703 and §23-2-104.

## Section 2. Regular Hunting Seasons.

Hunt areas, season dates and limitations.

Hunt	Туре	Dates of Opens	Seasons Closes	Quota	License	Limitations
I	1	Oct. 15	Nov. 30	100	Limited quota	Any elk
I	4	Oct. 15	Nov. 30	75	Limited quota	Antlerless elk
2	1	Oct. 13	Nov. 3	130	Limited quota	Any elk
2	4	Oct. 21	Nov. 3	20	Limited quota	Antlerless elk
3	7	Sep. 15	Oct. 14		General	Any elk
3		Oct. 15	Jan. 31		General	Any elk valid south of U.S. Highway 26
3	6	Aug. 15	Jan. 31	200	Limited quota	Cow or calf
6	İ	Oct. I	Oct. 31		General	Any elk valid off national forest
6		Nov. 1	Jan. 31	II	General	Antlerless elk valid off national forest
6	I	Oct. 15	Oct. 31	75	Limited quota	Any elk
6_	I	Nov. 1	Jan. 31			Unused Area 6 Type 1 licenses valid for antlerless elk
6	4	Nov. 1	Jan. 31	100	Limited quota	Antierless elk
6	6	Aug. 15	Jan. 31	1100	Limited quota	Cow or calf valid off national forest
7	1	Oct. 15	Nov. 20	1500	Limited quota	Any elk
7	1	Nov. 21	Dec. 31			Unused Area 7 Type 1 licenses valid for antlerless elk
7	4	Oct. 15	Dec. 31	1250	Limited quota	Antierless elk
7	6	Aug. 15	Oct. 14	1750	Limited quota	Cow or calf valid in Platte County and on private land in Albany and Converse counties
7	6	Oct. 15	Dec. 31	11 11		Unused Area 7 Type 6 licenses valid in the entire area
7	7	Jan. I	Jan. 31	500	Limited quota	Cow or calf
8	I	Oct. 1	Oct. 31	150	Limited quota	Any elk
8	1	Nov. 1	Jan. 31			Unused Area 8 Type 1 licenses valid for any elk west of Sand Creek Road (Albany County Road 34) and antlerless elk east of Sand Creek Road (Albany County Road 34)
8	6	Aug. 15	Jan. 31	100	Limited quota	Cow or calf

Hunt		Dates of	Seasons		HITCH WHITE	930 w F 881
Area	Type	Opens	Closes	Quota	License	Limitations
9		Oct. 1	Oct. 14		General	Any elk
9		Oct. 15	Oct. 31		General	Antlerless elk
9	6	Aug. 15	Sep. 30	150	Limited quota	Cow or calf valid on private land
9	6	Oct. 1	Dec. 31			Unused Area 9 Type 6 licenses
						valid in the entire area
10		Oct. 1	Oct. 14		General	Any elk
10		Oct. 15	Oct. 31		General	Antlerless elk
10	6	Aug. 15	Sep. 30	400	Limited quota	Cow or calf valid on private land
10	6	Oct. 1	Dec. 31			Unused Area 10 Type 6 licenses valid in the entire area
11	1	Oct. 1	Oct. 31	150	Limited quota	Any elk
11	4	Oct. 1	Oct. 31	300	Limited quota	Antlerless elk
11	6	Aug. 15	Jan. 31	50	Limited quota	Cow or calf valid off national forest and off the Wyoming Game and Fish Commission's Wick Wildlife Habitat Management Area
12		Oct. 15	Oct. 31		General	Any elk, spikes excluded
12	6	Oct. 1	Nov. 14	150	Limited quota	Cow or calf
12, 13,	7	Aug. 15	Jan. 31	75	Limited quota	Cow or calf valid on private land
15, 110						
13		Oct. 15	Oct. 31		General	Any elk
13	6	Oct. 1	Nov. 14	100	Limited quota	Cow or calf
15		Oct. 15	Oct. 31		General	Any elk
15	6	Oct. 1	Nov. 14	100	Limited quota	Cow or calf
16	1	Oct. 1	Oct. 31	150	Limited quota	Any elk
16	2	Nov. 1	Nov. 30	50	Limited quota	Any elk
16		Dec. 1	Dec. 15			Unused Area 16 Type 1 and Type 2 licenses valid on the Beer Mug Hunter Management Area (HMA permission slip required)
16		Jan. 15	Jan. 31			Unused Area 16 Type 1 and Type 2 licenses valid on the Beer Mug Hunter Management Area (HMA permission slip required)
16	4	Oct. 1	Jan. 31	300	Limited quota	Antlerless elk
16	6	Aug. 15	Sep. 30	200	Limited quota	Cow or calf valid on private land
16	6	Oct. 1	Jan. 31			Unused Area 16 Type 6 licenses valid in the entire area
19	1	Oct. 1	Oct. 14	150	Limited quota	Any elk
19	2	Nov. 1	Nov. 20	150	Limited quota	Any elk
19	4	Oct. 1	Oct. 14	125	Limited quota	Antlerless elk
19	5	Nov. 1	Dec. 31	125	Limited quota	Antlerless elk
19	6	Oct. 1	Oct. 14	225	Limited quota	Cow or calf
19	6	Nov. 1	Dec. 31			Unused Area 19 Type 6 licenses
19		Nov. 21	Dec. 31			Unused Area 19 Type 1, Type 2 and Type 4 licenses valid for antlerless elk

Hunt		Dates o	f Seasons			
Area	Type	Opens	Closes	Quota	License	Limitations
21	=	Oct. 10	Oct. 14		General youth license	Antlerless elk
21		Oct. 15	Oct. 24		General	Any elk
21		Oct. 25	Nov. 30		General	Antleriess elk
21	6	Oct. 15	Nov. 30	450	Limited quota	Cow or calf
21	6	Dec. 1	Jan. 31			Unused Area 21 Type 6 licenses
					=	valid for cow or calf north of the Cow Creek Butte Road (Carbon County Road 608, B.L.M. Road 3305, and B.L.M. Road 3308)
21	7	Aug. 15	Dec. 31	125	Limited quota	Cow or calf valid on or within one- half (1/2) mile of private land
22	1 =	Oct. 8	Oct. 31	25	Limited quota	Any elk
22	1	Nov. 1	Jan. 31		1	Unused Area 22 Type 1 licenses valid for antlerless elk
22	6	Oct. 8	Oct. 31	25	Limited quota	Cow or calf valid in the Muddy Creek drainage
22	6	Nov. I	Jan. 31			Unused Area 22 Type 6 licenses valid in the entire area
23	1 _	Oct. 1	Oct. 31	125	Limited quota	Any elk
23	1	Nov. 15	Dec. 15	====	=1	Unused Area 23 Type 1 licenses
23	4	Oct. I	Oct. 31	125	Limited quota	Antlerless elk
23	4	Nov. 15	Dec. 15			Unused Area 23 Type 4 licenses, also valid in Area 128
23	6	Oct. 1	Oct. 31	200	Limited quota	Cow or calf
23	6	Nov. 15	Dec. 15			Unused Area 23 Type 6 licenses, also valid in Area 128
24	1	Oct. 1	Oct. 14	200	Limited quota	Any elk
24	1 = #0	Nov. I	Nov. 30			Unused Area 24 Type 1 licenses valid for antlerless elk, also valid in Area 128
24	4	Oct. 1	Oct. 14	50	Limited quota	Antlerless elk
24	4	Nov. 1	Nov. 30	=		Unused Area 24 Type 4 licenses valid for antlerless elk, also valid in Area 128
24, 128	5	Nov. I	Nov. 30	100	Limited quota	Antleriess elk
25, 27	I	Oct. 1	Oct. 31	200	Limited quota	Any elk
25, 27	I	Nov. I	Nov. 20			Unused Area 25, 27 Type 1 licenses valid for antlerless elk
25	4	Oct. 15	Nov. 20	200	Limited quota	Antlerless elk
25	6	Nov. I	Nov. 20	100	Limited quota	Cow or calf
27	4	Oct. 1	Nov. 20	100	Limited quota	Antlerless elk
28		Oct. 1	Oct, 22		General	Antlered elk
28	4	Nov. I	Nov. 20	200	Limited quota	Antlerless elk
30	1	Oct. 1	Oct. 31	30	Limited quota	Any elk
31	I	Oct. I	Oct. 31	75	Limited quota	Any elk
31	4	Oct. I	Oct. 31	75	Limited quota	Antlerless elk
32	1	Oct. 1	Oct. 31	50	Limited quota	Any elk
32	4	Oct. 1	Nov. 16	50	Limited quota	Antlerless elk

Hunt		Dates of	Seasons			
Area	Туре	Opens	Closes	Quota	License	Limitations
33	1	Oct. 9	Oct. 31	200	Limited quota	Any eik
33	1	Nov. 1	Dec. 15			Unused Area 33 Type 1 licenses valid for antlerless elk
33 .	4	Aug. 15	Sep. 30	150	Limited quota	Antlerless elk valid on private land east of Buffalo Creek and the Bar C Road
33	4	Oct. 9	Dec. 15			Unused Area 33 Type 4 licenses valid in the entire area
33	6	Oct. 9	Dec. 15	300	Limited quota	Cow or calf
34	1	Oct. 15	Nov. 15	800	Limited quota	Any elk
34	1	Nov. 16	Dec. 15			Unused Area 34 Type 1 licenses valid for antlerless elk
34	6	Oct. 15	Dec. 15	600	Limited quota	Cow or calf valid off national forest
35	1.	Oct. 15	Nov. 5	150	Limited quota	Antlered elk
35	4	Oct. 15	Dec. 15	150	Limited quota	Antlerless elk
35	6	Oct. 15	Dec. 15	150	Limited quota	Cow or calf valid off national forest
35	9	Sep. I	Sep. 30	50	Limited quota	Any elk, archery only
36		Oct. 15	Nov. 5		General	Antlered elk
36	4	Oct. 15	Nov. 30	200	Limited quota	Antlerless elk
36	6	Oct. 15	Nov. 5	200	Limited quota	Cow or calf
36	9	Sep. I	Sep. 30	50	Limited quota	Any elk, archery only
37		Oct. 15	Nov. 5		General	Any elk
37	6	Sep. I	Sep. 30	400	Limited quota	Cow or calf valid off national forest or north of Wolf Creek Trail (U.S.F.S. Trail 001) on national forest
37	6	Oct. 1	Dec. 21			Unused Area 37 Type 6 licenses valid in the entire area
37	9	Sep. 1	Sep. 30	150	Limited quota	Any elk valid off national forest or south of Wolf Creek Trail (U.S.F.S. Trail 001) on national forest, archery only
38	1	Oct. 15	Nov. 5	400	Limited quota	Any elk
38	1	Nov. 6	Nov. 15			Unused Area 38 Type 1 licenses valid for antlerless elk
38	4	Oct. 1	Oct. 10	500	Limited quota	Antlerless elk
38	4	Oct. 15	Nov. 15			Unused Area 38 Type 4 licenses valid on private land or north of Columbus Creek, the Fools Creek Road (U.S.F.S. Road 168), the Burgess Road (U.S.F.S. Road 15) to Burgess Junction and U.S. Highway 14A
38	9	Nov. 16	Dec. 21	250	Limited quota	Unused Area 38 Type 4 licenses valid off national forest and off the Wyoming Game and Fish Commission's Kerns and Amsden Creek Wildlife Habitat Management Areas  Any elk, archery only

Hunt			Seasons			
Area	Type	Opens	Closes	Quota	License	Limitations
39	I	Oct. 15	Nov. 4	100	Limited quota	Any elk
39	1	Nov. 5	Nov. 15			Unused Area 39 Type 1 licenses
						valid for antierless elk
39	2	Oct. 15	Nov. 4	75	Limited quota	Antiered elk
39	4	Oct. 1	Nov. 15	75	Limited quota	Antlerless elk
39	9	Sep. 1	Sep. 30	70	Limited quota	Any elk, archery only
40	I	Oct. 15	Nov. 4	175	Limited quota	Any elk
40	4 –	Oct. 15	Dec. 21	200	Limited quota	Antlerless elk
40	5	Oct. 1	Dec. 21	100	Limited quota	Antlerless elk
40	6	Sep. 1	Oct. 14	250	Limited quota	Cow or calf valid off national forest
40	6	Oct. 15	Dec. 21			Unused Area 40 Type 6 licenses valid in the entire area
40	9	Sep. 1	Sep. 30	75	Limited quota	Any elk, archery only
41	I	Oct. 15	Nov. 4	375	Limited quota	Any elk
41	4	Oct. 15	Nov. 4	400	Limited quota	Antlerless elk
41	4	Nov. 22	Nov. 30	Ξ		Unused Area 41 Type 4 licenses
41	4	Dec. 13	Dec. 21		II.	Unused Area 41 Type 4 licenses
41	6	Aug. 15	Oct. 14	250	Limited quota	Cow or calf valid on or within one (1) mile of irrigated land
41	6	Oct. 15	Nov. 4			Unused Area 41 Type 6 licenses valid in the entire area
41	6	Nov. 22	Nov. 30	=	_	Unused Area 41 Type 6 licenses valid in the entire area
41	6	Dec. 13	Dec. 21			Unused Area 41 Type 6 licenses valid in the entire area
41	9	Sep. 1	Sep. 30	125	Limited quota	Any elk, archery only
45	1	Oct. 15	Nov. 4	350	Limited quota	Any elk
45	4	Oct. 15	Nov. 15	200	Limited quota	Antlerless elk
45	4	Nov. 16	Nov. 30			Unused Area 45 Type 4 licenses valid off national forest
45	5	Sep. 1	Oct. 9	200	Limited quota	Antierless elk valid off national forest
45	5	Oct. 10	Nov. 4			Unused Area 45 Type 5 licenses valid in the entire area
45	6	Aug. 15	Nov. 30	100	Limited quota	Cow or calf valid on or within one (1) mile of irrigated land
45	9	Sep. 1	Sep. 30	150	Limited quota	Any elk, archery only
47	1	Oct. 9	Oct. 31	250	Limited quota	Any elk
47	2	Oct. 9	Oct. 31	25	Limited quota	Any elk valid in Fremont County
47		Nov. 1	Dec. 21			Unused Area 47 Type 1 and Type 2 licenses valid for antlerless elk
47	6	Oct. 9	Dec. 21	300	Limited quota	Cow or calf
48	ī	Oct. 9	Oct. 31	300	Limited quota	Any elk
48	4	Oct. 9	Oct. 31	50	Limited quota	Antlerless elk
48	6	Oct. 9	Oct. 31	500	Limited quota	Cow or calf
48	Ŭ	Nov. 8	Dec. 14		quu	Unused Area 48 Type 1, Type 4 and Type 6 licenses valid for antlerless elk

Hunt	100	The Head of the Control of the Contr	Seasons	ASS.		
Area	Type	Opens	Closes	Quota	License	Limitations
49	1	Oct. 9	Oct. 31	325	Limited quota	Any elk
49	1	Nov. I	Dec. 21			Unused Area 49 Type 1 licenses valid for antierless elk
49	4	Oct. 9	Dec. 21	50	Limited quota	Antlerless elk
49	6	Aug. 15	Oct. 8	100	Limited quota	Cow or calf valid on private land
49	7	Oct. 9	Dec. 21	550	Limited quota	Cow or calf
51	1	Oct. 1	Oct. 31	140	Limited quota	Any elk
51	4	Nov. 16	Dec. 15	125	Limited quota	Antlerless elk
51	9	Sep. I	Sep. 30	70	Limited quota	Any elk, archery only
53	1	Oct. 1	Oct. 31	25	Limited quota	Any elk
53	1	Nov. 1	Nov. 30			Unused Area 53Type 1 licenses valid in the Shoshone River drainage
53	2	Nov. 1	Nov. 30	75	Limited quota	Any elk valid in the Shoshone River drainage
53	4	Oct. I	Dec. 15	50	Limited quota	Antlerless elk
53	6	Nov. 1	Dec. 21	200	Limited quota	Cow or calf valid in the North Fork Shoshone River drainage
53	9	Sep. 1	Sep. 30	25	Limited quota	Any elk, archery only
54	1	Oct. 1	Nov. 30	50	Limited quota	Any elk south of the Clarks Fork River
54	2	Oct. 1	Oct. 31	25	Limited quota	Any elk north of the Clarks Fork River
54	4	Sep. 1	Oct. 31	50	Limited quota	Antlerless elk
54	6	Nov. 1	Nov. 30	200	Limited quota	Cow or calf
54	7	Dec. I	Dec. 21	200	Limited quota	Cow or calf
54	9	Aug. 15	Sep. 30	35	Limited quota	Any elk, archery only
55	1	Oct. 1	Oct. 21	50	Limited quota	Any elk, spikes excluded
55	9	Sep. 1	Sep. 30	25	Limited quota	Any elk, archery only, spikes excluded
56		Oct. 1	Oct. 14		General	Antlered elk, spikes excluded
56		Oct. 15	Oct. 21		General	Antlered elk valid within the Washakie Wilderness and North Absaroka Wilderness, spikes excluded
56	I	Dec. 1	Dec. 20	10	Limited quota	Any elk
56	4	Nov. 1	Nov. 15	100	Limited quota	Antlerless elk valid in the South Fork of the Shoshone River drainage
56	4	Nov. 16	Dec. 21			Unused Area 56 Type 4 licenses valid in the entire area
56	5	Nov. 1	Dec. 21	50	Limited quota	Antlerless elk valid off national forest
56	6	Nov. 16	Dec. 21	100	Limited quota	Cow or calf valid in the South Fork of the Shoshone River drainage
56	9	Sep. 1	Sep. 30	30	Limited quota	Any elk, archery only, spikes excluded
58	1_	Oct. 1	Nov. 30	35	Limited quota	Any elk
58	4	Oct. 1	Dec. 21	100	Limited quota	Antlerless elk
58	6	Oct. 1	Dec. 21	300	Limited quota	Cow or calf

Hunt		Dates of	Seasons			
Area	Type	Opens	Closes	Quota	License	Limitations
59		Oct. 1	Oct. 14		General	Any elk, spikes excluded
59		Oct. 15	Oct. 21		General	Any elk valid within the Washakie Wilderness, spikes excluded
59	I	Nov. I	Nov. 15	10	Limited quota	Any elk
59	6	Nov. 1	Dec. 21	375	Limited quota	Cow or calf
59	7	Oct. I	Oct. 31	25	Limited quota	Cow or calf valid in the Boulder Creek drainage upstream from and including the Castle Creek drainage
59	9	Sep. 1	Sep. 30	25	Limited quota	Any elk, archery only, spikes excluded
60		Sep. 20	Oct. 22		General	Any elk, spikes excluded
60	9	Sep. I	Sep. 30	20	Limited quota	Any elk, archery only, spikes excluded
61	. [	Oct. I	Oct. 31	150	Limited quota	Any elk valid within the Washakie Wilderness, also valid in that portion of Area 62 within the Washakie Wilderness south of Avalanche Creek
61	2	Oct. 15	Nov. 15	50	Limited quota	Any elk
61	4	Oct. 15	Dec. 21	100	Limited quota	Antlerless elk
61	6	Sep. 1	Nov. 14	1,000	Limited quota	Cow or calf valid north of and including the Rawhide Creek drainage
61	6	Nov. 1	Nov. 14	<b>II</b>		Unused Area 61 Type 6 licenses also valid within the Washakie Wilderness
61	6	Nov. 15	Dec. 21			Unused Area 61 Type 6 licenses valid in the entire area, also valid in Area 66 and that portion of Area 58 within the Dry Creek Drainage
62	I	Oct. 1	Oct. 21	125	Limited quota	Any elk
62	4	Oct. I	Oct. 21	75	Limited quota	Antlerless elk
62	5	Oct. 22	Dec. 21	200	Limited quota	Antlerless elk, also valid in Area 63
62		Dec. 1	Dec. 21			Unused Area 62 Type 1 and Type 4 licenses valid for antlerless elk
63, 64	1	Oct. 1	Oct. 21	200	Limited quota	Any elk
63, 64	1	Nov. 1	Dec. 21			Unused Area 63, 64 Type 1 licenses valid for antlerless elk
63	4	Oct. 1	Dec. 21	200	Limited quota	Antlerless elk
63	6	Aug. 15	Oct. 31	400	Limited quota	Cow or calf valid off national forest north of Gooseberry Creek
63	6	Nov. 1	Dec. 21			Unused Area 63 Type 6 licenses valid off national forest

Hunt	7	Dates of	Seasons	-		===c_+== y
Area	Туре	Opens	Closes	Quota	License	Limitations
64	2	Nov. 1	Nov. 15	100	Limited quota	Any elk
64	2	Nov. 16	Dec. 21			Unused Area 64 Type 2 licenses valid for antlerless elk
64	6	Nov. 1	Dec. 21	200	Limited quota	Cow or calf valid south of and including the Cottonwood Creek drainage
64	7	Sep. I	Nov. 15	400	Limited quota	Cow or calf valid within the Prospect Creek drainage; also valid within the Grass Creek drainage downstream of the Grass Creek/Little Grass Creek confluence
64	7	Nov. 16	Dec. 21			Unused Area 64 Type 7 licenses valid in the entire area
66		Sep. I	Sep. 30		General	Any elk
66		Oct. I	Dec. 21		General	Antlerless elk
66	6	Sep. 1	Dec. 21	250	Limited quota	Cow or calf
67	,	Oct. 1	Oct. 31		General	Antlered elk, spikes excluded
67	4	Nov. 1	Dec. 15	300	Limited quota	Antlerless elk
67	6	Nov. I5	Dec. 15	500	Limited quota	Cow or calf valid west of the Wiggins Fork and west of the East Fork downstream from the confluence with the Wiggins Fork
67, 68, 69	9	Sep. 1	Sep. 30	125	Limited quota	Any elk, archery only
68		Oct. I	Oct. 31		General	Antlered elk, spikes excluded
68	6	Nov. 1	Nov. 30	200	Limited quota	Cow or calf
69		Oct. I	Oct. 31		General	Any elk
69		Nov. 1	Nov. 15		General	Antlerless elk
69	6	Oct. I	Nov. 30	75	Limited quota	Cow or calf
70		Sep. 20	Oct. 31		General	Antlered elk, spikes excluded - SEE SECTION 6
70		Nov. 1	Nov. 2		General	Antlered elk, spikes excluded; valid north and west of Pacific Creek and Mink Creek - SEE SECTION 6
71		Sep. 20	Nov. 2		General	Antlered elk, spikes excluded - SEE SECTION 6
72						CLOSED
73		Sep. 20	Oct. 25		General	Antlered elk, spikes excluded

Hunt		Dates of	Seasons			
Area	Type	Opens	Closes	Quota	License	Limitations
75	4	Oct. 18	Nov. 30	200	Limited quota	Antlerless elk; the Snake River Bottom portion of Area 75 shall be closed, also valid in that portion of Area 81 west of the Shadow Mountain Loop Road (U.S.F.S. Road 30340) - SEE SECTIONS 6 and 7
75	4	Dec. I	Dec. 7			Unused Area 75 Type 4 licenses; the Snake River Bottom and Antelope Flats portion of Area 75 shall be closed - SEE SECTIONS 6 and 7
75	4	Oct. 18	Nov. 2			Unused Area 75 Type 4 licenses also valid in Area 79 – SEE SECTIONS 6 and 7
75	6	Oct. 18	Nov. 30	450	Limited quota	Cow or calf; the Snake River Bottom portion of Area 75 shall be closed - SEE SECTIONS 6 and 7
75	6	Dec. 1	Dec. 7			Unused Area 75 Type 6 licenses; the Snake River Bottom and Antelope Flats portion of Area 75 shall be closed - SEE SECTIONS 6 and 7
77		Oct. 11	Oct. 12			General license and unused limited quota licenses; excluding limited quota cow or calf licenses and limited quota archery only licenses, valid for any elk; 70 National Elk Refuge permits may be issued only for youths 12 through 17 years of age - SEE SECTIONS 6 and 7
77		Oct. 13	Oct. 19			General license and unused limited quota licenses; excluding limited quota cow or calf licenses and limited quota archery only licenses, any elk - SEE SECTIONS 6 and 7
77		Oct. 20	Dec. 14			General license and unused limited quota licenses; excluding limited quota archery only licenses, antlerless elk only - SEE SECTIONS 6 and 7

Hunt	Ė.		Seasons	14.73	75-4-1	
Area	Type	Opens	Closes	Quota	License	Limitations
78	1	Sep. 26	Jan. 31	50	Limited quota	Any elk - SEE SECTION 6
78	6	Aug. 15	Sep. 9	125	Limited quota	Cow or calf, valid on private land, access to private land is limited – SEE SECTION 6
78	6	Sep. 10	Jan. 31			Unused Area 78 Type 6 licenses valid in the entire area - SEE SECTION 6
78	7	Aug. 15	Jan. 31	100	Limited quota	Cow or calf archery or muzzle- loading firearm only, access to private land is limited – SEE SECTION 6
79		Oct. 18	Nov. 2			Unused Area 75 Type 4 licenses valid in Area 79 – SEE SECTIONS 6 AND 7
80		Sep. 26	Oct. 31		General	Any elk - SEE SECTION 6
80		Nov. 1	Nov. 16		General	Antlerless elk - SEE SECTION 6
80	6	Oct. 18	Nov. 16	100	Limited quota	Cow or calf – SEE SECTION 6
80		Nov. 17	Nov. 30			General license and unused Area 80 Type 6 licenses valid for antlerless elk south of the Sheep Creek Road (U.S.F.S. Road 30445) – SEE SECTION 6
81		Sep. 26	Oct. 25		General	Antlered elk, spikes excluded - SEE SECTION 6
82		Sep. 26	Oct. 25		General	Antlered elk, spikes excluded - SEE SECTION 6
82	4	Sep. 10	Oct. 25	25	Limited quota	Antlerless elk - SEE SECTION 6
83		Oct. 1	Oct. 25		General	Antlered elk, spikes excluded - SEE SECTION 6

Hunt		Dates of	f Seasons			
Area	Type	Opens	Closes	Quota	License	Limitations
84		Sep. 26	Oct. 31		General	Any elk, spikes excluded - SEE SECTION 6
84	1	Nov. I	Jan. 31	20	Limited quota	Any elk valid on private land west of U.S. Highway 191 and north and east of the Snake River starting at the South Park Bridge; access to private land is limited - SEE SECTION 6
84	6	Sep. 26	Nov. 20	100	Limited quota	Cow or calf; that portion of Area 84 east and south of Granite Creek to the Hoback River shall be closed after October 31 – SEE SECTION 6
84		Nov. 21	Jan. 31			Unused Area 84 Type 6 and Area 85 Type 6 licenses valid in that portion of Area 84 on private land west of U.S. Highway 191 and north and east of the Snake River starting at the South Park Bridge; access to private land is limited - SEE SECTION 6
84	7	Aug. 15	Jan. 31	75	Limited quota	Cow or calf valid on private land west of U.S. Highway 191 and north and east of the Snake River starting at the South Park Bridge; access to private land is limited – SEE SECTION 6
85		Sep. 26	Oct. 31		General	Any elk, spikes excluded - SEE SECTION 6
85	6	Sep. 26	Oct. 31	25	Limited quota	Cow or calf – SEE SECTION 6
85	热	Nov. 1	Jan. 31			Unused Area 84 Type 6 and Area 85 Type 6 licenses valid on private land in that portion of Area 85 north of Butler Creek; access to private land is limited - SEE SECTION 6
86		Sep. 26	Oct. 31		General	Any elk – SEE SECTION 6
87		Oct. 15	Oct. 31		General	Any elk – valid south of U.S. Highway 191 - SEE SECTION 6
87		Oct. 15	Oct. 31		General	Antlered elk valid north of U.S. Highway 191 - SEE SECTION 6
87	6	Dec. 1	Jan. 31	25	Limited quota	Cow or calf valid south and east of Dell Creek, north and east of U.S. Highway 191, and west of the North Fork of Fisherman Creek - SEE SECTION 6
88	1	Oct. 1	Oct. 31	40	Limited quota	Any elk - SEE SECTION 6
89		Oct. 15	Oct. 17		General	Any elk - SEE SECTION 6
89		Oct. 18	Oct. 24	Ì	General	Antlered elk - SEE SECTION 6
90		Oct. 15	Oct. 31		General	Any elk - SEE SECTION 6
90		Nov. 1	Nov. 15		General	Antlerless elk - SEE SECTION 6
90	6	Oct. 15	Nov. 15	250	Limited quota	Cow or calf - SEE SECTION 6

Hunt Area	Туре	Dates of Seasons				
		Opens	Closes	Quota	License	Limitations
91		Oct. 15	Oct. 31		General	Any elk - SEE SECTION 6
91	1	Oct. 1	Oct. 31	100	Limited quota	Any elk - SEE SECTION 6
91	1	Nov. 1	Dec. 31			Unused Area 91 Type 1 licenses valid for antlerless elk - SEE SECTION 6
91	6	Oct. 1	Dec. 31	150	Limited quota	Cow or calf - SEE SECTION 6
91	6	Jan. I	Jan. 31			Unused Area 91 Type 6 licenses valid in the entire area. Archery only in that portion of Area 91 south of Cedar Creek and east of Muddy String Road (Lincoln County Road 117), north of Lost Creek Road (Lincoln County Road 120), and north of Lost Creek, off national forest - SEE SECTION 6
92		Oct. 15	Oct. 31		General	Any elk - SEE SECTION 6
92		Nov. 1	Nov. 23		General	Antlerless elk - SEE SECTION 6
92	6	Oct. I	Nov. 23	500	Limited quota	Cow or calf - SEE SECTION 6
92	6	Nov. 24	Jan. 31			Unused Area 92 Type 6 licenses valid off national forest east of Sublette County Roads 115, 116 and 117 and south of the North Beaver Road - SEE SECTION 6
93	1	Oct. 1	Oct. 31	175	Limited quota	Any elk - SEE SECTION 6
93	1	Nov. 1	Nov. 20			Unused Area 93 Type 1 licenses valid for antlerless elk - SEE SECTION 6
93	4	Oct. 1	Nov. 20	50	Limited quota	Antlerless elk - SEE SECTION 6
93	6	Oct. 1	Nov. 20	250	Limited quota	Cow or calf - SEE SECTION 6
94		Oct. 15	Oct. 31		General	Any elk - SEE SECTION 6
94		Nov. 1	Nov. 23		General	Antlerless elk - SEE SECTION 6
94	6	Oct. 1	Nov. 23	450	Limited quota	Cow or calf - SEE SECTION 6
94		Dec. I	Jan. 31			Unused Area 94 Type 6 and Type 7 licenses valid on the Big Piney Hunter Management Area (HMA permission slip required) - SEE SECTION 6
94	7	Nov. 1	Nov. 30	100	Limited quota	Cow or calf valid north of Middle Piney Creek – SEE SECTION 6

Hunt			Seasons			
Area	Type	Opens	Closes	Quota	License	Limitations
95	1	Oct. 15	Nov. 5	200	Limited quota	Any elk - SEE SECTION 6
95	2	Oct. I	Nov. 5	30	Limited quota	Any elk valid within the Green
	=					River Drainage upstream from the
	1					outlet of Lower Green River Lake,
		1				including that portion east and south of Mill Creek - SEE SECTION 6
95	4	Oct. 15	Nov. 5	200	Limited quota	Antlerless elk - SEE SECTION 6
95	5	Oct. I	Oct. 14	25	Limited quota	Antierless elk - SEE SECTION 6  Antierless elk valid within the
93	] 3	Oct. 1	OCI. 14	23	Limited quota	Green River Drainage upstream
	i					from the outlet of Lower Green
	1	=				River Lake, including that portion
		1711				east and south of Mill Creek - SEE
	_					SECTION 6
95	5	Oct. 15	Nov. 5			Unused Area 95 Type 5 licenses
						valid in the entire area – SEE
						SECTION 6
95	6	Oct. 15	Nov. 5	75	Limited quota	Cow or calf - SEE SECTION 6
96		Oct. 15	Oct. 31		General	Any elk - SEE SECTION 6
96	1	Oct. 1	Oct. 31	200	Limited quota	Any elk - SEE SECTION 6
96	1	Nov. I	Nov. 20	_		Unused Area 96 Type 1 licenses
	l					valid for antlerless elk - SEE
0.0	4	0 . 1	N. 00	20	* * * * * * * * * * * * * * * * * * * *	SECTION 6
96	4	Oct. 1	Nov. 20	30	Limited quota	Antlerless elk - SEE SECTION 6
96	4	Nov. 21	Dec. 31		1	Unused Area 96 Type 4 licenses; valid west of the elk fence and south
						of the New Fork Lake Road
96	6	Oct. 1	Nov. 20	200	Limited quota	Cow or calf - SEE SECTION 6
97	<del>                                     </del>	Oct. 1	Oct. 15	200	General	Any elk - SEE SECTION 6
97	<del>                                     </del>	Oct. 16	Nov. 20		General	Antierless elk – SEE SECTION 6
97	1	Sep. 20	Oct. 31	300	Limited quota	Any elk - SEE SECTION 6
97	i	Nov. 1	Nov. 20	300		Unused Area 97 Type 1 licenses
	_					valid for antierless elk - SEE
			_			SECTION 6
97	6	Sep. 20	Nov. 20	125	Limited quota	Cow or calf - SEE SECTION 6
98		Oct. 1	Oct. 15		General	Any elk - SEE SECTION 6
98		Oct. 16	Nov. 20		General	Antlerless elk – SEE SECTION 6
98	I	Sep. 20	Oct. 31	350	Limited quota	Any elk - SEE SECTION 6
98	I	Nov. 1	Nov. 20		П	Unused Area 98 Type 1 licenses
						valid for antlerless elk - SEE
	<u> </u>					SECTION 6
98	4	Sep. 20	Nov. 20	75	Limited quota	Antlerless elk - SEE SECTION 6
98	6	Sep. 20	Nov. 20	300	Limited quota	Cow or calf - SEE SECTION 6
98		Nov. 21	Jan. 31			Unused Area 98 Type 1, Type 4 and
						Type 6 licenses valid for antlerless
						elk between Scab Creek and the
						East Fork River drainage, excluding
						Irish Canyon Creek and Muddy Creek drainages – SEE SECTION 6
						Cicek diamages - SEE SECTION 0

Hunt		Dates of	Seasons			
Area	Type	Opens	Closes	Quota	License	Limitations
99	1	Oct. 1	Oct. 31	200	Limited quota	Any elk
99	1	Nov. 1	Nov. 20			Unused Area 99 Type 1 licenses valid for antlerless elk
99	4	Oct. 1	Nov. 20	225	Limited quota	Antlerless elk
100	1	Oct. 15	Oct. 31	100	Limited quota	Antlered elk
100	4	Oct. 15	Oct. 31	50	Limited quota	Antlerless elk
100	6	Oct. I	Nov. 20	50	Limited quota	Cow or calf valid east of the Red Creek Road (B.L.M. Road 3219) and north of the Rocky Crossing Road (B.L.M. Road 3214) and the Osborne Road (B.L.M. Road 3212)
100	7	Oct. 1	Oct. 31	50	Limited quota	Cow or calf valid east of U.S. Highway 191, south of Sweetwater County Road 17 and Sweetwater County Road 15, and west of Sweetwater County Road 19
102		Oct. 15	Oct. 24		General	Any elk
102		Oct. 25	Nov. 9		General	Antlerless elk
102	6	Oct. 15	Nov. 23	250	Limited quota	Cow or calf
102	6	Dec. 6	Dec. 14			Unused Area 102 Type 6 licenses
102	7	Dec. 15	Jan. 31	25	Limited quota	Cow or calf
103		Oct. 15	Oct. 24		General	Any elk
103		Oct. 25	Nov. 23		General	Antlerless elk
103	6	Oct. 15	Nov. 23	150	Limited quota	Cow or calf
103	6	Nov. 28	Nov. 30			Unused Area 103 Type 6 licenses
103	6	Dec. 20	Jan. 31			Unused Area 103 Type 6 licenses
104		Oct. 15	Oct. 24		General	Any elk
104		Oct. 25	Nov. 23		General	Antlerless elk
104	6	Oct. 15	Nov. 23	700	Limited quota	Cow or calf
104	6	Nov. 28	Nov. 30		<u> </u>	Unused Area 104 Type 6 licenses
104	6	Dec. 6	Dec. 14			Unused Area 104 Type 6 licenses
104	7	Dec. 20	Dec. 31	100	Limited quota	Cow or calf
104	7	Jan. 1	Jan. 31			Unused Area 104 Type 7 licenses valid west of U.S. Highway 30 and east of Lincoln County Road 207 or east of Rock Creek within the Twin Creek drainage
105		Oct. 15	Oct. 31		General	Any elk

Hunt		Dates of	Seasons		MILL STATE	
Area	Type	Opens	Closes	Quota	License	Limitations
106		Oct. 15	Oct. 31		General	Any elk —
106		Nov. I	Nov. 14		General	Antlerless elk
106	I	Nov. 15	Dec. 31	50	Limited quota	Any elk valid west of the Black's Fork River or north of Wyoming Highway 410
106	4	Nov. 15	Dec. 31	100	Limited quota	Antlerless elk
106	4	Jan. 1	Jan. 31			Unused Area 106 Type 4 licenses valid on private land or west of the Black's Fork River or north of Wyoming Highway 410
106	7	Aug. 15	Jan. 31	300	Limited quota	Cow or calf valid on private land or west of the Black's Fork River or north of Wyoming Highway 410
107		Oct. 15	Oct. 31		General	Any elk
107		Nov. 1	Nov. 14		General	Antlerless elk
107	4	Nov. 15	Dec. 31	150	Limited quota	Antlerless elk
107	4	Jan. 1	Jan. 31			Unused Area 107 Type 4 licenses valid off national forest within the Henry's Fork River drainage
107	7	Dec. 15	Jan. 31	50	Limited quota	Cow or calf valid off national forest within the Henry's Fork River drainage
108	1	Oct. 11	Oct. 31	75	Limited quota	Any elk
108	4	Oct. 11	Nov. 30	50	Limited quota	Antlerless elk
108	6	Oct. 11	Nov. 30	150	Limited quota	Cow or calf
108	7	Dec. 1	Jan. 31	500	Limited quota	Cow or calf
108		Dec. 1	Jan. 31			Unused Area 108 Type 1, Type 4 and Type 6 licenses valid for antlerless elk
I10		Oct. 15	Oct. 31		General	Any elk, spikes excluded
I10	6	Oct. 1	Nov. 14	50	Limited quota	Cow or calf
111	1	Oct. 10	Oct. 31	25	Limited quota	Any elk
111	4	Oct. 10	Oct. 31	25	Limited quota	Antlerless elk
111		Nov. 1	Jan. 3 l	II I		Unused Area 111 Type 1 and Type 4 licenses valid for antlerless elk off the Wyoming Game and Fish Commission's Morgan Creek Wildlife Habitat Management Area
111	6	Nov. 1	Jan. 31	125	Limited quota	Cow or calf valid off the Wyoming Game and Fish Commission's Morgan Creek Wildlife Habitat Management Area
113	1	Nov. 5	Nov. 30	50	Limited quota	Any elk
114	I	Oct. 1	Jan. 31	50	Limited quota	Any elk
114	6	Aug. 15	Jan. 31	150	Limited quota	Cow or calf
116	US	Oct. 15	Nov. 10		General	Any elk
116		Nov. 11	Nov. 30		General	Antlerless elk
116	6	Oct. 15	Jan. 3 I	250	Limited quota	Cow or calf
116	8	Aug. 15	Oct. 14	50	Limited quota	Cow or calf valid off national forest

Area   Type   Opens   Closes   Quota   License   Limitations	Hunt		Dates of	Seasons			
117	Area	Type	Opens	Closes	Quota	License	Limitations
17	117		Oct. 15	Nov. 30	275	Limited quota	Any elk
117	117	1	Dec. 1	Jan. 3 I			
117							
117						Limited quota	Antierless elk
118							1
118							
118							1
Mineral X Road (Sweetwater County Road 63 and B.L.M. Road 3206)   1		Ÿ					
120	118	6	Oct. I	Nov. 30	25	Limited quota	
120							
1					-	1	
Valid for antlerless elk	120	1	Oct. 9	Oct. 31	150	Limited quota	Any elk
120	120	1	Nov. 1	Nov. 30			Unused Area 120 Type 1 licenses
120   6							valid for antlerless elk
122   1	120		Oct. 9	Nov. 30	75	Limited quota	Antlerless elk
122		6	Oct. 9	Nov. 30		Limited quota	
Valid for antlerless elk		1	Oct. 15	<u> </u>	75	Limited quota	
122   6	122	1	Dec. 1	Dec. 14			
123						10	
124         1         Oct. 15         Nov. 30         40         Limited quota         Any elk           124         4         Oct. 15         Nov. 30         100         Limited quota         Antlerless elk           124         4         Dec. 1         Dec. 31         Unused Area 124 Type 4 licenses valid on the Tipton Hunter Management Area (HMA permission slip required)           125         1         Jan. 1         Jan. 31         Unused Area 125 Type 1 licenses valid for antlerless elk           125         6         Oct. 1         Jan. 31         200         Limited quota         Cow or calf           125         6         Oct. 1         Jan. 31         200         Limited quota         Cow or calf           126         Oct. 1         Oct. 31         General         Any elk           127         Oct. 1         Oct. 31         General         Any elk           127         Nov. 1         Dec. 31         General         Antlerless elk           128         Oct. 1         Oct. 14         General         Any elk           129         Sep. 1         Oct. 31         General         Any elk           129         Nov. 1         Nov. 30         General         Antlerless elk           129 <td></td> <td>_</td> <td></td> <td></td> <td></td> <td></td> <td></td>		_					
124							•
Dec. I							
Valid on the Tipton Hunter   Management Area (HMA   permission slip required)					100	Limited quota	
Management Area (HMA permission slip required)   125	124	4	Dec. I	Dec. 31			
Dec. 31   Dec. 31   200   Limited quota   Any elk						254	
125         1         Oct. 1         Dec. 31         200         Limited quota         Any elk           125         1         Jan. 31         Unused Area 125 Type 1 licenses valid for antierless elk           125         6         Oct. 1         Jan. 31         200         Limited quota         Cow or calf           126         Oct. 1         Oct. 31         General         Any elk           126         Nov. 1         Nov. 30         General         Antierless elk           127         Oct. 1         Oct. 31         General         Antierless elk           127         Nov. 1         Dec. 31         General         Antierless elk           128         Oct. 1         Oct. 14         General         Any elk           129         Sep. 1         Oct. 31         General         Antierless elk           129         Nov. 1         Nov. 30         General         Antierless elk           129         Sep. 1         Nov. 30         Limited quota         Cow or calf							
125         1         Jan. 1         Jan. 31         Unused Area 125 Type 1 licenses valid for antlerless elk           125         6         Oct. 1         Jan. 31         200         Limited quota         Cow or calf           126         Oct. 1         Oct. 31         General         Any elk           126         Nov. 1         Nov. 30         General         Antlerless elk           127         Oct. 1         Oct. 31         General         Any elk           127         Nov. 1         Dec. 31         General         Antlerless elk           128         Oct. 1         Oct. 14         General         Any elk           129         Sep. 1         Oct. 31         General         Antlerless elk           129         Nov. 1         Nov. 30         General         Antlerless elk           129         6         Sep. 1         Nov. 30         Limited quota         Cow or calf	10.5		0				
valid for antierless elk		-			200	Limited quota	
125         6         Oct. 1         Jan. 31         200         Limited quota         Cow or calf           126         Oct. 1         Oct. 31         General         Any elk           126         Nov. 1         Nov. 30         General         Antlerless elk           127         Oct. 1         Oct. 31         General         Any elk           127         Nov. 1         Dec. 31         General         Antlerless elk           128         Oct. 1         Oct. 14         General         Any elk           129         Sep. 1         Oct. 31         General         Antlerless elk           129         Nov. 1         Nov. 30         General         Antlerless elk           129         6         Sep. 1         Nov. 30         Limited quota         Cow or calf	125	1	Jan. I	Jan. 31			Unused Area 125 Type 1 licenses
126         Oct. 1         Oct. 31         General         Any elk           126         Nov. 1         Nov. 30         General         Antlerless elk           127         Oct. 1         Oct. 31         General         Any elk           127         Nov. 1         Dec. 31         General         Antlerless elk           128         Oct. 1         Oct. 14         General         Any elk           129         Sep. 1         Oct. 31         General         Any elk           129         Nov. 1         Nov. 30         General         Antlerless elk           129         6         Sep. 1         Nov. 30         Limited quota         Cow or calf	125	6	Oct. 1	Jan. 31	200	Limited quota	
126         Nov. 1         Nov. 30         General         Antlerless elk           127         Oct. 1         Oct. 31         General         Any elk           127         Nov. 1         Dec. 31         General         Antlerless elk           128         Oct. 1         Oct. 14         General         Any elk           129         Sep. 1         Oct. 31         General         Any elk           129         Nov. 1         Nov. 30         General         Antlerless elk           129         6         Sep. 1         Nov. 30         Limited quota         Cow or calf							
127         Oct. 1         Oct. 31         General         Any elk           127         Nov. 1         Dec. 31         General         Antlerless elk           128         Oct. 1         Oct. 14         General         Any elk           129         Sep. 1         Oct. 31         General         Any elk           129         Nov. 1         Nov. 30         General         Antlerless elk           129         6         Sep. 1         Nov. 30         Limited quota         Cow or calf							
127         Nov. 1         Dec. 31         General         Antlerless elk           128         Oct. 1         Oct. 14         General         Any elk           129         Sep. 1         Oct. 31         General         Any elk           129         Nov. 1         Nov. 30         General         Antlerless elk           129         6         Sep. 1         Nov. 30         Limited quota         Cow or calf						<del>-</del>	
128         Oct. 1         Oct. 14         General         Any elk           129         Sep. 1         Oct. 31         General         Any elk           129         Nov. 1         Nov. 30         General         Antlerless elk           129         6         Sep. 1         Nov. 30         200         Limited quota         Cow or calf							
129         Sep. 1         Oct. 31         General         Any elk           129         Nov. 1         Nov. 30         General         Antlerless elk           129         6         Sep. 1         Nov. 30         200         Limited quota         Cow or calf						<del></del>	
129         Nov. 1         Nov. 30         General         Antlerless elk           129         6         Sep. I         Nov. 30         200         Limited quota         Cow or calf						·	
129 6 Sep. 1 Nov. 30 200 Limited quota Cow or calf						·	
		6			200	+	
130     Oct. 1   Oct. 23   General   Anvelk	130		Oct. 1	Oct. 23		General	Any elk

Please see Important Hunting Information section of the Elk Hunting Regulations brochure regarding Chronic Wasting Disease.

Section 3. Special Archery Seasons. Hunt Areas listed in this Section shall have special archery hunting seasons during the dates specified in this Section. Archers shall possess a general elk license or a limited quota elk license in addition to an archery license in order to hunt elk during any special archery season. Archers with limited quota Type 9 elk licenses are not required to obtain an archery license. There is no special archery season for license types with a closing date prior to September 1 as specified in Section 2.

Special Archery Seasons	Dates of	Seasons
Hunt Areas	Opens	Closes
1, 6-16, 19, 21-25, 27, 28, 30-34, 47-49, 54-56, 58, 59, 61-64, 83, 87-96, 99, 100, 102-111, 113, 114, 116-118, 120, 122-128, 130	Sep. 1	Sep. 30
3	Sep. 1	Sep. 14
35-37, 41, 45, 67-69	Sep. 15	Sep. 30
60, 70, 71, 73, 97, 98	Sep. I	Sep. 19
78, 80-82, 84-86	Sep. I	Sep. 25

Archers with general or limited quota Type 1, 2, 3 or 0 elk licenses may hunt any elk in the Hunt Area(s) or portion of Hunt Area(s) specified in Section 2.

Archers with limited quota Type 4, 5, 6, 7 or 8 elk licenses may hunt antlerless elk in the Hunt Area(s) or portion of the Hunt Area(s) allowed on the earliest opening date for which their license type is valid as specified in Section 2.

Archers with the following limited quota license types may hunt the entire area during the special archery season.

Hunt Areas	Type
33, 56	4
45, 95	5
7, 9, 10, 16, 37, 41, 61, 63, 67, 78, 84, 85	6
64	7

Section 4. Disabled Hunter Season Extension. Any person qualified for and in possession of a Disabled Hunter Permit issued by the Department in accordance with Commission regulation may hunt elk five (5) days prior to the earliest opening date in the Hunt Area(s) and for the sex of elk set forth by the limitations of their license as specified in Section 2 of this Chapter, excluding areas within Grand Teton National Park (Hunt Areas 75 and 79) and the National Elk Refuge (Hunt Area 77).

Section 5. Youth Elk Seasons. Youth hunters who possess a full price youth elk license valid for the taking of an antlered elk may take any elk during an antlered elk season in the Hunt Area(s) where their license is valid as specified in Section 2 of this Chapter, excluding areas within Grand Teton National Park (Hunt Areas 75 and 79) and the National Elk Refuge (Hunt Area 77).

Section 6. Elk Feedground Special Management Permit. The Department's elk feedground program is a special management program that requires additional expenditures for the feeding of wildlife. An Elk Feedground Special Management Permit shall be required of any person who hunts elk in the Hunt Areas identified in subsection (a) of this section. The Elk Feedground Special Management Permit shall be in possession of any person while hunting elk in those hunt areas and shall be immediately produced upon request from an authorized Department representative. Any person who purchases an Elk Feedground Special Management Permit for the purpose set forth in this section shall sign his name in ink across the face of the permit. Hunters who acquire an elk feedground special management permit through the Electronic Licensing Service (ELS) shall not be required to meet the signature provision of this section. The permit shall be available at Cheyenne Headquarters, Department Regional Offices and at designated license selling agents.

(a) Elk Hunt Areas 70, 71, 75, 77-98.

Section 7. Regulations Governing Elk Hunting in Grand Teton National Park (Hunt Areas 75 and 79) and the National Elk Refuge (Hunt Area 77).

- (a) NO HUNTER MAY HARVEST MORE THAN ONE (I) ELK IN GRAND TETON NATIONAL PARK.
- (b) Successful completion of a hunter safety course is required, regardless of a hunter's age, prior to hunting in Grand Teton National Park and a hunter safety certificate shall be in possession when hunting elk.
- (c) A Park or National Elk Refuge Permit is required prior to hunting elk and shall be in possession while hunting elk in Grand Teton National Park or the National Elk Refuge.
- (d) That portion of Hunt Area 75 beginning at the Lost Creek Road (U.S.F.S. Road 30340) at U.S. Highway 26-89-191; easterly along said road to the Grand Teton National Park boundary; southerly along said boundary to the intersection with the Shadow Mountain-Kelly Road (U.S.F.S. Road 30340) and the Antelope Flats Road at Carpenter Draw; southerly and westerly along said road to U.S. Highway 26-89-191; northeasterly along said highway to the Lost Creek Road (U.S.F.S. Road 30340) shall be known as the Antelope Flats portion of the hunt area.
- (e) That portion of Hunt Area 75 beginning where U.S. Highway 191 crosses Ditch Creek; northerly along said highway to the Deadmans Bar Access Road; westerly along said road to the eastern most bank of the main channel of the Snake River; southerly along said river to the confluence of Ditch Creek and the Snake River; easterly along said creek to U.S. Highway 191 shall be known as the Snake River Bottom of the hunt area.
- (f) An area one-quarter (1/4) mile wide along either side of U.S. Highway 26-89-191 shall be closed to all elk hunting within Grand Teton National Park.
- (g) An area within one-half (1/2) mile of buildings as indicated on the detailed Area 75 and 79 hunt area maps provided with a park permit shall be closed to elk hunting in Grand Teton National Park. Buildings not included in this closure include those within the Gros Ventre Campground, all stand-alone toilets or well houses, the McCollister Cabin, the Shane Cabin, the Cunningham Cabin, the Cowboy Cabin and the Elk Ranch buildings.
- (h) A portion of Hunt Area 75 in the SW one-quarter (1/4) of Section 22, T43N, R115W, S one-half (1/2), S one-half (1/2) of Sections 3 and 4, T42N, R115W shall be closed to elk hunting, as posted in the field.
- (i) Legal firearms include rifles with a barrel bore diameter of at least .24 caliber that fire a cartridge that is two (2) inches or more in length. The use of handguns and archery equipment for hunting are prohibited in Grand Teton National Park.

#### Section 8. Hunt Area Descriptions.

Area and Number.

Area 1. Black Hills. Beginning where the north boundary of the Black Hills National Forest crosses the Wyoming-South Dakota state line; southerly along said line to U.S.F.S. Road 807; northwesterly along said road to Moskee; northerly along the Moskee Road to its junction with U.S.F.S. Road 863; northerly along said road to the Black Hills National Forest boundary marker and one-quarter (1/4) mile south of Ranch A; easterly along said boundary to the Wyoming-South Dakota state line.

- Area 2. Fortification. Beginning where the Wild Horse Road (Sheridan County Road 38) crosses the Powder River at Arvada; easterly along said road to the Echeta Road (Sheridan County Road 293); southeasterly along said road to the Montgomery Road; westerly along said road to the Kingsbury Road; southerly along said road to Interstate Highway 90; westerly along said highway to the Powder River; northerly down said river to the Wild Horse Road (Sheridan County Road 38).
- Area 3. Rawhide. Beginning at the intersection of U.S. Highway 20 and U.S. Highway 85 in the town of Lusk; easterly along U.S. Highway 20 to the Wyoming-Nebraska state line; southerly along said line to the Colorado state line; westerly along said state line to U.S. Interstate 25; northerly along said highway to U.S. Highway 26; easterly along said highway to the North Platte River; northerly and westerly up said river to Interstate Highway 25; northerly along said Interstate to U.S. Highway 20; easterly along said highway to the intersection of U.S. Highway 20 and U.S. Highway 85 in the town of Lusk.
- Area 6. Pole Mountain. Beginning at the city of Laramie and U.S. Highway 30-287; northerly along said highway to Wyoming Highway 34; northerly and easterly along said highway to Interstate Highway 25; southerly along said highway to the Wyoming-Colorado state line; westerly along said line to U.S. Highway 287; northerly along said highway to the city of Laramie and U.S. Highway 30-287.
- Area 7. Laramie Peak. Beginning at the confluence of Deer Creek and the North Platte River in the town of Glenrock; easterly and southerly down said river to the town of Guernsey and U.S. Highway 26; westerly along said highway to Interstate Highway 25; southerly along said highway to Wyoming Highway 34; southwesterly along said highway to U.S. Highway 30-287; northwesterly along said highway to Wyoming Highway 487 at the town of Medicine Bow; northerly along said highway to; the Little Medicine Bow River; northeasterly and northerly along said river to the Shirley Ridge Road (Carbon County Road 2E); northwesterly along said road to Wyoming Highway 487; northwesterly along said highway to the Lone Tree Road (B.L.M. Road 3141); northerly along said road to the Spring Creek Road; easterly along said road to the Bates Creek Road (Natrona County Road 402); northeasterly along said road to the Squaw Springs Trail Road; northeasterly along said road to U.S.F.S. Road 660; easterly along said road to Curry Creek; northwesterly down said creek to Deer Creek; northerly down said creek to the North Platte River at the town of Glenrock.
- Area 8. Boulder Ridge. Beginning at the city of Laramie and U.S. Highway 287; southerly along said highway to the Wyoming-Colorado state line; westerly along said line to Wyoming Highway 10; northerly along said highway to Wyoming Highway 230 at Woods Landing; northeasterly along said highway to U.S. Highway 287 at the city of Laramie.
- Area 9. South Snowy Range. Beginning at the city of Laramie and Wyoming Highway 230; southwesterly along said highway to Woods Landing and Wyoming Highway 10; southerly along said highway to the Wyoming-Colorado state line; westerly along said line to Wyoming Highway 230; northeasterly along said highway to U.S.F.S. Road 512; northwesterly along said road to U.S.F.S. Road 543; northerly along said road to Douglas Creek at Keystone; northerly up said creek to the divide between the Laramie River and the North Platte River; northerly along said divide to Wyoming Highway 130; easterly along said highway to Wyoming Highway 230.
- Area 10. Rock Creek. Beginning at the city of Laramie and Wyoming Highway 130; westerly along said highway to the divide between the Laramie River and the North Platte River; northerly along said divide to the divide between the Medicine Bow River and the Laramie River at Medicine Bow Peak; northeasterly along said divide to Sheep Lake Trail 389; northwesterly along said trail to Deep Creek; northeasterly down said creek to Rock Creek; northeasterly down said creek to Interstate Highway 80 at Arlington; southeasterly along said highway to Wyoming Highway 130.
- Area 11. Medicine Bow River. Beginning where Interstate Highway 80 crosses Rock Creek at Arlington; southwesterly up said creek to Deep Creek; southwesterly up said creek to Sheep Lake Trail 389; southeasterly along said trail to the divide between the Laramie River and the Medicine Bow River;

southwesterly along said divide to Medicine Bow Peak and the divide between the Medicine Bow River and Brush Creek; northwesterly along said divide to U.S.F.S. Road 103; northwesterly along said road to the North Brush Creek Road (U.S.F.S. Road 100); northerly along said road to the Sand Lake Road (U.S.F.S. Road 101); northwesterly along said road to the Cedar Pass Road (U.S.F.S. Road 261); southwesterly along said road to U.S.F.S. Road 115; northerly along said road to the Pass Creek Basin Road; northerly along said road to the Pass Creek Road (Carbon County Road 404); northerly along said road to Wyoming Highway 72; northwesterly along said highway to Interstate Highway 80 at the west Elk Mountain interchange; southeasterly along said highway to Rock Creek.

- Area 12. Kennaday Peak. Beginning at the junction of the North Platte River and Interstate Highway 80 at Fort Steele Bridge; easterly along said highway to Wyoming Highway 130 at the Saratoga interchange; southerly along said highway to the Pass Creek Road (Carbon County Road 404); easterly along said road to the Pass Creek Basin Road; southerly along said road to U.S.F.S. Road 115; southerly along said road to the Cedar Pass Road (U.S.F.S. Road 261); northeasterly along said road to the Sand Lake Road (U.S.F.S. Road 101); southeasterly along said road to the North Brush Creek Road (U.S.F.S. Road 100); southerly along said road to U.S.F.S. Road 103; southeasterly along said road to the divide between Brush Creek and the Medicine Bow River; southeasterly along said divide to Medicine Bow Peak and the Laramie River-North Platte River divide; southerly along said divide to Wyoming Highway 130; westerly and northerly along said highway to the North Platte River at Saratoga; northwesterly down said river to Interstate Highway 80.
- Area 13. Encampment River. Beginning where the Continental Divide crosses the Wyoming-Colorado state line; northerly along said divide to Wyoming Highway 70; easterly along said highway to Wyoming Highway 230; southeasterly along said highway to the Wyoming-Colorado state line; westerly along said line to the Continental Divide.
- Area 15. Spring Creek. Beginning where Wyoming Highway 71 (Rawlins Sandstone Road) crosses the Continental Divide; northerly along said highway to Sage Creek; easterly down said creek to the North Platte River; southerly up said river to Wyoming Highway 130; southerly along said highway to Wyoming Highway 230; southeasterly along said highway to Wyoming Highway 70; westerly along said highway to the Continental Divide; northerly along said divide to Wyoming Highway 71.
- Area 16. Shirley Mountain. Beginning at the junction of Interstate Highway 80 and the North Platte River; northeasterly down said river to Wyoming Highway 220 at Government Bridge; northeasterly along said highway to the Bolton Creek Road (Natrona County Road 404); southeasterly along said road to the Bates Hole Stock Trail (Natrona County Road 403); southeasterly along said road to Wyoming Highway 487; southerly along said highway to the Shirley Ridge Road (Carbon County Road 2E); easterly and southerly along said road to the Little Medicine Bow River; southerly and southwesterly along said river to Wyoming Highway 487; southerly along said highway to U.S. Highway 30-287 at the town of Medicine Bow; southwesterly along said highway to Interstate Highway 80; westerly along said interstate to the North Platte River.
- Area 19. Muddy Mountain. Beginning at the confluence of Deer Creek and the North Platte River at the town of Glenrock; southerly up said creek to Curry Creek; southeasterly up said creek to U.S.F.S. Road 660; northwesterly along said road to the Squaw Springs Trail Road; southwesterly along said road to the Bates Creek Road (Natrona County Road 402); southwesterly along said road to the Spring Creek Road; westerly along said road to the Lone Tree Road (B.L.M. Road 3141); southerly along said road to Wyoming Highway 487; northwesterly along said highway to the Bates Hole Stock Trail (Natrona County Road 403); northwesterly along said road to the Bolton Creek Road (Natrona County Road 404); northwesterly along said road to Wyoming Highway 220; southwesterly along said highway to the North Platte River at Government Bridge; easterly down said river to Wyoming Highway 95.
- Area 21. Baggs. Beginning at the junction of Wyoming Highway 789 and the Wyoming-Colorado state line; northerly along said highway to Muddy Creek north of Dad; easterly up said

creek to the Muddy Creek Road (B.L.M. Road 3306); easterly along said road to Miller Hill Road (B.L.M. Road 3328); southeasterly along said road to the McCarty Canyon Road (Carbon County Road 503); northeasterly along said road to the Sage Creek Road (Carbon County Road 401); southerly along said road to the Continental Divide at Middlewood Hill; southerly along said divide to the Wyoming-Colorado state line; westerly along said line to Wyoming Highway 789.

- Area 22. Ferris. Beginning where Wyoming Highway 287 intersects Wyoming Highway 220 at Muddy Gap Junction; northeasterly along Wyoming Highway 220 to the Buzzard Road (Natrona County Road 410-Carbon County Road 497); southerly along said road to the South Ferris Road (Carbon County Road 100); westerly along said road to U.S. Highway 287; northerly along said highway to Muddy Gap Junction.
- Area 23. Rattlesnake. Beginning where Wyoming Highway 220 intersects the Dry Creek Road (Natrona County Road 321); northwesterly along said road to the Gas Hills Road (Natrona County Road 212); northeasterly along said road to U.S. Highway 20-26 at the town of Waltman; easterly along said highway to the North Platte River at the city of Casper; southwesterly up said river to the Kortes Road (Natrona County Road 407); northerly along said road to Wyoming Highway 220; westerly along said highway to the Dry Creek Road (Natrona County Road 321).
- Area 24. Green Mountain. Beginning at the junction of U.S. Highway 287 and Wyoming Highway 220; southerly along U.S. Highway 287 to Wyoming Highway 73; westerly along said highway to the Bairoil Road (Sweetwater County Road 22); westerly along said road to the Wamsutter-Crooks Gap Road (Fremont County Road 318 and Sweetwater County Road 23); northerly along said road to the Three Forks-Atlantic City Road (B.L.M. Road 2317); westerly along said road to the Bison Basin Road (Fremont County Road 281 and B.L.M. Road 3221); northerly along said road to U.S. Highway 287; easterly along said highway to Wyoming Highway 220.
- Area 25. South Pass. Beginning where U.S. Highway 287 crosses the south boundary of the Wind River Reservation; easterly along said boundary to Wyoming Highway 135; southerly along said highway to U.S. Highway 287 at Sweetwater Station; easterly along said highway to the Bison Basin Road (Fremont County Road 281 and B.L.M. Road 3221); southerly along said road to the Three Forks Road-Atlantic City Road (B.L.M. Road 2317); westerly along said road to the Sweetwater River at Phelps-Dodge Bridge; southwesterly up said river to Wyoming Highway 28; northeasterly up said highway to U.S. Highway 287; northerly along said highway to the south boundary of the Wind River Reservation.
- Area 27. Upper Sweetwater. Beginning where Wyoming Highway 28 crosses the Sweetwater River; northwesterly up said river to the divide between the Sweetwater River and the Popo Agie River drainages at Sweetwater Gap; southeasterly along said divide to Granite Peak and the head of Willow Creek; southeasterly down said creek to Wyoming Highway 28; southwesterly along said highway to the Sweetwater River.
- Area 28. Cony Mountain. Beginning where U.S. Highway 287 crosses the south boundary of the Wind River Reservation; southeasterly along said highway to Wyoming Highway 28; southwesterly along said highway to Willow Creek; northwesterly up said creek to the divide between the Sweetwater River and Popo Agie River drainages at Granite Peak; northwesterly along said divide to the Continental Divide; northwesterly along said divide to the south boundary of the Wind River Reservation; easterly along said boundary to U.S. Highway 287.
- Area 30. Aspen Mountain. Beginning where Interstate Highway 80 crosses the Green River; easterly along said highway to the town of Rock Springs and Wyoming Highway 430; southeasterly along said highway to the Mud Springs Road (Sweetwater County Road 32); southwesterly along said road to Aspen Mountain Road (Sweetwater County Road 27); southerly along said road to Clay Basin Pipeline Road (Sweetwater County Road 71); southwesterly along said road to the Ramsey Ranch Road (Sweetwater County Road 34); westerly along said road to U.S. Highway 191; westerly along said highway

to the Ramsey Ranch Road (Sweetwater County Road 34); northerly along said road to Sage Creek Road (Sweetwater County Road 36); westerly along said road to Sage Creek; westerly down said creek to Flaming Gorge Reservoir; northerly along the east shore of said reservoir to the Green River; northeasterly then northwesterly up said river to Interstate Highway 80.

- Area 31. Little Mountain. Beginning where the east shore of Flaming Gorge Reservoir crosses the Wyoming-Utah state line; northerly along the east shore of Flaming Gorge Reservoir to its confluence with Sage Creek; easterly up said creek to the Sage Creek Road (Sweetwater County Road 36); easterly along said road to the Ramsey Ranch Road (Sweetwater County Road 34); southerly along said road to U.S. Highway 191; southerly along said highway to the Wyoming-Utah state line; westerly along said line to the east shore of Flaming Gorge Reservoir.
- Area 32. Pine Mountain. Beginning where Wyoming Highway 430 crosses the Wyoming-Colorado state line; westerly along said line to the Wyoming-Utah state line; westerly along said line to U.S. Highway 191; northerly along said highway to the Ramsey Ranch Road (Sweetwater County Road 34); easterly along said road to the Clay Basin Pipeline Road (Sweetwater County Road 71); northeasterly along said road to the Aspen Mountain Road (Sweetwater County Road 27); northerly along said road to the Mud Springs Road (Sweetwater County Road 32); northeasterly long said road to Wyoming Highway 430; southerly along said highway to the Wyoming-Colorado state line.
- Area 33. Middle Fork. Beginning at the Kaycee interchange on Interstate Highway 25; southeasterly along said highway to the Midwest interchange and the Smoky Gap Road (Natrona County Road 115); westerly along said road to the Dead Horse Road (Natrona County Road 114); southwesterly along said road to the Wild Horse Trail Road (Natrona County Road 113); westerly along said road to the 33 Mile Road (Natrona County Road 110); northwesterly along said road to the Hazelton Road (Washakie County Road 81); northerly along said road to the Barnum Mountain Road; easterly along said road to the Barnum Road (Johnson County Road 78) at the town of Barnum; easterly along said road to Wyoming Highway 190; northeasterly along said road to Wyoming Highway 191; easterly along said highway to Interstate Highway 25.
- Area 34. Upper Powder River. Beginning at the junction of Wyoming Highway 196 and the Crazy Woman Canyon Road (Johnson County Road 14); southerly along said highway to Wyoming Highway 191 at the town of Kaycee; westerly along said highway to Wyoming Highway 190; westerly along said highway to the town of Barnum and the Barnum Mountain Road; westerly along said road to the Hazelton Road (Washakie County Road 81-Johnson County Road 3); northerly along said road to the Gold Mine Road (U.S.F.S. Road 452); northerly along said road to the Canyon Creek Road (U.S.F.S. Road 25); northerly along said road to U.S. Highway 16; easterly along said highway to the Crazy Woman Canyon Road; easterly along said road to Wyoming Highway 196.
- Area 35. Hunter Mesa. Beginning where U.S. Highway 87 business loop crosses French Creek; southerly along said highway to Wyoming Highway 196; southerly along said highway to the Crazy Woman Canyon Road (Johnson County Road 14); westerly along said road to U.S. Highway 16; westerly along said highway to the divide along the Big Horn Mountain range at Powder River Pass; northwesterly along said divide to North Clear Creek; easterly down said creek to the North Fork Ditch; easterly down said ditch to French Creek; easterly down said creek to the U.S. Highway 87 business loop.
- Area 36. Rock Creek. Beginning where Interstate Highway 90 crosses Piney Creek; southeasterly along said highway to Interstate Highway 25; southerly along said highway to French Creek east of the town of Buffalo; westerly up said creek to the North Fork Ditch; westerly up said ditch to the North Fork of Clear Creek; westerly up said creek to the divide along the Big Horn Mountain range; northerly along said divide to South Piney Creek; northeasterly down said creek to Piney Creek; easterly down said creek to Interstate Highway 90.

- Area 37. Goose. Beginning at the junction of U.S. Highway 14 and Interstate Highway 90 east of the town of Ranchester; southerly along said highway to Piney Creek; westerly up said creek to South Piney Creek; southwesterly up said creek to the divide along the Big Horn Mountain range; northwesterly along said divide to the Woodchuck Pass Road (U.S.F.S. Road 226); northerly along said road to the Goose (Red Grade) Road (U.S.F.S. Road 26); northwesterly along said road to the Black Mountain Road (U.S.F.S. Road 16); northeasterly along said road to U.S. Highway 14; easterly along said road to Interstate Highway 90.
- Area 38. Tongue. Beginning where Interstate Highway 90 crosses the Wyoming-Montana state line; southeasterly along said highway to U.S. Highway 14; westerly along said highway to the Black Mountain Road (U.S.F.S. Road 16); southerly along said road to the Goose (Red Grade) Road (U.S.F.S. Road 26); southerly along said road to the Woodchuck Pass Road (U.S.F.S. Road 226); southerly along said road to Woodchuck Pass and the divide along the Big Horn Mountain range; northwesterly along said divide to U.S. Highway 14 at Granite Pass; northerly along said highway to the Hunt Mountain Road (U.S.F.S. Road 10); northwesterly along said road to U.S. Highway 14A; westerly along said highway to the Devils Canyon Road (U.S.F.S. Road 14); northerly along said road to the Sheep Mountain Road (U.S.F.S. Road 11); northerly along said road to the Wyoming-Montana state line; easterly along said line to Interstate Highway 90.
- Area 39. Deer Creek. Beginning where U.S. Highway I4A crosses the Big Horn River; northerly down said river to the Wyoming-Montana state line; easterly along said line to the Sheep Mountain Road (U.S.F.S. Road 11); southerly along said road to the Devils Canyon Road (U.S.F.S. Road 14); southerly along said road to U.S. Highway I4A; westerly along said highway to the Big Horn River.
- Area 40. Horse Creek. Beginning on the Big Horn River in the town of Greybull; northerly down said river to U.S. Highway 14A; easterly along said highway to the Hunt Mountain Road (U.S.F.S. Road 10); southeasterly along said road to U.S. Highway 14 at Granite Pass; southwesterly along said highway to the Big Horn River at the town of Greybull.
- Area 41. Medicine Lodge. Beginning where U.S. Highway 14 crosses the Bighorn River in the town of Greybull; easterly along said highway to Granite Pass and the divide along the Bighorn Mountain range; southeasterly along said divide to the divide between Medicine Lodge Creek and Paint Rock Creek; southwesterly along said divide to the Cold Springs Road (U.S.F.S. Road 344) at the Upper Medicine Lodge Lake; southwesterly along said road to the Alkali Road (U.S.F.S. Road 338-B.L.M. Road 1111); southerly along said road to Wyoming Highway 31; westerly along said highway to the Bighorn River at the town of Manderson; northerly down said river to U.S. Highway 14 in the town of Greybull.
- Area 45. Paint Rock Creek. Beginning where U.S. Highway 16 crosses the Big Horn River in the town of Worland; northerly down said river to Wyoming Highway 31 at the town of Manderson; easterly along said highway to the Cold Springs Road (B.L.M. /U.S.F.S. Road 344); northeasterly along said road to the divide between Medicine Lodge Creek and Paint Rock Creek at Upper Medicine Lodge Lake; easterly along said divide to the divide along the Big Horn Mountain range; southeasterly along said divide to U.S. Highway 16 at Powder River Pass; westerly along said highway to the Canyon Creek Road (U.S.F.S. Road 25); southerly along said road to the Gold Mine Road (U.S.F.S. Road 452); southerly along said road to the Bighorn National Forest boundary; westerly along said boundary to U.S. Highway 16; westerly along said highway to the Bighorn River in the town of Worland.
- Area 47. Copper Mountain. Beginning where the Big Horn River intersects Wyoming Highway 172 (Black Mountain Road); easterly along said highway to the Kirby Creek Road (Hot Springs County Road 7); southerly along said road to the Bridger Creek Road (Fremont County Road 259); southerly along said road to the Badwater Road (Fremont County Road 117); southeasterly along said road to the Lysite-Moneta Road (Fremont County Road 176); southerly along said road to U.S. Highway 20-26; westerly along said highway to the town of Shoshoni; northerly along U.S. Highway 20 to the Wind River

Reservation boundary; north and west along said boundary to the Big Horn River; northerly down said river to Wyoming Highway 172.

Area 48. Upper Nowood. Beginning at the town of Moneta and U.S. Highway 20-26; northerly along the Lysite-Moneta Road (Fremont County Road 176) to the Badwater Road (Fremont County Road 117) at the town of Lysite; westerly along said road to the Bridger Creek Road (Fremont County Road 259); northerly along the Bridger Creek Road to the Kirby Creek Road (Hot Springs County Road 7); northerly along said road to Wyoming Highway 172 (Black Mountain Road); easterly along said road to the Murphy Dome-Mud Creek Road (B.L.M. Road 1409); northeasterly along said road to the Nowater Stock Drive Road (B.L.M. Road 1404); easterly along said road to the Upper Nowood Road; northeasterly along said road to Deep Creek; southerly up said creek to Lost Creek; southerly up said creek to the Cherry Creek Hill Stock Drive Road; northeasterly along said road to the Hazelton Road (Washakie County Road 6215); southwesterly along said road to Natrona County Road 109; southwesterly along said road to the North Fork of Buffalo Creek; southwesterly along said creek to the divide between the Middle Fork and North Fork of Buffalo Creek; westerly along said divide to the divide between Badwater Creek, Deep Creek and Buffalo Creek; southwesterly along said divide to Badwater Creek; southwesterly along said creek to Natrona County Road 101; southwesterly along said road to Natrona County Road 102; southerly along said road to Natrona County Road 103; southeasterly along said road to Natrona County Road 104; southerly along said road to Waltman and U.S. Highway 20-26; westerly along said highway to the town of Moneta.

Area 49. Otter Creek. Beginning at the junction of U.S. Highway 16 and the Bighorn National Forest Boundary approximately nine (9) miles east of the town of Ten Sleep; easterly along said boundary to the Gold Mine Road (U.S.F.S. Road 452); southerly along said road to the Hazelton Road (Big Horn Divide Road-Johnson County Road 3); southerly along said road to the Cherry Creek Hill Stock Drive Road; southwesterly down said road to Lost Creek; northwesterly down said creek to Deep Creek; northwesterly down said creek to the Upper Nowood Road; southwesterly along said road to the Nowater Stock Drive (B.L.M. Road 1404); westerly along said road to the Murphy Dome-Mud Creek Road (B.L.M. Road 1409); southerly along said road to Wyoming Highway 172 (Black Mountain Road); westerly along said highway to the Big Horn River; northerly along said river to U.S. Highway 16; easterly along said highway to the Bighorn National Forest boundary.

Area 51. Sunlight-Crandall. Beginning at Wyoming Highway 212 where it crosses the Wyoming-Montana state line east of Twin Lakes; southwesterly along said highway to Morrison Jeep Trail (U.S.F.S. Road 120); southeasterly along said road to the Clark's Fork River; all of the south drainage of the Clark's Fork River north of and including the Sunlight Creek drainage, but excluding the Elk Creek drainage; northerly up the Yellowstone National Park border to the Wyoming-Montana state line; easterly along said line to Wyoming Highway 212 line east of Twin Lakes.

Area 53. Trout Peak. All of the drainages of Elk Creek, Dead Indian Creek, Jim Creek, Trout Creek and Rattlesnake Creek.

Area 54. Bald Ridge. Beginning where Wyoming Highway 212 crosses the Wyoming-Montana state line on the Beartooth Plateau; southwesterly along said highway to the Morrison Jeep Trail (U.S.F.S. Road 120); southeasterly along said road to the Clark's Fork River; westerly along said river to the divide between Dead Indian Creek and Dead Indian Gulch; southerly along said divide to the divide between Dead Indian Creek; southerly along said divide to the divide between Rattlesnake Creek and Pat O'Hara Creek; southerly and easterly along said divide to the divide between Rattlesnake Creek and Trail Creek; southeasterly along said divide to Wyoming Highway 14-16-20; easterly along said highway to the Bighorn River; northerly along said river to the Wyoming-Montana state line; westerly along said line to Wyoming Highway 212 on the Beartooth Plateau.

- Area 55. Grinnell. All of the north and west drainage of the North Fork of the Shoshone River down to but excluding the drainage of Sweetwater Creek; all of the south drainage of the North Fork of the Shoshone River down to but excluding the drainage of Elk Fork Creek.
- Area 56. Wapiti Ridge. All of the drainage of the North Fork of the Shoshone River below and including the drainage of Sweetwater Creek and above the drainage of Jim Creek; all of the south drainage of the North Fork of the Shoshone River below and including the drainage of Elk Fork Creek; all of the north and west drainage of the South Fork of the Shoshone River below and including the drainage of Ishawooa Creek.
- Area 58. Sage Creek. Beginning where Wyoming Highway 120 leaves the town of Cody; southerly along said highway to Meeteetse Rim; westerly along said rim to the divide between the Greybull River and the South Fork of the Shoshone River; westerly along said divide to the west fork of Belknap Creek; northwesterly down said creek to the South Fork of the Shoshone River; northeasterly down said river to the town of Cody.
- Area 59. Boulder Basin. All of the south and east drainage of the South Fork of the Shoshone River, west of the west fork and mainstream of Belknap Creek; down to the South Fork of the Shoshone River; all of the north and west drainage of the South Fork of the Shoshone River, above the drainage of Ishawooa Creek.
- Area 60. Thorofare. All of the drainage of the Yellowstone River upstream from Yellowstone Lake outside of Yellowstone National Park.
- Area 61. North Greybull River. All of the north and west drainage of the Greybull River west of Wyoming Highway 120.
- Area 62. South Greybull River. All of the south and east drainage of the Greybull River located west of the mouth of the Wood River; all of the north and west drainage of the Wood River.
- Area 63. Wood River-Gooseberry Creek. All of the south and east drainage of the Wood River; all of the south and east drainage of the Greybull River located east of the mouth of the Wood River; all of the drainage of Gooseberry Creek located west of Wyoming Highway 120.
- Area 64. Owl Creek. Beginning where the divide between Gooseberry Creek and Grass Creek crosses Wyoming Highway 120; southeasterly along said highway to the Big Horn River; southerly up said river to the Wind River Reservation boundary; westerly, then northerly, then westerly along said boundary to the divide between Owl Creek and the South Fork of the Wood River; northeasterly along said divide to the divide between Cottonwood Creek and Gooseberry Creek; northeasterly along said divide to the divide between Gooseberry Creek and Grass Creek; easterly along said divide to Wyoming Highway 120; in addition, all non-Indian fee title lands in that portion of Hot Springs County within the exterior boundaries of the Wind River Reservation.
- Area 66. Basin. All of the area west of the Big Horn River; south of U.S. Highway 14-16-20 and U.S. Highway 14, east of Wyoming Highway 120 and north of Broadway Street in the town of Thermopolis.
- Area 67. Wiggins Fork. All of the drainage of the Wind River that lies north of U.S. Highway 287 and west of the Wind River Reservation and those areas of the Spence and Moriarity Wildlife Management Area east of the East Fork of the Wind River.
- Area 68. Warm Springs. Beginning where U.S. Highway 287 crosses Jakey's Fork Creek; southwesterly up said creek to the Continental Divide; northwesterly along said divide to U.S. Highway 287 at Togwotee Pass; southeasterly along said highway to Jakey's Fork Creek.

- Area 69. Whiskey Mountain. Beginning where U.S. Highway 287 crosses the west boundary of the Wind River Reservation; southerly along said boundary to the Continental Divide; northwesterly along said divide to Jakey's Fork Creek; northeasterly down said creek to U.S. Highway 287; southeasterly along said highway to the Wind River Reservation boundary.
- Area 70. Buffalo Fork. Beginning where U.S. Highway 26-287 intersects the easternmost Grand Teton National Park boundary; northerly and westerly along said boundary to Pacific Creek; northeasterly up said creek to Gravel Creek; northerly up said creek to the Snake River Trail; northerly along said trail to the south boundary of Yellowstone National Park; easterly along said boundary to the Continental Divide; southerly and easterly along said divide to U.S. Highway 26-287 at Togwotee Pass; westerly along said highway to the east boundary of Grand Teton National Park.
- Area 71. Pacific Creek. Beginning where Pacific Creek crosses the Grand Teton National Park boundary; northerly along said boundary to the Targhee National Forest boundary; northerly along said boundary to the southern boundary of Yellowstone National Park; easterly along said boundary to the Snake River Trail at Fox Park; southwesterly along said trail over Big Game Ridge to Gravel Creek; southerly down said creek to Pacific Creek; southerly down said creek to the Grand Teton National Park boundary.
- Area 72. Berry Creek. All of the drainages of Berry Creek, Owl Creek and Webb Canyon Creek and that area north of Berry Creek to the Grand Teton National Park boundary.
- Area 73. Targhee-Alta. Beginning where Wyoming Highway 22 crosses the Wyoming-Idaho state line; northerly along said line to the southern boundary of Yellowstone National Park; easterly along said boundary to the Caribou-Targhee National Forest boundary; southerly along said boundary to Teton Pass and Wyoming Highway 22; westerly along said highway to the Wyoming-Idaho state line.
- Area 75. Snake River. Beginning at the southern boundary of Grand Teton National Park and the Gros Ventre River at U.S. Highway 26-89-191; northerly along said highway to Ditch Creek; westerly along said creek to the Snake River proper; northerly along the easternmost bank of the main channel of the Snake River to the northernmost channel of Spread Creek; easterly along said creek to U.S. Highway 26-89-191; southwesterly along said highway to U.S.F.S. Road 30310 at the Cunningham Cabin; southerly along said road to the Grand Teton National Park boundary; southerly along said boundary to the southernmost intersection with the Shadow Mountain-Kelly Road (U.S.F.S. Road 30340); southwesterly along said road to the junction of the Teton Science School road; northeasterly along said road one and one-quarter (1-1/4) miles to a marked boundary; easterly one (1) mile to the Grand Teton National Park boundary; southerly along the Grand Teton National Park boundary to the Gros Ventre-Kelly Road; southwesterly along said road to a posted boundary approximately one-half (1/2) mile west of the Gros Ventre Campground; southerly along said boundary to the southern boundary of Grand Teton National Park and the Gros Ventre River; westerly along said boundary to U.S. Highway 26-89-191.
- Area 77. National Elk Refuge. Beginning where U.S. Highway 26-89-191 crosses the Gros Ventre River at the northwest corner of the National Elk Refuge boundary; easterly up said boundary to the Bridger-Teton National Forest and National Elk Refuge boundary; southerly along said boundary to the town of Jackson and the National Elk Refuge boundary; westerly along said boundary to U.S. Highway 26; northerly along said highway to the Gros Ventre River at the northwest corner of the National Elk Refuge.
- Area 78. Wilson. Beginning where the Caribou-Targhee National Forest boundary crosses Wyoming Highway 22 at Teton Pass; northerly along said boundary to the Grand Teton National Park boundary; northerly and southerly along said boundary to U.S. Highway 191; southerly along said highway to its junction with Wyoming Highway 22; westerly along said highway to Teton Pass.

Area 79. Teton Park. Beginning where the U.S. Forest Service access road (U.S.F.S. Road 30310) near Cunningham Cabin intersects U.S. Highway 26-89-191; northerly along said highway to the junction of U.S. Highway 89-287 at Moran; northwesterly along said highway to the Grand Teton National Park boundary easterly and southerly along said boundary to the U.S. Forest Service access road (U.S.F.S. Road 30310) near Cunningham Cabin; westerly along said road to U.S. Highway 26-89-191.

Area 80. Sheep Creek. Beginning where the National Elk Refuge boundary crosses the divide between the Gros Ventre River and Flat Creek east of Kelly; southeasterly along said divide to the divide between Flat Creek and Granite Creek; southwesterly along said divide to the divide between Cache Creek and Flat Creek at Cache Peak; northwesterly along said divide to U.S.F.S. Trail 018; southwesterly along said trail to Cache Creek; northwesterly along said creek to the Bridger-Teton National Forest boundary; northerly along said boundary to the National Elk Refuge boundary; northeasterly along said boundary to the divide between the Gros Ventre River and Flat Creek east of Kelly.

Area 81. Spread Creek. Beginning where the Grand Teton National Park boundary crosses the Gros Ventre River east of the town of Kelly; northerly along said boundary to U.S. Highway 26-287; easterly along said highway to Togwotee Pass and the Continental Divide; southerly along said divide to the Moccasin Basin Road (U.S.F.S. Road 30750); southerly down said road to the North Fork of Fish Creek at Calf Creek; southerly down said creek to Fish Creek; southeasterly down said creek to the Gros Ventre River; westerly down said river to the Grand Teton National Park boundary.

Area 82. Crystal Peak. Beginning where the Gros Ventre River crosses the National Elk Refuge boundary near the town of Kelly; easterly up said river to Kinky Creek; easterly up said creek to the Darwin Ranch Road (U.S.F.S. Road 620); easterly along said road to the divide between the Green River and Gros Ventre River; southwesterly along said divide to the divide between the Green River and Hoback River at Hodges Peak; westerly along the divide between Flat Creek and the Gros Ventre River; northerly along said divide to the National Elk Refuge boundary; northerly along said boundary to the Gros Ventre River.

Area 83. Fish Creek. Beginning where Kinky Creek enters the Gros Ventre River; northerly down said river to Fish Creek; northeasterly up said creek to the North Fork of Fish Creek; northerly up said creek to the Moccasin Basin Road (U.S.F.S. Road 30750) at Calf Creek; northerly up said road to the Continental Divide; southerly along said divide to the Union Pass Road (U.S.F.S. Road 600); southwesterly along said road to the Darwin Ranch Road (U.S.F.S. Road 620); westerly along said road to Kinky Creek; westerly down said creek to the Gros Ventre River.

Area 84. Lower Hoback. Beginning where U.S. Highway 191 crosses Flat Creek at the north edge of the town of Jackson; due east to the National Elk Refuge boundary; easterly along said boundary to the Bridger-Teton National Forest boundary; southerly along said boundary to Cache Creek; southeasterly up said creek to U.S.F.S. Trail 018; northeasterly along said trail to the divide between Flat Creek and Cache Creek at Cache Peak; easterly along the divide between Flat Creek and Granite Creek to Pyramid Peak; southerly along the divide between the Gros Ventre River and the Hoback River to Steamboat Peak; southerly and westerly along the divide between Shoal Creek and Dell Creek to the Riling Draw Road; southerly along said road to the Dell Creek Road; westerly along said road to the Hoback River; westerly down said river to Cliff Creek; southerly up Cliff Creek to the divide between the Greys River and the Hoback River; northwesterly along said divide to the divide between the Greys River and Willow Creek; northerly along said divide to the divide between the Bailey Creek and Willow Creek (Greyback Ridge); northerly along said divide to Dry Wash Draw; westerly down said draw to Baily Creek; northwesterly down said creek to the Snake River; northerly up said river to Wyoming Highway 22; easterly along said highway to U.S. Highway 191; easterly along said highway to Flat Creek at the north edge of the town of Jackson.

Area 85. Fall Creek. Beginning where Wyoming Highway 22 crosses the Snake River; southerly and westerly down the Snake River to the Wyoming-Idaho state line; northerly along said line to Wyoming Highway 22; easterly along said highway to the Snake River.

Area 86. Monument Ridge. Beginning at the head of Cliff Creek; northerly down said creek to the Hoback River; southerly up said river to the South Fork of the Hoback River; due east to the Hoback Rim and the divide between the Hoback River and the Green River; southwesterly along said divide to the divide between the Greys River and the Hoback River; northerly along said divide to the head of Cliff Creek.

Area 87. Raspberry Ridge. Beginning where U.S. Highway 191 crosses the divide between the Green River and the Hoback River on the Hoback Rim; southwesterly along said divide to a point east of the confluence of the South Fork of the Hoback River and the Hoback River; due west to the Hoback River; northerly down said river to the Dell Creek Road; easterly along said road to the Riling Draw Road; northerly along said road to the divide between Shoal Creek and Dell Creek; northeasterly along said divide to the divide between the Gros Ventre River and the Hoback River at Steamboat Peak; southeasterly along said divide to the divide between the Green River and the Hoback River at Hodges Peak; southerly along said divide to U.S. Highway 191.

Area 88. Greys Feedground. Beginning at the Wyoming-Idaho state line on the Snake River; easterly up said river to the Greys River; easterly up said river to the confluence of the Greys River and Squaw Creek; southwesterly from said confluence to the ridge between the Squaw Creek drainage and the Greys River; southerly up said ridge to the divide between the Greys River and the Salt River; southerly along said divide to the Stewart Sheep Trail; westerly along said trail to the Stewart Creek Road; westerly and southerly along said road to U.S. Highway 89; northerly along said highway to the McCoy Creek Road; westerly and northerly along said road to the Wyoming-Idaho state line; north along said line to the Snake River.

Area 89. Lower Greys River. Beginning at the confluence of Greys River and the Snake River near Alpine; easterly up the Snake River to Bailey Creek; southeasterly up said creek to Dry Wash Draw; easterly up said draw to the divide between Bailey Creek and Willow Creek (Greyback Ridge); southerly along said divide to the divide between Willow Creek and the Greys River; southerly along said divide to the divide between the Greys River and the Hoback River; southerly and easterly along said divide between the Greys River and the Green River; southerly along said divide to the head of Blind Bull Creek; westerly down said creek to Greys River; southerly up said river to Meadow Creek; westerly up said creek to the divide between the Greys River and the Salt River; northerly along said divide to the ridge between the Squaw Creek drainage and the Greys River; northeasterly along said ridge to the confluence of Squaw Creek and the Greys River; westerly down said river to the Snake River.

Area 90. Upper Greys River. Beginning at the point where Blind Bull Creek runs into the Greys River; easterly up said creek to the divide between the Greys River and the Green River; southerly and westerly along said divide to the divide between the Greys River and the Smith Fork Creek; northerly along said divide to the divide between the Greys River and Salt River; northerly along said divide to the head of Meadow Creek; easterly down said creek to Greys River; northerly down said river to Blind Bull Creek.

Area 91. Salt River. Beginning at the point where the McCoy Creek Road crosses the Wyoming-Idaho state line; easterly and southerly along said road to U.S. Highway 89; southerly along said highway to the Stewart Creek Road; northerly and easterly along said road to the Stewart Driveway Trail; easterly along said trail to the divide between the Salt River and the Greys River; southerly along said divide to the divide between the Bear River and the Salt River; westerly along said divide to the Wyoming-Idaho state line; north along said line to the McCoy Creek Road.

- Area 92. Piney-Horse Creek. Beginning where the East Green River Road (Sublette County Road 23-110) intersects Wyoming Highway 351; westerly along said highway to the Green River; northerly up said river to Cottonwood Creek; westerly up said creek to the South Cottonwood Creek; westerly up said creek to the South Fork of the South Fork of Cottonwood Creek; westerly up said creek to the divide between the Greys River and the Green River; northerly along said divide to the divide between the Green River and the Hoback River; northwesterly along said divide (Hoback Rim) to U.S. Highway 191; southerly along said highway to the East Green River Road (Sublette County Road 23-110) at Cora Junction; southerly along said road to Wyoming Highway 351.
- Area 93. Waterdog Lakes. Beginning where U.S. Highway 191 intersects with Wyoming Highway 352; northwesterly along U.S. Highway 191 to the divide between the Hoback River and the Green River (Hoback Rim); northerly along said divide to the divide between the Green River and the Gros Ventre River at Hodges Peak; northeasterly along said divide to the Darwin Ranch Road (U.S.F.S. Road 620); easterly along said road to the Union Pass Road (U.S.F.S. Road 600); southerly and easterly along said road to Wyoming Highway 352; southerly along said highway to U.S. Highway 191.
- Area 94. South Piney. Beginning where LaBarge Creek enters the Green River; westerly up said river to the divide between the Green River and the Greys River; northerly along said divide to the head of the South Fork of South Cottonwood Creek; easterly down said creek to South Cottonwood Creek; easterly down said creek to Cottonwood Creek; easterly down said creek to the Green River; southerly down said river to LaBarge Creek.
- Area 95. Green River. Beginning where Wyoming Highway 352 meets the Union Pass Road (U.S.F.S. Road 600); northerly and easterly along said road to the Continental Divide; southerly along said divide to Mt. Helen; westerly to Summit Lake and the divide between the Green River and Pine Creek; northwesterly along said divide to the divide between the Green River and the New Fork River; northerly along said divide to the head of Jim Creek; westerly down said creek to Wyoming Highway 352; northerly up said highway to the Union Pass Road (U.S.F.S. Road 600).
- Area 96. New Fork. Beginning where U.S. Highway 191 crosses Pine Creek in the town of Pinedale; westerly along said highway to Wyoming Highway 352; northerly up said highway to Jim Creek; easterly up said creek to the divide between the New Fork River and the Green River; southerly along said divide to the divide between the Green River and Pine Creek; southeasterly along said divide to Summit Lake and Pine Creek; southerly down said creek to U.S. Highway 191.
- Area 97. Pinedale. Beginning where the East Green River Road (Sublette County Road 23-110) intersects Wyoming Highway 351; northerly along said highway to Cora Junction and U.S. Highway 191; easterly along said highway to Pine Creek; northerly up said creek to Summit Lake; easterly to Mt. Helen and the Continental Divide; southerly along said divide to the Middle Fork of Boulder Creek; westerly down said creek to Boulder Creek; westerly down said creek to the New Fork River; southerly down said river to Wyoming Highway 351; westerly along said highway to the East Green River Road (Sublette County Road 23-110).
- Area 98. Boulder. Beginning where U.S. Highway 28 crosses the Green River; northerly up said river to Wyoming Highway 351; easterly along said highway to the New Fork River; northerly up said river to Boulder Creek; easterly up said creek to the Middle Fork of Boulder Creek; easterly up said creek to the Continental Divide; southerly along said divide to the Big Sandy River; southerly down said river to the Big Sandy Reservoir Road (Sweetwater County Road 28); westerly along said road to U.S. Highway 191; southerly along said highway to U.S. Highway 28; southwesterly along said highway to the Green River.
- Area 99. Big Sandy. Beginning at the junction of Wyoming Highway 28 and U.S. Highway 191; northerly along said highway to the Big Sandy Reservoir Road (Sweetwater County Road 28); easterly along said road to the Big Sandy River at the dam; northerly up said river to the Continental Divide;

southeasterly along said divide to Mt. Nystrom; easterly from Mt. Nystrom to Sweetwater Gap and the headwaters of the Sweetwater River; southerly down said river to Wyoming Highway 28; southwesterly along said highway to U.S. Highway 191.

- Area 100. Steamboat. Beginning at the junction of Interstate Highway 80 and Wyoming Highway 372; northwesterly along Wyoming Highway 372 to U.S. Highway 28; northeasterly along said highway to the Sweetwater River; easterly down said river to the Three Forks-Atlantic City Road (B.L.M. Road 2317) at Phelps-Dodge Bridge; easterly along said road to the Wamsutter-Crooks Gap Road (Sweetwater County Road 23); southerly along said road to Interstate Highway 80; westerly along said highway to Wyoming Highway 372.
- Area 102. West Green River. Beginning at the junction of Interstate Highway 80 and Wyoming Highway 372; westerly along Interstate Highway 80 to U.S. Highway 30; northwesterly along said highway to the Ham's Fork River; northerly up said river to Commissary Ridge; northerly along said ridge to the head of LaBarge Creek; southeasterly down said creek to the Green River; southerly down said river to U.S. Highway 28; southwesterly along said highway to Wyoming Highway 372; southerly along said highway to Interstate Highway 80.
- Area 103. Raymond Mountain. Beginning where the Bear River crosses the Wyoming-Idaho state line; northerly along said line to the divide between the Salt River and Bear River; easterly along said divide to the divide between the Salt River and Smiths Fork; northeasterly along said divide to the head of Smiths Fork Creek; southerly down said creek to the Bear River at the town of Cokeville; northwesterly down said river to the Wyoming-Idaho state line.
- Area 104. Lincoln. Beginning where U.S. Highway 30 crosses the Ham's Fork River; westerly along said highway to Sage Junction and Wyoming Highway 89; southwesterly along said highway to the Wyoming-Utah state line; northerly along said line to the Wyoming-Idaho state line; northerly along said line to the Bear River; southeasterly up said river to the town of Cokeville and Smith's Fork Creek; northerly up said creek to the divide between Smith's Fork and Greys River; southeasterly along said divide to Commissary Ridge; southerly along said ridge to the head of Ham's Fork River; southerly down said river to U.S. Highway 30.
- Area 105. Carter Lease. Beginning where Interstate Highway 80 crosses the Wyoming-Utah state line; northerly along said line to Wyoming Highway 89 west of Sage Junction; easterly along said highway to U.S. Highway 30; easterly then southerly along said highway to Interstate Highway 80; westerly along said highway to the Wyoming-Utah state line.
- Area 106. Uinta. Beginning where Interstate Highway 80 crosses the Wyoming-Utah state line; easterly along said highway to Wyoming Highway 414; southerly along said highway to Wyoming Highway 410 at the town of Mountain View; southerly along said highway to the Stateline Dam Road (U.S.F.S. Road 072, Uinta County Road 283); southerly along said road to the Wyoming-Utah state line; west then north along said line to Interstate Highway 80.
- Area 107. Hickey Mountain. Beginning where the Flaming Gorge Reservoir crosses the Wyoming-Utah state line; west along said line to the Stateline Dam Road (U.S.F.S. Road 072, Uinta County Road 283); northerly along said road to Wyoming Highway 410; northerly along said highway to Interstate Highway 80; easterly along said highway to the Green River; southerly down said river to Flaming Gorge Reservoir; southerly along the east shore of said reservoir to the Wyoming-Utah state line.
- Area 108. South Rawlins. Beginning where Wyoming Highway 71 crosses Interstate Highway 80 at the city of Rawlins; southerly along said highway to the Sage Creek Road (Carbon County Road 401); southerly along said road to the McCarty Canyon Road (Carbon County Road 503); southwesterly along said road to the Miller Hill Road (B.L.M. Road 3328); northwesterly along said road to the Muddy Creek Road (B.L.M. Road 3306); westerly along said road to Muddy Creek; westerly down said creek to

Wyoming Highway 789; northerly along said highway to Interstate Highway 80; easterly along said highway to Wyoming Highway 71.

Area 110. Upper Platte River. Beginning where Wyoming Highway 130 crosses the Laramie River-North Platte River Divide; southerly along said divide to Douglas Creek; southerly down said creek to U.S.F.S. Road 543 at Keystone; southerly along said road to U.S.F.S. Road 512; southeasterly along said road to Wyoming Highway 230; southwesterly along said highway to the Wyoming-Colorado state line; westerly along said line to Wyoming Highway 230; northwesterly along said highway to Wyoming Highway 130; easterly along said highway to the divide between the Laramie River and the North Platte River.

Area 111. Seminoe. Beginning at the junction of U.S. Highway 287 and Interstate Highway 80 at the city of Rawlins; northerly along said highway to the South Ferris Road (Carbon County Road 100); easterly along said road to the Buzzard Road (Carbon County Road 497-Natrona County Road 410); northerly along said road to Wyoming Highway 220; northeasterly along said highway to the Kortes Road (Natrona County Road 407); southerly along said road to the North Platte River; southerly up said river to Interstate Highway 80; westerly along said Interstate to U.S. Highway 287.

Area 113. Rochelle Hills. Beginning at the junction of Wyoming Highway 59 and Wyoming Highway 450; easterly along Wyoming Highway 450 to the Lynch Road (Weston County Road 7A); southerly along said road to the Weston-Converse County line and the Clareton Road (Converse County Road 39); southerly along said road to the Dull Center Road (Converse County Road 38); easterly along said road to the Converse-Niobrara County line and the North Lance Creek Road (Niobrara County Road 14); easterly and southerly along said road to the Slagle Road (Niobrara County Road 4); southerly along said road to the Cow Creek Road (Niobrara County Road 3); westerly along said road to the Converse-Niobrara County line and the K-Field Road (Niobrara County Road 50); southerly along said road to the Converse-Niobrara County line and the Walker Creek Road (Converse County Road 43); westerly along said road to Dry Creek; westerly up said creek to the Iberlin Ranch Road; northerly along said road to the Thunder Basin National Grassland boundary and U.S.F.S. Road 958C; northwesterly along said road to the East Bill Road (U.S.F.S. Road 958); westerly along said road to the Dull Center Road (Converse County Road 38); westerly along said road to Wyoming Highway 59; northerly along said highway to the junction of Wyoming Highway 59 and Wyoming Highway 450.

Area 114. Kyle. Beginning in the city of Laramie at the junction of Interstate Highway 80 and U.S. Highway 30-287; westerly along Interstate Highway 80 to Wyoming Highway 72; northerly along said highway to U.S. Highway 30-287; southeasterly along said highway to Interstate Highway 80.

Area 116. North Black Hills. Beginning where the Montana-Wyoming state line crosses the Rocky Point Road (Crook County Road 145); easterly along said line to where the Montana, Wyoming, and South Dakota state lines meet; southerly along the Wyoming-South Dakota state line to Interstate Highway 90; westerly along said Interstate to Wyoming Highway 116 at the town of Sundance; southwesterly along said highway to U.S. Highway 16 at the town of Upton; northerly and westerly along said highway to Interstate Highway 90; westerly along said Interstate to the D-Road (Crook County Road 68); northerly along said road to the Rocky Point Road in Campbell County (Campbell County Road 85); northerly along said road to the Wyoming-Montana state line.

Area 117. South Black Hills. Beginning where Interstate Highway 90 crosses the Wyoming-South Dakota state line; southerly along said line to the Black Hills National Forest boundary; westerly along said boundary to the Sand Creek Road (U.S.F.S. Road 863) at the boundary marker and one-quarter (1/4) mile south of Ranch A; southerly along said road to the Moskee Road; southeasterly along said road to Moskee and the Deer Creek Road (U.S.F.S. Road 807); southeasterly along said road to the Wyoming-South Dakota state line; southerly along said line to the Dewey Road (Weston County Road 2); northwesterly along said road to U.S. Highway 85; northerly along said highway to U.S. Highway 16;

northwesterly along said highway to the town of Upton and Wyoming Highway 116; northeasterly along said highway to Interstate Highway 90; easterly along said Interstate Highway to the Wyoming-South Dakota state line.

- Area 118. Shamrock Hills. Beginning at the junction of U.S. Highway 287 and Interstate Highway 80 at the city of Rawlins; westerly along said Interstate to the Wamsutter-Crooks Gap Road (Sweetwater County Road 23); northerly along said road to the Bairoil Road (Sweetwater County Road 22); easterly along said road to Wyoming Highway 73; easterly along said highway to U.S. Highway 287; southerly along said highway to Interstate Highway 80.
- Area 120. Buffalo Creek. Beginning at the intersection of Interstate Highway 25 and U.S. Highway 20-26 in the city of Casper; westerly along U.S. Highway 20-26 to Natrona County road 104 at Waltman; northerly along said road to Natrona County Road 103; northwesterly along said road to Natrona County Road 101; northeasterly along said road to Badwater Creek; northeasterly along said creek to the divide between Badwater Creek, Deep Creek and Buffalo Creek; northeasterly along said divide to the divide between the Middle Fork and North Fork of Buffalo Creek; easterly along said divide to the North Fork of Buffalo Creek; northeasterly along said creek to Natrona County Road 109; northeasterly along said road to Washakie County road 6215; northeasterly along said road to the 33-Mile Road (Natrona County Road 110) at Kidd Flat; southeasterly along said road to Natrona County Road 113; easterly along said road to Natrona County Road 114; northeasterly along said road to Natrona County Road 115; easterly along said road to Wyoming Highway 387; easterly along said highway to Wyoming Highway 259 in the town of Midwest; southerly along said highway to Interstate 25; southerly along said highway to U.S. Highway 20-26 in the city of Casper.
- Area 122. Pine Ridge. Beginning at the intersection of Interstate Highway 25 and Wyoming Highway 259; northerly along Wyoming Highway 259 to U.S. Highway 387 at the town of Midwest; northeasterly along U.S. Highway 387 to the Ross Road (County Road 31 in Converse County); southeasterly along said road to Wyoming Highway 95; southwesterly along said highway to the North Platte River at the town of Glenrock; westerly up said river to Interstate Highway 25 in the city of Casper; northerly along said highway to Wyoming Highway 259.
- Area 123. Black Thunder. Beginning where Wyoming Highway 59 crosses the Belle Fourche River; northeasterly down said river to the mouth of Raven Creek; southeasterly up said creek to the Raven Creek Road; southerly along said road to Wyoming Highway 116; southerly along said highway to Wyoming Highway 450; westerly along said highway to Wyoming Highway 59; northerly along said highway to the Belle Fourche River.
- Area 124. Powder Rim. Beginning at the junction of Wyoming Highway 789 and the Wyoming-Colorado state line; westerly along said line to Wyoming Highway 430; northerly along said highway to Interstate Highway 80; easterly along said highway to Wyoming Highway 789; southerly along said highway to the Wyoming-Colorado state line.
- Area 125. Elk Mountain. Beginning at the junction of Interstate Highway 80 and U.S. Highway 30 at the Saratoga interchange; northeasterly along U.S. Highway 30 to Wyoming Highway 72 at the Hanna interchange; southeasterly along Wyoming Highway 72 to the Pass Creek Road (Carbon County Road 404) west of the town of Elk Mountain; southerly and westerly along said road to Wyoming Highway 130; northerly along said highway to Interstate Highway 80.
- **Area 126.** Lost Springs (non-herd unit). All of Converse, Weston and Niobrara Counties, excluding lands within other described and numbered elk hunt areas.
- Area 127. Crowheart Butte. All non-Indian owned fee title lands within the exterior boundaries of the Wind River Reservation, and all lands within the Bureau of Reclamation's Riverton and Boysen Unit boundaries, and those lands within Boysen State Park south of Cottonwood Creek, west of Boysen

Reservoir, and south of U.S. Highway 20-26; excluding those areas of the Spence and Moriarity Wildlife Management Area that lie east of the East Fork of the Wind River, and excluding those lands within Hot Springs County.

Area 128. Muskrat. Beginning where U.S. Highway 20-26 crosses the east boundary of the Wind River Reservation; easterly along said highway to the town of Waltman and the Gas Hills Road (Natrona County Road 212); southwesterly along said road to the Dry Creek Road (Natrona County Road 321); southeasterly along said road to Wyoming Highway 220; southwesterly along said highway to U.S. Highway 287; westerly along said highway to Wyoming Highway 135; northerly along said highway to the south boundary of the Wind River Reservation; easterly and northerly along said boundary to U.S. Highway 20-26.

Area 129. Non-Herd Unit. All of Campbell, Crook, Johnson, Natrona, and Sheridan Counties, excluding lands within other described and numbered elk hunt areas.

Area 130. Bolten Rim. Beginning where Wyoming Highway 71 crosses Interstate Highway 80 at the city of Rawlins; easterly along said Interstate to the North Platte River; southerly up said river to Sage Creek; southwesterly up said creek to the Sage Creek Road (Carbon County Road 401); northerly along said road to Wyoming Highway 71; northerly along said highway to Interstate Highway 80.

WYOMING GAME AND FISH COMMISSION

By: Klouda President

Dated: April 22, 2014

# **DRAFT 4-22-14.9**

## WYOMING GAME AND FISH COMMISSION

### **CHAPTER 7**

## **ELK HUNTING SEASONS**

**Section 1. Authority.** This regulation is promulgated by authority of W.S.  $\S 23-1-302$ ,  $\S 23-1-703$  and  $\S 23-2-104$ .

Section 2. Hunting Seasons Established. There shall be open seasons during 2013 and January, 2014, for the hunting of elk as set forth in this Chapter and in accordance with Chapter 2, General Hunting-Regulation.

# Section 32. Regular Hunting Seasons.

Hunt areas, season dates and limitations.

Hunt		Dates of	Seasons	Limited		
Area	Type	Opens	Closes	Quota	License	Limitations
1	1	Oct. 15	Nov. 30	100	<u>Limited</u>	Limited quota licenses; any Any elk
					<u>quota</u>	
<u>1</u>	4	Oct. 15	Nov. 30	75	<u>Limited</u>	Limited quota licenses; antlerless
					<u>quota</u>	<u>Antlerless</u> elk
2	1	Oct. 21	<del>Oct.</del>	<del>30</del> 130	<u>Limited</u>	Limited quota licenses; any Any elk
			31 <u>Nov.</u>		<u>quota</u>	
			3			
2	4	Oct. 21	Oct. 31	<del>60</del> 20	<u>Limited</u>	Limited quota licenses; antlerless
			<u>Nov. 3</u>		<u>quota</u>	Antlerless elk
3		Aug.	<del>Jan.</del>		<u>General</u>	General license; any Any elk valid
		15 <u>Sep.</u>	31 <u>Oct.</u>			south of U.S. Highway 26
_		<u>15</u>	<u>14</u>		~ -	
<u>3</u>		Oct.	<u>Jan. 31</u>		<u>General</u>	Any elk valid south of U.S.
		<u>15</u>	0 11			Highway 26
	1	<del>Sep.</del>	Oct. 14	<del>75</del>		Limited quota licenses; any elk
		<del>15</del>	0 . 11	<b>7</b> 0		
	4	<del>Sep.</del>	Oct. 14	<del>50</del>		Limited quota licenses; antlerless elk
		<del>15</del>	0.4	75200	T	Li ia la companya di Companya
<u>3</u>	6	Sep.	Oct.	<del>75</del> <u>200</u>	<u>Limited</u>	Limited quota licenses; cow Cow or
		15 <u>Aug</u>	14 <u>Jan.</u>		<u>quota</u>	calf
		.15 Nov. 1	31 Jan. 31			Haysand Area 2 Tyme 1 Tyme 4 and
		INOV. 1	<del>Jün. 31</del>			Unused Area 3 Type 1, Type 4 and Type 6 licenses valid for antlerless
						elk
5		Oct. 1	Nov. 10			General license; any elk
3		Nov.	Jan. 31			General license; antlerless elk
		11	Juli. Ji			General needse, undertess ene
	6-	Aug.	<del>Jan. 31</del>	<del>750</del>		Limited quota licenses; cow or calf-
		11ug.	Juii. J 1	750		also valid in Area 6 off national
						forest
6		Oct. 1	Oct. 31		General	General license; any Any elk valid

						off national forest
<u>6</u>		Nov. 1	Jan. 31		General	General license; antlerless Antlerless
						elk valid off national forest
<u>6</u>	1	Oct. 15	Oct. 31	<del>100</del> 75	Limited	Limited quota licenses; any Any elk
					<u>quota</u>	
<u>6</u>	<u>1</u>	Nov. 1	Jan. 31			Unused Area 6 Type 1 licenses valid
						for antlerless elk
<u>6</u>	4	Nov. 1	Jan. 31	100	Limited	Limited quota licenses; antlerless
					quota	<u>Antlerless</u> elk
<u>6</u>	6	Aug.	Jan. 31	<del>750</del> 1100	Limited	Limited quota licenses; cow Cow or
		15			quota	calf valid off national forest; also
						valid in Area 5

Hunt		Dates of	f Seasons	Limited		
Area	Type	Opens	Closes	Quota	<u>License</u>	Limitations
7	1	Oct. 15	Nov. 20	<del>1,750</del>	Limited	Limited quota licenses; any Any elk
				<u>1500</u>	<u>quota</u>	
<u>7</u>	<u>1</u>	Nov.	Dec. 31			Unused Area 7 Type 1 licenses valid
		21				for antlerless elk
<u>7</u>	4	Oct. 15	Dec. 31	1250	<u>Limited</u>	Limited quota licenses; antlerless-
					<u>quota</u>	Antlerless elk
<u>7</u>	6	Aug.	Oct. 14	1750	<u>Limited</u>	Limited quota licenses; cow Cow or
		15			<u>quota</u>	calf valid in those portions of Area 7
						in Platte County and on private land
						in Albany County and Converse
7	<i>C</i>	Oct. 15	Dec. 31			Counties  Linuard Area 7 Tyma 6 liganess yelid
7	<u>6</u>	Oct. 13	Dec. 31			Unused Area 7 Type 6 licenses valid in the entire area
7	7	Jan. 1	Jan. 31	<del>250</del> 500	Limited	Limited quota licenses; cow Cow or
<del>/</del>	,	Jan. 1	Jan. 31	230300	quota	calf
	8	Aug.	Aug. 31	<del>50</del>	quota	Limited quota licenses; cow or calf
	0	110g.	riug. 31	30		valid off national forest in that
		12				portion of Area 7 in Converse
						County
8	1	Oct. 1	Oct. 31	150	Limited	Limited quota licenses; any Any elk
					quota	
8	1	Nov. 1	Jan. 31			Unused Area 8 Type 1 licenses valid
_	_					for any elk west of Sand Creek Road
						(Albany County Road 34) and
						antlerless elk east of Sand Creek
						Road (Albany County Road 34)
<u>8</u>	6	Aug.	Jan. 31	150 <u>100</u>	<b>Limited</b>	Limited quota licenses; cow-Cow or
		15			<u>quota</u>	calf
9		Oct. 1	Oct. 14		<u>General</u>	General license; any Any elk
9		Oct. 15	Oct. 31		<u>General</u>	General license; antlerless Antlerless
			~ ~	1.50		elk
9	6	Aug.	Sep. 30	150	<u>Limited</u>	Limited quota licenses; cow Cow or
	_	15	D 21		<u>quota</u>	calf valid on private land
9	<u>6</u>	Oct. 1	Dec. 31			Unused Area 9 Type 6 licenses valid
10		0 . 1	0 + 14		G 1	in the entire area
10			Oct. 14		General	General license; any Any elk
<u>10</u>		Oct. 15	Oct. 31		<u>General</u>	General license; antlerless Antlerless elk
10	6	Aug.	Sep. 30	800400	Limited	Limited quota licenses; cow Cow or
1 2 2		15	25p. 30	333 <u>133</u>	<u>quota</u>	calf valid on private land
10	<u>6</u>	Oct. 1	Dec. 31			Unused Area 10 Type 6 licenses
	_					valid in the entire area
11	1	Oct. 1	Oct. 31	150	Limited	Limited quota licenses; any Any elk
					quota	
<u>11</u>	4	Oct. 1	Oct. 31	300	Limited	Limited quota licenses; antlerless
					quota	<u>Antlerless</u> elk
<u>11</u>	6	Aug.	Jan. 31	50	Limited	Limited quota licenses; cow Cow or
		15			quota	calf valid off national forest and off
						the Wyoming Game and Fish
						Commission's Wick Wildlife Habitat
						Management Area

12		Oct. 15	Oct. 31		General	General license; any Any elk, spikes excluded
<u>12</u>	6	Oct. 1	Nov. 14	<del>100</del> <u>150</u>	<u>Limited</u>	Limited quota licenses; cow Cow or calf
12, 13, 15, 110	7	Aug. 15	Jan. 31	75	Limited quota	Limited quota licenses; cow Cow or calf valid on private land
13		Oct. 15	Oct. 31		General	General license; any Any elk
<u>13</u>	6	Oct. 1	Nov. 14	100	Limited quota	Limited quota licenses; cow Cow or calf
15		Oct. 15	Oct. 31		General	General license; any Any elk
<u>15</u>	6	Oct. 1	Nov. 14	150 <u>100</u>	Limited quota	Limited quota licenses; cow-Cow or calf
16	1	Oct. 1	Oct. 31	150	Limited quota	Limited quota licenses; any Any elk
<u>16</u>	2	Nov. 1	Nov. 30	50	Limited quota	Limited quota licenses; any Any elk
<u>16</u>		Dec. 1	Dec. 15			Unused Area 16 Type 1 and Type 2 licenses valid on the Beer Mug Hunter Management Area (HMA permission slip required)
<u>16</u>		Jan. 15	Jan. 31			Unused Area 16 Type 1 and Type 2 licenses valid on the Beer Mug Hunter Management Area (HMA permission slip required)
<u>16</u>	4	Oct. 1	Jan. 31	300	Limited guota	Limited quota licenses; antlerless Antlerless elk
<u>16</u>	6	Aug. 15	Sep. 30	200	Limited quota	Limited quota licenses; cow-Cow or calf valid on private land
<u>16</u>	<u>6</u>	Oct. 1	Jan. 31			Unused Area 16 Type 6 licenses valid in the entire area
19	1	Oct. 1	Oct. 14	150	Limited quota	Limited quota licenses; any Any elk
<u>19</u>	2	Nov. 1	Nov. 20	150	Limited quota	Limited quota licenses; any Any elk
<u>19</u>	4	Oct. 1	Oct. 14	125	Limited quota	Limited quota licenses; antlerless Antlerless elk
<u>19</u>	5	Nov. 1	Dec. 31	125	Limited quota	Limited quota licenses; antlerless Antlerless elk
<u>19</u>	6	Oct. 1	Oct. 14	<del>200</del> 225	Limited quota	Limited quota licenses; cow Cow or calf
19	<u>6</u>	Nov. 1	Dec. 31			Unused Area 19 Type 6 licenses
<u>19</u>		Nov. 21	Dec. 31			Unused Area 19 Type 1, Type 2 and Type 4 licenses valid for antlerless elk
21		Oct. 10	Oct. 14		General youth license	General youth license; antlerless Antlerless elk
<u>21</u>		Oct. 15	Oct. 24		General	General license; any Any elk
<u>21</u>		Oct. 25	Nov. 30		General	General license; antlerless Antlerless elk
<u>21</u>	6	Oct. 15	Nov. 30	450	Limited	Limited quota licenses; cow Cow or

					quota	calf
<u>21</u>	6	Dec. 1	Jan. 31			Unused Area 21 Type 6 licenses
						valid for cow or calf <b>north of the</b>
						Cow Creek Butte Road (Carbon
						County Road 608, B.L.M. Road
						3305, and B.L.M. Road 3308)
<u>21</u>	7	Aug.	Dec. 31	125	<b>Limited</b>	Limited quota licenses; cow Cow or
		15			<u>quota</u>	calf valid on or within one-half (1/2)
						mile of private land
22	1	Oct. 8	Oct. 31	25	<b>Limited</b>	Limited quota licenses; any Any elk
					<u>quota</u>	
<u>22</u>	<u>1</u>	Nov. 1	Jan. 31			Unused Area 22 Type 1 licenses
						valid for antlerless elk
<u>22</u>	6	Oct. 8	Oct. 31	25	<b>Limited</b>	Limited quota licenses; cow Cow or
					<u>quota</u>	calf valid in the Muddy Creek
						drainage
<u>22</u>	<u>6</u>	Nov. 1	Jan. 31			Unused Area 22 Type 6 licenses <del>cow</del>
						or calf-valid in the entire area
	7	Nov. 1	<del>Jan. 31</del>	<del>25</del>		Limited quota licenses; cow or calf
23	1	Oct. 1	Oct. 31	125	<u>Limited</u>	Limited quota licenses; any Any elk
					<u>quota</u>	
<u>23</u>	1	Nov.	Dec. 15			Unused Area 23 Type 1 licenses
		15				
<u>23</u>	4	Oct. 1	Oct. 31	125	<u>Limited</u>	Limited quota licenses; antlerless
	_				<u>quota</u>	<u>Antlerless</u> elk
<u>23</u>	<u>4</u>	Nov.	Dec. 15			Unused Area 23 Type 4 licenses, also
	_	15				valid in Area 128
<u>23</u>	6	Oct. 1	Oct. 31	200	<u>Limited</u>	Limited quota licenses; cow Cow or
					<u>quota</u>	calf
<u>23</u>	<u>6</u>	Nov.	Dec. 15			Unused Area 23 Type 6 licenses, also
		15				valid in Area 128

Hunt		Dates of	f Seasons	Limited		
Area	Type	Opens	Closes	Quota	<u>License</u>	Limitations
24	1	Oct. 1	Oct. 14	<del>225</del> <u>200</u>	Limited	Limited quota licenses; any Any elk
24	1	Nov. 1	Nov. 30		<u>quota</u>	Unused Area 24 Type 1 licenses
<u> </u>	_	1107.1	1101.30			valid for antlerless elk, also valid in
						Area 128
24	4	Oct. 1	Oct. 14	50	Limited	Limited quota licenses; antlerless
	ļ '	000.1	001.11	30	quota	Antlerless elk
24	4	Nov. 1	Nov. 30		1,000	Unused Area 24 Type 4 licenses
_	_					valid for antlerless elk, also valid in
						Area 128
	6	Aug.	Aug. 31	100		Limited quota licenses; cow or calf
		<del>17</del>				
24,	5	Nov. 1	Nov. 30	<del>200</del> 100	Limited	Limited quota licenses; antlerless-
128					<u>quota</u>	<u>Antlerless</u> elk
25, 27	1	Oct. 1	Oct. 31	200	<u>Limited</u>	Limited quota licenses; any Any elk
					<u>quota</u>	
<u>25, 27</u>	1	Nov. 1	Nov. 20			Unused Area 25, 27 Type 1 licenses
		0 17				valid for antlerless elk
25	4	Oct. 15	Nov. 20	200	<u>Limited</u>	Limited quota licenses; antlerless
		37 4	NY 20	200400	quota	Antlerless elk
<u>25</u>	6	Nov. 1	Nov. 20	<del>200</del> 100	<u>Limited</u>	Limited quota licenses; cow Cow or
27	4	0.4.1	N. 20	100	quota	calf
27	4	Oct. 1	Nov. 20	100	Limited	Limited quota licenses; antlerless
28		Oct. 1	Oct. 22		<u>quota</u>	Antlerless elk  General license; antlered Antlered
20		Oct. 1	OC1. 22		<u>General</u>	elk
28	4	Nov. 1	Nov. 20	300200	Limited	Limited quota licenses; antlerless
<u>20</u>		1107.1	1101.20	300 <u>200</u>	quota	Antlerless elk
30	1	Oct. 1	Oct. 31	30	Limited	Limited quota licenses; any Any elk
					quota	
	4	Oct. 1	Oct. 31	<del>30</del>		Limited quota licenses; antlerless elk
31	1	Oct. 1	Oct. 31	75	Limited	Limited quota licenses; any Any elk
31	-	000.1	001.31	7.5	quota_	Emined quota needises, any <u>rany</u> en
31	4	Oct. 1	Oct. 31	75	Limited	Limited quota licenses; antlerless-
<u> </u>		300.1	000.01	, .	quota	Antlerless elk
32	1	Oct. 1	Oct. 31	<del>75</del> 50	Limited	Limited quota licenses; any Any elk
					quota	1 , 3
<u>32</u>	4	Oct. 1	Oct. 31	75 <u>50</u>	Limited	Limited quota licenses; antlerless
		<u> </u>	Nov. 16		quota	<u>Antlerless</u> elk
	6	Nov. 9	Nov. 30	<del>25</del>		Limited quota licenses; cow or calf
33	1	Oct. 9	Oct. 31	200	<u>Limited</u>	Limited quota licenses; any Any elk
					<u>quota</u>	
<u>33</u>	1	Nov. 1	Dec. 15			Unused Area 33 Type 1 licenses
						valid for antlerless elk
<u>33</u>	4	Aug.	Sep. 30	150	<u>Limited</u>	Limited quota licenses; antlerless
		15			<u>quota</u>	Antlerless elk valid on private land
						east of Buffalo Creek and the Bar C
22	4	0-4-0	Dan 15			Road
<u>33</u>	4	Oct. 9	Dec. 15			Unused Area 33 Type 4 licenses valid in the entire area
					<u> </u>	vanu in the entire area

22	-	0-4-0	Dec. 15	200	T !!4 . J	I imited and timeses con Com an
<u>33</u>	6	Oct. 9	Dec. 15	300	<u>Limited</u>	Limited quota licenses; cow-Cow or
					<u>quota</u>	calf
34	1	Oct. 15	Nov. 15	800	Limited	Limited quota licenses; any Any elk
					quota	-
<u>34</u>	<u>1</u>	Nov.	Dec. 15			Unused Area 34 Type 1 licenses
	-	16				valid for antlerless elk
<u>34</u>	6	Oct. 15	Dec. 15	600	Limited	Limited quota licenses; cow Cow or
					quota	calf valid off national forest
35	1	Oct. 15	Nov. 5	150	Limited	Limited quota licenses; antlered
					quota	<u>Antlered</u> elk
<u>35</u>	4	Oct. 15	Dec. 15	150	Limited	Limited quota licenses; antlerless
					<u>quota</u>	<u>Antlerless</u> elk
<u>35</u>	6	Oct. 15	Dec. 15	150	<b>Limited</b>	Limited quota licenses; cow Cow or
					<u>quota</u>	calf valid off national forest
<u>35</u>	9	Sep. 1	Sep. 30	50	Limited	Limited quota licenses; any Any elk,
					quota	archery only
36		Oct. 15	Nov. 5		General	General license; antlered Antlered
						elk
<u>36</u>	4	Oct. 15	Nov. 30	200	Limited	Limited quota licenses; antlerless
					quota	<u>Antlerless</u> elk
<u>36</u>	6	Oct. 15	Nov. 5	200	Limited	Limited quota licenses; cow Cow or
					quota	calf
<u>36</u>	9	Sep. 1	Sep. 30	50	Limited	Limited quota licenses; any Any elk,
					quota	archery only

Hunt		Dates of	f Seasons	Limited		
Area	Type	Opens	Closes	Quota	License	Limitations
37		Oct. 15	Nov. 5		General	General license; any Any elk
<u>37</u>	6	Sep. 1	Sep. 30	400	Limited quota	Limited quota licenses; cow Cow or calf valid off national forest or north of Wolf Creek Trail (U.S.F.S. Trail 001) on national forest
<u>37</u>	<u>6</u>	Oct. 1	Nov. 30Dec. 21			Unused Area 37 Type 6 licenses valid in the entire area
		<del>Dec. 1</del>	<del>Dec. 15</del>			Unused Area 37 Type 6 licenses- valid south or east of Little Goose- Creek
<u>37</u>	9	Sep. 1	Sep. 30	150	<u>Limited</u> <u>quota</u>	Limited quota licenses; any Any elk valid off national forest or south of Wolf Creek Trail (U.S.F.S. Trail 001)-or off on national forest, archery only
38	1	Oct. 15	Nov. 5	400	Limited quota	Limited quota licenses; any Any elk
<u>38</u>	1	Nov. 6	Nov. 15			Unused Area 38 Type 1 licenses valid for antlerless elk
<u>38</u>	4	Oct. 1	Oct. 14 <u>10</u>	500	<u>Limited</u> <u>quota</u>	Limited quota licenses; antlerless Antlerless elk
38	4	Oct. 15	Nov. 15			Unused Area 38 Type 4 licenses valid on private land or north of Columbus Creek, the Fools Creek Road (U.S.F.S. Road 168), the Burgess Road (U.S.F.S. Road 15) to Burgess Junction and U.S. Highway 14A
38	4	Nov. 16	Dec. 21			Unused Area 38 Type 4 licenses valid off national forest and off the Wyoming Game and Fish Commission's Kerns and Amsden Creek Wildlife Habitat Management Areas
<u>38</u>	9	Sep. 1	Sep. 30	250	Limited quota	Limited quota licenses; any Any elk, archery only
39	1	Oct. 15	Nov. 4	100	Limited quota	Limited quota licenses; any Any elk
<u>39</u>	1	Nov. 5	Nov. 15			Unused Area 39 Type 1 licenses valid for antlerless elk
<u>39</u>	2	Oct. 15	Nov. 4	75	Limited quota	Limited quota licenses; antlered Antlered elk
<u>39</u>	4	Oct. 1	Nov. 15	75	Limited quota	Limited quota licenses; antlerless Antlerless elk
<u>39</u>	9	Sep. 1	Sep. 30	70	Limited quota	Limited quota licenses; any Any elk, archery only
40	1	Oct. 15	Nov. 4	175	Limited quota	Limited quota licenses; any Any elk
<u>40</u>	4	Oct. 15	Dec. 1521	200	Limited quota	Limited quota licenses; antlerless Antlerless elk

40	T _	0-4 1	Dan	100	T !!4 . J	Timited mosts linears and adams
<u>40</u>	5	Oct. 1	Dec.	100	<u>Limited</u>	Limited quota licenses; antlerless
		~ .	15 <u>21</u>		quota	Antlerless elk
<u>40</u>	6	Sep. 1	Oct. 14	250	<u>Limited</u>	Limited quota licenses; cow Cow or
					<u>quota</u>	calf valid off national forest
<u>40</u>	<u>6</u>	Oct. 15	Dec.			Unused Area 40 Type 6 licenses
			<u>1521</u>			valid in the entire area
<u>40</u>	9	Sep. 1	Sep. 30	75	<u>Limited</u>	Limited quota licenses; any Any elk,
					quota	archery only
41	1	Oct. 15	Nov. 4	375	<b>Limited</b>	Limited quota licenses; any Any elk
					<u>quota</u>	
<u>41</u>	4	Oct. 15	Nov. 4	400	Limited	Limited quota licenses; antlerless
					quota	<u>Antlerless</u> elk
41	4	Nov.	Dec.			Unused Area 41 Type 4 licenses
	-	<del>23</del> <b>22</b>	1Nov.			
			30			
41	4	Dec.	Dec. 22			Unused Area 41 Type 4 licenses
	-	<del>14</del> 13	21			
41	6	Sep.	Oct. 14	<del>150</del> 250	Limited	Limited quota licenses; cow Cow or
<del>11</del>		1Aug.	000.17	15025	quota	calf valid off national foreston or
		1 <u>744g.</u> 15			quota	within one (1) mile of irrigated
		15				land
41	6	Oct. 15	Nov. 4			Unused Area 41 Type 6 licenses
<u>41</u>	<u>6</u>	Oct. 13	1NOV. 4			
41		NT.	D			valid in the entire area
<u>41</u>	<u>6</u>	Nov.	Dec.			Unused Area 41 Type 6 licenses
		<del>23</del> <u>22</u>	1 <u>Nov.</u>			valid in the entire area
			<u>30</u>			XX 1.1 (4.77) (11)
<u>41</u>	<u>6</u>	Dec.	Dec.			Unused Area 41 Type 6 licenses_
		14 <u>13</u>	<del>22</del> 21			valid in the entire area
<u>41</u>	9	Sep. 1	Sep. 30	125	<u>Limited</u>	Limited quota licenses; any Any elk,
					<u>quota</u>	archery only
45	1	Oct. 15	Nov. 4	350	<u>Limited</u>	Limited quota licenses; any Any elk
					<u>quota</u>	
<u>45</u>	4	Oct. 15	Nov. 15	200	<u>Limited</u>	Limited quota licenses; antlerless
					<u>quota</u>	<u>Antlerless</u> elk
<u>45</u>	<u>4</u>	Nov.	Nov. 30			Unused Area 45 Type 4 licenses
		16				valid off national forest
<u>45</u>	5	Sep. 1	Oct. 9	200	Limited	Limited quota licenses; antlerless
		1			quota	Antlerless elk valid off national
						forest
<u>45</u>	<u>5</u>	Oct. 10	Nov. 4			Unused Area 45 Type 5 licenses
	1-					valid in the entire area
<u>45</u>	<u>6</u>	Aug.	Nov. 30	100	Limited	Cow or calf valid on or within one
<del></del>	-	15	1107.00	100	quota	(1) mile of irrigated land
<u>45</u>	9	Sep. 1	Sep. 30	150	Limited	Limited quota licenses; any Any elk,
<del>13</del>	_	Бер. 1	БСР. 50	150	quota	archery only
47	1	Oct. 9	Oct. 31	250	Limited	Limited quota licenses; any Any elk
4/	1	Oct. 9	Oct. 31	230		Emmed quota neenses; any Any elk
47	12	0-4-0	0-4-21	25	quota	Timited and the second of the
<u>47</u>	2	Oct. 9	Oct. 31	25	<u>Limited</u>	Limited quota licenses; any Any elk
<u></u>					<u>quota</u>	valid in Fremont County
<u>47</u>		Nov. 1	Dec.			Unused Area 47 Type 1 and Type 2
			<del>22</del> 21			licenses valid for antlerless elk
<u>47</u>	6	Oct. 9	Dec.	300	<u>Limited</u>	Limited quota licenses; cow Cow or
			<del>22</del> 21		<u>quota</u>	calf

48	1	Oct. 9	Oct. 31	300	Limited	Limited quota licenses; any Any elk
70	1	Oct. 7	Oct. 31	300	quota	Eminted quota neerises, any Any Cik
48	4	Oct. 9	Oct. 31	50	Limited	Limited quota licenses; antlerless-
					quota	Antlerless elk
<u>48</u>	6	Oct. 9	Oct. 31	500	Limited	Limited quota licenses; cow Cow or
					<u>quota</u>	calf
<u>48</u>		Nov.	Dec.			Unused Area 48 Type 1, Type 4 and
		<u>98</u>	<del>15</del> 14			Type 6 licenses valid for antlerless
						elk
49	1	Oct. 9	Oct. 31	<del>300</del> <u>325</u>	Limited	Limited quota licenses; any Any elk
					<u>quota</u>	
<u>49</u>	1	Nov. 1	Dec.			Unused Area 49 Type 1 licenses
			<del>22</del> 21			valid for antlerless elk
<u>49</u>	4	Oct. 9	Dec.	50	Limited	Limited quota licenses; antlerless
			<del>22</del> 21		<u>quota</u>	<u>Antlerless</u> elk
<u>49</u>	6	<del>Sep.</del>	<del>Dec.</del>	150 <u>100</u>	<b>Limited</b>	Limited quota licenses; cow Cow or
		1Aug.	22 <u>Oct.</u>		<u>quota</u>	calf valid on private land
		<u>15</u>	8			
<u>49</u>	7	Oct. 9	Dec.	<del>500</del> <u>550</u>	<u>Limited</u>	Limited quota licenses; cow Cow or
			<del>22</del> 21		<u>quota</u>	calf
<del>50</del>	1	Oct. 1	Oct. 31	<del>20-</del>		Limited quota licenses; any elk
	4	Nov.	Dec. 15	<del>75</del>		Limited quota licenses; antlerless elk
		<del>16</del>				
	9	Sep. 1	<del>Sep. 30</del>	<del>20</del>		Limited quota licenses; any elk,
						archery only
<del>51</del>	1	Oct. 1	Oct. 31	100		Limited quota licenses; any elk
	9	Sep. 1	<del>Sep. 30</del>	<del>50</del>		Limited quota licenses; any elk,
						archery only
<del>51,</del>	4	Nov.	Nov. 21	<del>100</del>		Limited quota licenses; antlerless elk-
<del>52, 53</del>		<del>16</del>				
		Nov.	Dec. 15			Unused Area 51, 52, 53 Type 4-
		22				licenses valid in Area 52 and Area 53

Hunt		Dates of	f Seasons	Limited		
Area	Type	Opens	Closes	Quota	License	Limitations
52, 53	1	Oct. 1	Oct. 31	40		Limited quota licenses; any elk
	9	Sep. 1	Sep. 30	<del>30</del>		Limited quota licenses; any elk,
			-			archery only
54, 65	1	Oct. 1	Nov. 30	<del>50</del>		Limited quota licenses; any elk
	4	Sep. 1	Sep. 30	<del>50</del>		Limited quota licenses; antlerless elk
	5	Oct. 1	Oct. 31	<del>50</del>		Limited quota licenses; antlerless elk
	6	Nov. 1	Nov. 30	200		Limited quota licenses; cow or calf
	7	Dec. 1	Dec. 31	200		Limited quota licenses; cow or calf
	9	Aug.	Sep. 30	<del>25</del>		Limited quota licenses; any elk,
		<del>15</del>	_			archery only
<u>51</u>	<u>1</u>	Oct. 1	Oct. 31	<u>140</u>	Limited	Any elk
					<u>quota</u>	
<u>51</u>	<u>4</u>	Nov.	Dec. 15	<u>125</u>	<b>Limited</b>	Antlerless elk
		<u>16</u>			<u>quota</u>	
<u>51</u>	9	<u>Sep. 1</u>	<u>Sep. 30</u>	<u>70</u>	<u>Limited</u>	Any elk, archery only
					<u>quota</u>	
<u>53</u>	1	Oct. 1	Oct. 31	<u>25</u>	<u>Limited</u>	Any elk
					<u>quota</u>	
<u>53</u>	1	<u>Nov. 1</u>	Nov. 30			Unused Area 53 Type 1 licenses
						valid in the Shoshone River
						drainage
<u>53</u>	2	<u>Nov. 1</u>	<u>Nov. 30</u>	<u>75</u>	<u>Limited</u>	Any elk valid in the Shoshone
		0 . 1	D 4.	<b>=</b> 0	quota	River drainage
<u>53</u>	4	Oct. 1	<u>Dec. 15</u>	<u>50</u>	Limited	Antlerless elk
<b>5</b> 2		N7 4	D 21	200	quota_	
<u>53</u>	<u>6</u>	<u>Nov. 1</u>	<u>Dec. 21</u>	<u>200</u>	Limited	Cow or calf valid in the North
<i>52</i>	0	Com 1	Com 20	25	quota_	Fork Shoshone River drainage
<u>53</u>	9	<u>Sep. 1</u>	Sep. 30	<u>25</u>	<u>Limited</u>	Any elk, archery only
54	1	Oct. 1	Nov. 20	50	<u>quota</u> Limited	Any elk south of the Clarks Fork
34	1	<u>Ott. 1</u>	Nov. 30	30	quota	River
54	2	Oct. 1	Oct. 31	25	Limited	Any elk north of the Clarks Fork
<u> </u>	<u> </u>	<u>Oct. 1</u>	<u>Oct. 31</u>	<u>23</u>	quota	River
54	4	Sep. 1	Oct. 31	50	Limited	Antlerless elk
<u> </u>	-	<u>500.1</u>	000.01	<u> </u>	quota	THE ICSS CIN
<u>54</u>	<u>6</u>	<u>Nov. 1</u>	Nov. 30	200	Limited	Cow or calf
	-				quota	
<u>54</u>	<u>7</u>	Dec. 1	Dec. 21	200	Limited	Cow or calf
	-				quota	
<u>54</u>	9	Aug.	Sep. 30	<u>35</u>	Limited	Any elk, archery only
	] _	<u>15</u>		_	quota	
55	1	Oct. 1	Oct. 21	50	Limited	Limited quota licenses; any Any elk,
					<u>quota</u>	spikes excluded
<u>55</u>	9	Sep. 1	Sep. 30	25	Limited	Limited quota licenses; any Any elk,
					<u>quota</u>	archery only, spikes excluded
56		Oct. 1	Oct. 14		<u>General</u>	General license; antlered
						Antlered elk, spikes excluded
<u>56</u>		Oct. 15	Oct. 21		<u>General</u>	General license; antlered Antlered
						elk valid within the Washakie
	]					Wilderness and North Absaroka

						Wildomass anilras avaludad
						Wilderness, spikes excluded
<u>56</u>	1	Dec. 1	Dec. 20	10	<u>Limited</u>	Limited quota licenses; any Any elk
					<u>quota</u>	
<u>56</u>	4	Nov. 1	Nov. 15	<del>50</del> 100	<b>Limited</b>	Limited quota licenses; antlerless-
					quota	Antlerless elk valid in the South
						Fork of the Shoshone River drainage
<u>56</u>	<u>4</u>	Nov.	Dec.			Unused Area 56 Type 4 licenses
		16	<del>22</del> 21			valid in the entire area
<u>56</u>	5	Nov. 1	Dec.	<del>100</del> 50	Limited	Limited quota licenses; antlerless
			<del>22</del> 21		quota	Antlerless elk valid off national
						forest
<u>56</u>	6	Nov.	Dec.	100	Limited	Limited quota licenses; cow Cow or
		16	<del>22</del> 21		quota	calf valid in the South Fork of the
						Shoshone River drainage
<u>56</u>	9	Sep. 1	Sep. 30	30	Limited	Limited quota licenses; any Any elk,
					quota	archery only, spikes excluded
58	1	Oct. 1	Nov. 30	35	Limited	Limited quota licenses; any Any elk
					quota	
<u>58</u>	4	Oct. 1	Dec.	<del>150</del> 100	Limited	Limited quota licenses; antlerless
			<del>22</del> 21		quota	<u>Antlerless</u> elk
<u>58</u>	6	Oct. 1	Dec.	<del>250</del> 300	Limited	Limited quota licenses; cow Cow or
	<u> </u>		<del>22</del> 21		quota	calf
		Jan. 4	<del>Jan. 12</del>			Unused Area 58 Type 4 and Type 6
						licenses

Hunt		Dates of	f Seasons	Limited		
Area	Type	Opens	Closes	Quota	License	Limitations
59		Oct. 1	Oct. 14		General	General license; any Any elk, spikes excluded
<u>59</u>		Oct. 15	Oct. 21		General	General license; any Any elk valid within the Washakie Wilderness, spikes excluded
<u>59</u>	1	Nov. 1	Nov. 15	10	Limited quota	Limited quota licenses; any Any elk
<u>59</u>	6	Nov. 1	Dec. 2221	375	<u>Limited</u> quota	Limited quota licenses; cow Cow or calf
<u>59</u>	7	Oct. 1	Oct. 31	25	Limited quota	Limited quota licenses; cow Cow or calf valid in the Boulder Creek drainage upstream from and including the Castle Creek drainage
<u>59</u>	9	Sep. 1	Sep. 30	25	Limited quota	Limited quota licenses; any Any elk, archery only, spikes excluded
60		Sep. 20	Oct. 22		General	General license; any Any elk, spikes excluded
<u>60</u>	9	Sep. 1	Sep. 30	20	<u>Limited</u> quota	Limited quota licenses; any Any elk, archery only, spikes excluded
61	1	Oct. 1	Oct. 31	150	Limited quota	Limited quota licenses; any Any elk valid in that portion of Area 61 within the Washakie Wilderness, also valid in that portion of Area 62 within the Washakie Wilderness south of Avalanche Creek
		Nov. 1	Dec. 22			Unused Area 61 Type 1 licenses- valid for antlerless elk in the entire- area
<u>61</u>	2	Oct. 15	Nov. 15	50	Limited quota	Limited quota licenses; any Any elk
<u>61</u>	4	Oct. 15	Dec. 2221	100	Limited quota	Limited quota licenses; antlerless Antlerless elk
<u>61</u>	6	Sep. 1	Nov. 14	1,000	Limited quota	Limited quota licenses; cow Cow or calf valid north of and including the Rawhide Creek drainage
<u>61</u>	<u>6</u>	Nov. 1	Nov. 14			Unused Area 61 Type 6 licenses also valid within the Washakie Wilderness
<u>61</u>	<u>6</u>	Nov. 15	Dec. 2221			Unused Area 61 Type 6 licenses valid in the entire area, also valid in Area 66 and that portion of Area 58 within the Dry Creek Drainage
		<del>Jan. 4</del>	<del>Jan. 12</del>			Unused Area 61 Type 6 licenses
62	1	Oct. 1	Oct. 21	125	<u>Limited</u> <u>quota</u>	Limited quota licenses; any Any elk
<u>62</u>	4	Oct. 1	Oct. 21	75	<u>Limited</u> <u>quota</u>	Limited quota licenses; antlerless Antlerless elk
<u>62</u>	5	Oct. 22	Dec. 2221	200	Limited quota	Limited quota licenses; antlerless Antlerless elk, also valid in Area 63
<u>62</u>		Dec. 1	Dec. 2221			Unused Area 62 Type 1 and Type 4 licenses valid for antlerless elk, also

						valid in Area 63
63, 64	1	Oct. 1	Oct. 21	200	<u>Limited</u> <u>quota</u>	Limited quota licenses; any Any elk
63, 64	1	Nov. 1	Dec. 2221			Unused Area 63, 64 Type 1 licenses valid for antlerless elk
63	4	Oct. 1	Dec. 2221	200	<u>Limited</u> quota	Limited quota licenses; antlerless Antlerless elk
<u>63</u>	6	Aug. 15	Oct. 31	350 <u>400</u>	Limited quota	Limited quota licenses; cow-Cow or calf valid off national forest in that portion of Area 63-north of Gooseberry Creek
<u>63</u>	<u>6</u>	Nov. 1	Dec. 2221			Unused Area 63 Type 6 licenses valid off national forest, also valid in Area 62
64	2	Nov. 1	Nov. 15	100	Limited quota	Limited quota licenses; any Any elk
<u>64</u>	2	Nov. 16	Dec. 2221			Unused Area 64 Type 2 licenses valid for antlerless elk
<u>64</u>	6	Nov. 1	Dec. 2221	200	<u>Limited</u> <u>quota</u>	Limited quota licenses; cow Cow or calf valid south of and including the Cottonwood Creek drainage
64	7	Aug. 15Sep. 1	Nov. 15	400	Limited quota	Limited quota licenses; cow Cow or calf valid within the Prospect Creek drainage; also valid within the Grass Creek drainage downstream of the Grass Creek/Little Grass Creek confluence
<u>64</u>	<u>7</u>	Nov. 16	Dec. 2221			Unused Area 64 Type 7 licenses valid in the entire area
66		Sep. 1	Dec. 22Sep. 30		General	General license; any Any elk
66		Oct. 1	Dec. 21		General	Antlerless elk
<u>66</u>	6	Sep. 1	Dec. 2221	<u>150250</u>	Limited quota	Limited quota licenses; cow Cow or calf
		<del>Jan. 4</del>	<del>Jan. 12</del>		,	Unused Area 66 Type 6 licenses
67		Oct. 1	Oct. 31		<u>General</u>	General license; antlered Antlered elk, spikes excluded
<u>67</u>	4	Nov. 1	Nov. 30Dec. 15	300	Limited quota	Limited quota licenses; antlerless Antlerless elk
<u>67</u>	6	Nov. 15	Dec. 15	400 <u>500</u>	<u>Limited</u> quota	Limited quota licenses; cowCow or calf valid west of the Wiggins Fork and west of the East Fork downstream from the confluence with the Wiggins Fork
67, 68, 69	9	Sep. 1	Sep. 30	125	<u>Limited</u> quota	Limited quota licenses; any Any elk, archery only
68		Oct. 1	Oct. 31		General	General license; antlered Antlered elk, spikes excluded
	4	Nov. 1	Nov. 30	<del>50</del>		Limited quota licenses; antlerless elk
<u>68</u>	6	Nov. 1	Nov. 30	150 <u>200</u>	Limited quota	Limited quota licenses; cow Cow or calf

69		Oct. 1	Oct. 31		General	General license; any Any elk
<u>69</u>		Nov. 1	Nov.		General	General license; antlerless Antlerless
			<del>30</del> 15			elk
<u>69</u>	6	Oct. 1	Nov. 30	75	Limited	Limited quota licenses; cow Cow or
					<u>quota</u>	calf
70		Sep.	Oct. 31		General	General license; antlered Antlered
		20				elk, spikes excluded - SEE
						SECTION 7 <u>6</u>
<u>70</u>		Nov. 1	Nov. <u>32</u>		General	General license; antlered Antlered
						elk, spikes excluded; valid north and
						west of Pacific Creek and Mink
						Creek - SEE SECTION 7 <u>6</u>
71		Sep.	Nov. 32		General	General license; antlered Antlered
		20				elk, spikes excluded - SEE
						SECTION 76
72						CLOSED
73		Sep.	Oct. 25		General	General license; antlered Antlered
		20				elk, spikes excluded

Hunt		Dates of	f Seasons	Limited		
Area	Type	Opens	Closes	Quota	License	Limitations
75	4	Oct.	Nov.	<del>250</del> 200	Limited	Limited quota licenses; antlerless
		<del>19</del> 18	<del>17</del> 30		quota	Antlerless elk; the Snake River
						Bottom portion of Area 75 shall be
						closed, also valid in that portion of
						Area 81 west of the Shadow
						Mountain Loop Road (U.S.F.S. Road
						30340) - SEE SECTIONS <del>7 and 8</del> 6
						and 7
<u>75</u>	4	Nov.	Dec. <u>87</u>			Unused Area 75 Type 4 licenses; the
	-	<del>18</del> <b>Dec.</b>	_			Snake River Bottom and Antelope
		1				Flats portion of Area 75 shall be
						closed - SEE SECTIONS <del>7 and 8</del> 6
						and 7
<u>75</u>	<u>4</u>	Oct.	Nov. 32			Unused Area 75 Type 4 licenses also
		<del>19</del> 18				valid in Area 79 – SEE SECTIONS 7
						and 86 and 7
<u>75</u>	6	Oct.	Nov.	400 <u>450</u>	Limited	Limited quota licenses; cow Cow or
		<del>19</del> 18	<del>17</del> 30		<u>quota</u>	calf; the Snake River Bottom portion
						of Area 75 shall be closed - SEE
						SECTIONS 7 and 86 and 7
<u>75</u>	<u>6</u>	Nov.	Dec. <u>87</u>			Unused Area 75 Type 6 licenses; the
		18 <b>Dec.</b>				Snake River Bottom and Antelope
		1				Flats portion of Area 75 shall be
						closed - SEE SECTIONS <del>7 and 8</del> 6
						<u>and 7</u>
77		Oct.	Oct.			General license and unused limited
		<del>12</del> 11	13 <u>12</u>			quota licenses; excluding limited
						quota cow or calf licenses and
						limited quota archery only licenses,
						valid for any elk; 70 National Elk
						Refuge permits may be issued only
						for youths 12 through 17 years of age
77		Oct	Oct			- SEE SECTIONS 7 and 86 and 7 General license and unused limited
<u>77</u>		Oct.	Oct.			
		<del>14</del> 13	<del>20</del> 19			quota licenses; excluding limited
						quota cow or calf licenses and limited quota archery only licenses,
						any elk - SEE SECTIONS <del>7 and 86</del>
						and 7
<u>77</u>		Oct.	Dec.			General license and unused limited
<del>' '  </del>		21 <u>20</u>	1514			quota licenses; excluding limited
		21 <u>20</u>	1517			quota archery only licenses,
						antlerless elk only - SEE SECTIONS
						7 and 8-6 and 7
78	1	Sep.	Jan. 31	50	Limited	Limited quota licenses; any Any elk -
'	*	26	3411. 31		quota	SEE SECTION 76
<u>78</u>	6	Aug.	Sep. 9	<del>175</del> 125	Limited	Limited quota licenses; cow Cow or
		<del>17</del> 15	- · r · ·	<u> </u>	quota	calf, valid on private land, access to
						private land is limited – SEE
						SECTION 76
78	6	Sep.	Jan. 31			Unused Area 78 Type 6 licenses
<u>, , , , , , , , , , , , , , , , , , , </u>	<u> </u>	Dep.	Juli. 31	l	I	onasca i nea 70 i pe o necisco

		10				valid in the entire area - SEE SECTION 76
<u>78</u>	7	Aug. 17 <u>15</u>	Jan. 31	<del>50</del> 100	Limited quota	Limited quota licenses; cow Cow or calf valid on private land, archery or muzzle-loading firearm only, access to private land is limited – SEE SECTION 76
79		Oct. 19 <u>18</u>	Nov. <u>32</u>			Unused Area 75 Type 4 licenses valid in Area 79 – SEE SECTIONS 6 AND 7

Hunt		Dates of	f Seasons	Limited		
Area	Type	Opens	Closes	Quota	License	Limitations
80		Sep. 26	Oct. 31		General	General license; any Any elk - SEE SECTION 76
<u>80</u>		Nov. 1	Nov. <del>17</del> 16		General	General license; antlerless Antlerless elk - SEE SECTION 746
80	6	Oct. 1918	Nov. 1716	<del>50</del> 100	Limited quota	Limited quota licenses; cow-Cow or calf – SEE SECTION 76
80		Nov. 48 <u>17</u>	Nov. 30			General license and unused Area 80 Type 6 licenses valid for antlerless elk-south of the Curtis Canyon Road (U.S.F.S. Road 30440) and the Goodwin Lake Trail (U.S.F.S. Trail 016) south of the Sheep Creek Road (U.S.F.S. Road 30445) – SEE SECTION 76
81		Sep. 26	Oct. 25		<u>General</u>	General license; antlered Antlered elk, spikes excluded - SEE SECTION 76
82		Sep. 26	Oct. 25		General	General license; antlered Antlered elk, spikes excluded - SEE SECTION 76
<u>82</u>	4	Sep. 10	Oct. 25	25	<u>Limited</u> quota	<u>Limited quota licenses; antlerless</u> <u>Antlerless</u> elk - SEE SECTION 7 <u>6</u>
83		Oct. 1	Oct. 25		General	General license; antlered Antlered elk, spikes excluded - SEE SECTION 76
84		Sep. 26	Oct. 31		General	General license; any Any elk, spikes excluded - SEE SECTION 76
		Nov. 1	Nov. 30			General license; antlerless elk validin the Cache Creek Drainage—SEE-SECTION 7
84	1	Nov. 1	Jan. 31	20	<u>Limited</u> <u>quota</u>	Limited quota licenses; any Any elk valid on private land west of U.S. Highway 191 and north and east of the Snake River starting at the South Park Bridge; access to private land is limited - SEE SECTION 76
84	6	Sep. 26	Nov. 20	400 <u>100</u>	<u>Limited</u> quota	Limited quota licenses; cow Cow or calf; that portion of Area 84 east and south of Granite Creek to the Hoback River shall be closed after October 31 – SEE SECTION 76
84		Nov. 21	Jan. 31			Unused Area 84 Type 6 and Area 85 Type 6 licenses valid in that portion of Area 84 on private land west of U.S. Highway 191 and north and east of the Snake River starting at the South Park Bridge; access to private land is limited - SEE SECTION 76
<u>84</u>	7	Sep. 1Aug. 15	Jan. 31	<del>50</del> <u>75</u>	Limited quota	Limited quota licenses; cow Cow or calf valid on private land west of U.S. Highway 191 and north and east

			of the Snake River starting at the
			South Park Bridge; access to private
			land is limited – SEE SECTION 76

Hunt		Dates of	f Seasons	Limited			
Area	Type	Opens	Closes	Quota	License	Limitations	
85		Sep. 26	Oct. 31		General	General license; any Any elk, spikes excluded - SEE SECTION 76	
<u>85</u>	6	Sep. 26	Oct. 31	<del>50</del> 25	<u>Limited</u> quota	Limited quota licenses; cow Cow or calf – SEE SECTION 76	
<u>85</u>		Nov. 1	Jan. 31		Unused Area 84 Type 6 and Area 85 Type 6 licenses valid on private land in that portion of Area 85 north of Butler Creek; access to private land is limited - SEE SECTION 76		
86		Sep. 26	Oct. 31		General	General license; any Any elk – SEE SECTION 76	
87		Oct. 15	Oct. 31		General	General license; any Any elk – valid south of U.S. Highway 191 - SEE SECTION 76	
<u>87</u>		Oct. 15	Oct. 31		<u>General</u>	General license; antlered Antlered elk valid north of U.S. Highway 191 - SEE SECTION 76	
<u>87</u>	6	Nov. 19 Dec. 1	Jan. 31	25	Limited quota	Limited quota licenses; cow Cow or calf valid south and east of Dell Creek, north and east of U.S. Highway 191, and west of the North Fork of Fisherman Creek - SEE SECTION 76	
88	1	Oct. 1	Oct. 31	40	<u>Limited</u> quota	Limited quota licenses; any Any elk - SEE SECTION 76	
89		Oct. 15	Oct. 17		General	General license; any Any elk - SEE SECTION 76	
<u>89</u>		Oct. 18	Oct. 24		General	General license; antlered Antlered elk - SEE SECTION 76	
90		Oct. 15	Oct. 31		General	General license; any Any elk - SEE SECTION 76	
<u>90</u>		Nov. 1	Nov. 15		<u>General</u>	General license; antlerless Antlerless elk - SEE SECTION 76	
<u>90</u>	6	Oct. 15	Nov. 15	<del>200</del> 250	Limited quota	Limited quota licenses; cow Cow or calf - SEE SECTION 76	
91		Oct. 15	Oct. 31		General	General license; any Any elk - SEE SECTION 76	
<u>91</u>	1	Oct. 1	Oct. 31	100	<u>Limited</u> quota	Limited quota licenses; any Any elk - SEE SECTION 76	
<u>91</u>	1	Nov. 1	Dec. 31			Unused Area 91 Type 1 licenses valid for antlerless elk - SEE SECTION <b>76</b>	
<u>91</u>	6	Oct. 1	Dec. 31	<del>175</del> <u>150</u>	<u>Limited</u> quota	Limited quota licenses; cow Cow or calf - SEE SECTION 76	
91	<u>6</u>	Jan. 1	Jan. 31			Unused Area 91 Type 6 licenses  valid in the entire area. Archery only in that portion of Area 91 south of Cedar Creek and east of Muddy String Road (Lincoln County Road 117), north of Lost Creek Road (Lincoln County Road 120), and	

			north of Lost Creek, off national forest <del>, archery only</del> - SEE SECTION
			7 <u>6</u>

Hunt	Type	Dates of	f Seasons	Limited			
Area		Opens	Closes	Quota	<u>License</u>	Limitations	
92		Oct. 1	Oct. 14			General license; antlerless elk SEE SECTION 7	
92		Oct. 15	Oct. 31		General	General license; any Any elk - SEE SECTION 76	
<u>92</u>		Nov. 1	Nov. <del>24</del> <b>23</b>		<u>General</u>	General license; antlerless Antlerless elk - SEE SECTION 76	
92	6	Oct. 1	Nov. 24 23	500	Limited quota	Limited quota licenses; cow Cow or calf - SEE SECTION 76	
92	<u>6</u>	Nov. 2524	Jan. 31			Unused Area 92 Type 6 licenses valid off national forest in that portion of Area 92-east of Sublette County Roads 115, 116 and 117 and south of the North Beaver Road - SEE SECTION 76	
93	1	Oct. 1	Oct. 31	175	<u>Limited</u> quota	Limited quota licenses; any Any elk - SEE SECTION 76	
93	1	Nov. 1	Nov. 20			Unused Area 93 Type 1 licenses valid for antlerless elk - SEE SECTION 76	
<u>93</u>	4	Oct. 1	Nov. 20	50	<u>Limited</u> quota	Limited quota licenses; antlerless Antlerless elk - SEE SECTION 76	
<u>93</u>	6	Oct. 1	Nov. 20	250	Limited quota	Limited quota licenses; cow-Cow or calf - SEE SECTION 76	
94		Oct. 1	Oct. 14			General license; antlerless elk SEE SECTION 7	
<u>94</u>		Oct. 15	Oct. 31		General	General license; any Any elk - SEE SECTION 76	
94		Nov. 1	Nov. 24 <u>23</u>		<u>General</u>	General license; antlerless Antlerless elk valid north of Middle Piney Creek - SEE SECTION 76	
94	6	Oct. 1	Oct. 31 Nov. 23	<del>550</del> 450	<u>Limited</u> <u>quota</u>	Limited quota licenses; cow Cow or calf - SEE SECTION 76	
		Nov. 1	Nov. 24			Unused Area 94 Type 6 licenses valid north of Middle Piney Creek	
94		Nov. 25 Dec. 1	Jan. 31			Unused Area 94 Type 6 and Type 7 licenses valid on the Big Piney Hunter Management Area (HMA permission slip required) - SEE SECTION 76	
<u>94</u>	7	<u>Nov. 1</u>	Nov. 30	<u>100</u>	<u>Limited</u> quota	Cow or calf valid north of Middle Piney Creek – SEE SECTION 6	

Hunt		Dates of	f Seasons	Limited		
Area	Type	Opens	Closes	Quota	<u>License</u>	Limitations
95	1	Oct. 15	Nov. 5	200	Limited	Limited quota licenses; any Any elk -
					<u>quota</u>	SEE SECTION <u>76</u>
<u>95</u>	2	Oct. 1	Nov. 5	30	<b>Limited</b>	Limited quota licenses; any Any elk
					<u>quota</u>	valid within the Green River
						Drainage upstream from the outlet of
						Lower Green River Lake, including
						that portion east and south of Mill
		0 17	) v ~	200	7	Creek - SEE SECTION <u>76</u>
<u>95</u>	4	Oct. 15	Nov. 5	200	Limited	Limited quota licenses; antlerless
0.5	~	0 . 1	0 + 14	25	quota_	Antlerless elk - SEE SECTION <u>76</u>
<u>95</u>	5	Oct. 1	Oct. 14	25	Limited	Limited quota licenses; antlerless
					<u>quota</u>	Antlerless elk valid within the Green
						River Drainage upstream from the outlet of Lower Green River Lake,
						including that portion east and south
						of Mill Creek - SEE SECTION <u>76</u>
<u>95</u>	<u>5</u>	Oct. 15	Nov. 5			Unused Area 95 Type 5 licenses
						valid in the entire area – SEE
						SECTION <u>76</u>
<u>95</u>	6	Oct. 15	Nov. 5	75	<b>Limited</b>	Limited quota licenses; cow Cow or
					<u>quota</u>	calf - SEE SECTION <u>76</u>
96		Oct. 15	Oct. 31		<u>General</u>	General license; any Any elk - SEE
						SECTION <u>76</u>
<u>96</u>	1	Oct. 1	Oct. 31	200	<u>Limited</u>	Limited quota licenses; any Any elk -
0.6	4	NT 1	N. 20		<u>quota</u>	SEE SECTION <u>76</u>
<u>96</u>	1	Nov. 1	Nov. 20			Unused Area 96 Type 1 licenses valid for antlerless elk - SEE
						SECTION 76
96	4	Oct. 1	Nov. 20	<del>50</del> 30	Limited	Limited quota licenses; antlerless-
<u> 20</u>	-	Oct. 1	1101.20	<u>5050</u>	quota	Antlerless elk - SEE SECTION 76
96	4	Nov.	Dec. 31		quota	Unused Area 96 Type 4 licenses;
20	-	$\frac{21}{21}$	<u> </u>			valid west of the elk fence and
						south of the New Fork Lake Road
96	6	Oct. 1	Nov. 20	200	Limited	Limited quota licenses; cow Cow or
					quota	calf - SEE SECTION 76
97		Oct. 1	Oct. 15		General	General license; any Any elk - SEE
						SECTION <u>76</u>
<u>97</u>	1	Oct. 16	Nov.		<u>General</u>	General license; antlerless Antlerless
			<u>1520</u>			elk – SEE SECTION <u>76</u>
<u>97</u>	1	Sep.	Oct. 31	300	<u>Limited</u>	Limited quota licenses; any Any elk -
0=		20			<u>quota</u>	SEE SECTION <u>76</u>
<u>97</u>	1	Nov. 1	Nov.			Unused Area 97 Type 1 licenses
	1		<u>1520</u>			valid for antlerless elk - SEE
07	(	Carr	Man	125	Timite 3	SECTION <u>76</u>
<u>97</u>	6	Sep.	Nov.	125	Limited	Limited quota licenses; cow Cow or
		20	<u>1520</u>	]	<u>quota</u>	calf - SEE SECTION <u>76</u>

Hunt		Dates of	f Seasons	Limited			
Area	Type	Opens	Closes	Quota	License	Limitations	
98		Oct. 1	Oct. 15		General	General license; any Any elk - SEE	
		0 16				SECTION 76	
<u>98</u>		Oct. 16	Nov. 1520		General	General license; antlerless Antlerless elk – SEE SECTION 76	
98	1	Sep.	Oct. 31	350	Limited	Limited quota licenses; any Any elk -	
<u> 20</u>	-	20	34.31		quota	SEE SECTION 76	
<u>98</u>	1	Nov. 1	Nov. 15 <u>20</u>			Unused Area 98 Type 1 licenses valid for antlerless elk - SEE SECTION <b>76</b>	
		Jan. 16	Jan. 31			Unused Area 98 Type 1 licenses- valid for any elk on the Chimney Butte Hunter Management Area (a- limited number of required HMA- permission slips for this time period- will be issued)—SEE SECTION 7	
<u>98</u>	4	Sep. 20	Nov. 1520	75	<u>Limited</u> quota	Limited quota licenses; antlerless Antlerless elk - SEE SECTION 76	
<u>98</u>	6	Sep. 20	Nov. 1520	<del>275</del> <u>300</u>	Limited quota	Limited quota licenses; cow Cow or calf - SEE SECTION 76	
98		Nov. 16 <u>21</u>	Jan. 31			Unused Area 98 Type 1, Type 4 and Type 6 licenses valid for antlerless elk between Scab Creek and the East Fork River drainage, excluding Irish Canyon Creek and Muddy Creek drainages – SEE SECTION 76	
99	1	Oct. 1	Oct. 31	200	<u>Limited</u> quota	Limited quota licenses; any Any elk	
<u>99</u>	1	Nov. 1	Nov. 20			Unused Area 99 Type 1 licenses valid for antlerless elk	
<u>99</u>	4	Oct. 1	Nov. 20	225	<u>Limited</u> quota	Limited quota licenses; antlerless Antlerless elk	
100	1	Oct. 15	Oct. 31	<del>125</del> <u>100</u>	<u>Limited</u> quota	Limited quota licenses; antlered Antlered elk	
<u>100</u>	4	Oct. 15	Oct. 31	100 <u>50</u>	Limited quota	Limited quota licenses; antlerless Antlerless elk	
100	6	Oct. 1	Nov. 20	50	<u>Limited</u> <u>quota</u>	Limited quota licenses; cow Cow or calf valid east of the Red Creek Road (Bureau of Land ManagementB.L.M. Road 3219) and north of the Rocky Crossing Road (Bureau of Land ManagementB.L.M. Road 3214) and the Osborne Road (Bureau of Land ManagementB.L.M. Road 3212)	
100	7	Oct. 1	Oct. 31	<u>2550</u>	Limited quota licenses; cow Cow of calf valid east of U.S. Highway 191 south of Sweetwater County Road 15, at west of Sweetwater County Road 1		
102		Oct. 15	Oct. 24		General	General license; any Any elk	
<u>102</u>		Oct. 25	Nov. 30 <u>9</u>		General	General license; antlerless Antlerless elk	

<u>102</u>	6	Oct. 15	Nov.	<del>500</del> 250	Limited	Limited quota licenses; cow Cow or calf	
102	6	Dec.	30 <u>23</u> Dec.		quota	Unused Area 102 Type 6 licenses	
<u>102</u>	0	7 <u>6</u>	15 <u>14</u>			Onused Area 102 Type officenses	
<u>102</u>	7	Dec.	Jan. 31	25	Limited	Limited quota licenses; cow Cow or	
		15			quota	calf	

Hunt		Dates of	f Seasons	Limited			
Area	Type	Opens	Closes	Quota	<u>License</u>	Limitations	
103		Oct. 15	Oct. 24		General	General license; any Any elk	
<u>103</u>		Oct. 25	Nov.		<u>General</u>	General license; antlerless Antlerless	
100		0 17	30 <u>23</u>	100450		elk	
<u>103</u>	6	Oct. 15	Nov.	<del>100</del> 150	Limited	Limited quota licenses; cow Cow or	
103	6	Nov.	30 <u>23</u> Nov. 30		<u>quota</u>	calf Unused Area 103 Type 6 licenses	
<u>103</u>	<u>6</u>	28	110V. 30			Chuseu Area 103 Type o heenses	
<u>103</u>	<u>6</u>	Dec. 1520	Jan. 31			Unused Area 103 Type 6 licenses	
104		Oct. 15	Oct. 24		General	General license; any Any elk	
<u>104</u>		Oct. 25	Nov.		General	General license; antlerless Antlerless	
	_		<del>30</del> 23			elk	
<u>104</u>	6	Oct. 15	Nov.	<del>500</del> <b>700</b>	<u>Limited</u>	Limited quota licenses; cow Cow or	
104	6	Nov	30 <u>23</u>		<u>quota</u>	calf	
<u>104</u>	<u>6</u>	Nov. 28	Nov. 30			Unused Area 104 Type 6 licenses	
<u>104</u>	<u>6</u>	Dec. 7 <u>6</u>	Dec. <del>15</del> 14			Unused Area 104 Type 6 licenses	
<u>104</u>	7	Dec.	Dec. 31	<del>50</del> 100	<u>Limited</u>	Limited quota licenses; cow-Cow or	
		<u>1520</u>			<u>quota</u>	calf	
<u>104</u>	7	Jan. 1	Jan. 31			Unused Area 104 Type 7 licenses valid west of U.S. Highway 30 and east of Lincoln County Road 207 or east of Rock Creek within the Twin Creek drainage	
105		Oct. 15	Oct. 31		General	General license; any Any elk	
106		Oct. 15	Oct. 31		General	General license; any Any elk	
<u>106</u>		Nov. 1	Nov. 14		General	General license; antlerless Antlerless elk	
<u>106</u>	1	Nov. 15	Dec. 31	50	Limited quota	Limited quota licenses; any Any elk valid west of the Black's Fork River or north of Wyoming Highway 410	
<u>106</u>	4	Nov. 15	Dec. 31	100	<u>Limited</u> quota	Limited quota licenses; antlerless Antlerless elk	
<u>106</u>	4	Jan. 1	Jan. 31			Unused Area 106 Type 4 licenses valid on private land <u>or</u> west of the Black's Fork River or north of Wyoming Highway 410	
<u>106</u>	7	Aug. 15	Jan. 31	300	<u>Limited</u> <u>quota</u>	Limited quota licenses; cow Cow or calf valid on private land or west of the Black's Fork River or north of Wyoming Highway 410	
107		Oct. 15	Oct. 31		General	General license; any Any elk	
<u>107</u>		Nov. 1	Nov. 14		<u>General</u>	General license; antlerless Antlerless elk	
<u>107</u>	4	Nov. 15	Dec. 31	150	Limited quota	Limited quota licenses; antlerless Antlerless elk	
					1		
107	4	Jan. 1	Jan. 31			Unused Area 107 Type 4 licenses valid off national forest and within the Henry's Fork River drainage	

		15			<u>quota</u>	calf valid off national forest <del>, and</del> within the Henry's Fork River drainage
108	1	Oct. 11	Oct. 31	75	<u>Limited</u> quota	Limited quota licenses; any Any elk
<u>108</u>	4	Oct. 11	Nov. 30	<del>100</del> <u>50</u>	<u>Limited</u> <u>quota</u>	Limited quota licenses; antlerless Antlerless elk
<u>108</u>	6	Oct. 11	Nov. 30	<del>100</del> <u>150</u>	<u>Limited</u> quota	Limited quota licenses; cow Cow or calf
<u>108</u>	7	Dec. 1	Jan. 31	500	<u>Limited</u> quota	Limited quota licenses; cow Cow or calf
108		Dec. 1	Jan. 31			Unused Area 108 Type 1, Type 4 and Type 6 licenses valid for antlerless elk
110		Oct. 15	Oct. 31		General	General license; any Any elk, spikes excluded
<u>110</u>	6	Oct. 1	Nov. 14	100 <u>50</u>	Limited quota	Limited quota licenses; cow-Cow or calf

Hunt		Dates of	f Seasons	Limited		
Area	Type	Opens	Closes	Quota	License	Limitations
111	1	Oct. 10	Oct. 31	25	Limited	Limited quota licenses; any Any elk
					<u>quota</u>	
<u>111</u>	4	Oct. 10	Oct. 31	25	Limited	Limited quota licenses; antlerless-
					<u>quota</u>	<u>Antlerless</u> elk
<u>111</u>		Nov. 1	Jan. 31			Unused Area 111 Type 1 and Type 4
						licenses valid for antlerless elk off
						the Wyoming Game and Fish
						Commission's Morgan Creek
		0 . 10	7 01	2.5		Wildlife Habitat Management Area
	6	Oct. 10	<del>Jan. 31</del>	<del>25</del>		Limited quota licenses; cow or calf
						valid off the Wyoming Game and
						Fish Commission's Morgan Creek Wildlife Habitat Management Area
111	<del>7</del> 6	Nov. 1	Jan. 31	<del>25</del> 125	Limited	Limited quota licenses; cow Cow or
1111	<del>7</del> 0	NOV. 1	Jan. 31	<del>23</del> 123	quota_	calf valid off the Wyoming Game
					<u>quota</u>	and Fish Commission's Morgan
						Creek Wildlife Habitat Management
						Area
113	1	Nov. 5	Nov. 30	50	Limited	Any elk
110	1 =	110110	1101100	<u> </u>	quota	III., UII
113	4	Nov. 5	Nov. 30	25	400000	Limited quota licenses; antlerless elk
114	1	Oct. 1	OctJan.	50	Limited	Limited quota licenses; any Any elk
			31		quota	1 , 3
		Nov. 1	<del>Jan. 31</del>			Unused Area 114 Type 1 licenses
						valid for any elk north and west of
						Carbon County Road 3
<u>114</u>	6	Aug.	Jan. 31	<del>200</del> 150	Limited	Limited quota licenses; cow-Cow or
		15			<u>quota</u>	calf
116		Oct. 15	Nov. 10		<u>General</u>	General license; any Any elk
<u>116</u>		Nov.	Nov. 30		General	General license; antlerless Antlerless
		11				elk
<u>116</u>	6	Oct. 15	Jan. 31	250	<u>Limited</u>	Limited quota licenses; cow Cow or
					<u>quota</u>	calf
<u>116</u>	8	Aug.	Oct. 14	50	<u>Limited</u>	Limited quota licenses; cow Cow or
		15			<u>quota</u>	calf valid off national forest
117	1	Oct. 15	Nov. 30	275	<u>Limited</u>	Limited quota licenses; any Any elk
44=		D 1	7 01		<u>quota</u>	V 14 117 T 11
<u>117</u>	1	Dec. 1	Jan. 31			Unused Area 117 Type 1 licenses
117	4	Oat 15	Ion 21	250	I imitad	valid for antlerless elk
<u>117</u>	4	Oct. 15	Jan. 31	250	<u>Limited</u>	Limited quota licenses; antlerless
117	6	Oct. 15	Jan. 31	250	<u>quota</u> Limited	Antlerless elk Limited quota licenses; cow-Cow or
<u>117</u>	0	Oct. 13	Jail. 31	230	quota_	calf
117	8	Aug.	Oct. 14	50	<u>Limited</u>	Limited quota licenses; cowCow or
11/		15	001. 14	50	quota_	calf valid off national forest
118	1	Oct. 23	Nov. 12	25	Limited	Limited quota licenses; antlered
110		331. 23	1,57.12	20	quota	Antlered elk
118	4	Oct. 23	Nov. 12	25	Limited	Limited quota licenses; antlerless
		250.23	1,5,112		quota	Antlerless elk
118	6	Oct. 1	Nov. 30	25	Limited	Limited quota licenses; cow Cow or
					quota	calf valid south of the Mineral X
L		L	<u>i</u>	<u> </u>	-1	

						Road (Sweetwater County Road 63
						and Bureau of Land
						ManagementB.L.M. Road 3206)
120	1	Oct. 9	Oct. 31	150	Limited	Limited quota licenses; any Any elk
					<u>quota</u>	
<u>120</u>	1	Nov. 1	Nov. 30			Unused Area 120 Type 1 licenses
						valid for antlerless elk
<u>120</u>	4	Oct. 9	Nov. 30	75	Limited	Limited quota licenses; antlerless
					<u>quota</u>	<u>Antlerless</u> elk
<u>120</u>	6	Oct. 9	Nov. 30	75	Limited	Limited quota licenses; cow Cow or
					<u>quota</u>	calf
121	1	Nov. 1	Nov. 30	<del>100</del>		Limited quota licenses; any elk-
	4	Oct. 1	Oct. 31	<del>50</del>	Limited quota licenses; antlerless elk	
	5	Nov. 1	Dec. 31	<del>50</del>		Limited quota licenses; antlerless elk-
	6-	Nov. 1	Dec. 31	<del>200</del>		Limited quota licenses; cow or calf

122   1   Dec. 1   Dec. 14   Unused A valid for a	Limitations puota licenses; any Any elk Area 122 Type 1 licenses antlerless elk
122   1   Dec. 1   Dec. 14   Unused A valid for a	Area 122 Type 1 licenses
122         1         Dec. 1         Dec. 14         Unused A valid for a	
valid for a	
	antlerless elk
100   C   Opt 15   Dec 14   100   Thurston I	
<u>122</u>   6   Oct. 15   Dec. 14   100   <u>Limited</u>   <u>Limited q</u>	<del>juota licenses; cow</del> - <u>Cow</u> or
<u>quota</u> calf	
<del>123</del>   <del>1</del>   <del>Sep.</del>   <del>Oct. 10</del>   <del>75</del>   Limited q	<del>juota licenses; any elk</del>
10	
	<del>juota licenses; antlerless</del>
Oct. quota Antlerles	ss elk
20	
	<del>juota licenses; cow or calf</del>
124   1   Oct. 15   Nov. 30   40   <u>Limited</u>   <u>Limited q</u>	<del>juota licenses; any <b>Any</b> e</del> lk
<u>quota</u>	
	<del>juota licenses; antlerless-</del>
<u>quota</u> <u>Antlerles</u>	
	Area 124 Type 4 licenses
	the Tipton Hunter
	nent Area (HMA
	<u>on slip required)</u>
	<del>juota licenses; any <u>Any</u> e</del> lk
<u>quota</u>	
	Area 125 Type 1 licenses
	antlerless elk
<del></del>	<del>juota licenses; cow <u>Cow</u> or</del>
<u>quota</u> calf	
	icense; any Any elk
<del>-                                    </del>	icense; antlerless Antlerless
elk	
	icense; any Any elk
	icense; antlerless Antlerless
elk	
<del>                                     </del>	icense; any Any elk
	<del>icense; any <u>Any</u> e</del> lk
<del></del>	icense; antlerless Antlerless
elk	
	<del>juota licenses; cow <u>Cow</u> o</del> r
<u>quota</u> calf	
	icense; any Any elk

Please see Important Hunting Information section of the Elk Hunting Regulations brochure regarding Chronic Wasting Disease.

Section 4<u>3</u>. Special Archery Seasons. Hunt Areas listed in this Section shall have special archery hunting seasons during the dates specified in this Section. Archers shall possess a general elk license or a limited quota elk license in addition to an archery license in order to hunt elk during any special archery season. <u>Archers with limited quota Type 9 elk licenses are not required to obtain an archery license</u>. There is no special archery season for license types with a closing date prior to September 1 as specified in Section 2.

Special Archery Seasons	Dates of	Seasons
Hunt Areas	<b>Opens</b>	Closes
1, 6-16, 19, 21-25, 27, 28, 30-34, 47-49, 54-56, 58, 59, 61-64, 83, 87-96, 99, 100,	Sep. 1	Sep. 30
<u>102-111, 113, 114, 116-118, 120, 122-128, 130</u>		_
<u>3</u>	Sep. 1	Sep. 14
<u>35-37, 41, 45, 67-69</u>	Sep. 15	Sep. 30
66, 123	Sep. 1	Sep. 9
60, 70, 71, 73, 97, 98	Sep. 1	Sep. 19
<u>78, 80-82, 84-86</u>	<u>Sep. 1</u>	<u>Sep. 25</u>

Archers with general <u>or limited quota Type 1, 2, 3, or 0</u> elk licenses <u>shall only hunt in those <u>may</u> <u>hunt any elk in the Hunt AreasArea(s)</u>, or portion of <u>the Hunt Area(s)</u> specified in Section <u>32 as open to hunting with a general license and may take any elk.</u></u>

Archers with limited quota Type 4, 5, 6, 7 or 8 elk licenses may only hunt antlerless elk in the Hunt Area(s) or portion of the Hunt Area(s) specified in Section 3 for which their license is validallowed on the earliest opening date for which their license type is valid as specified in Section 2. Archers shall only hunt the sex of elk allowed to be taken on the earliest opening date for which their license type is valid as specified in Section 3.

Archers with limited quota Type 9 elk licenses are not required to obtain an archery license in addition to the Type 9 license.

Archers with a limited quota Hunt Area 9 Type 6 license may hunt the entire hunt area during the special archery season.

Archers with a limited quota Hunt Area 10 Type 6 license may hunt the entire hunt area during the special archery season.

Archers with a limited quota Hunt Area 37 Type 6 license may hunt the entire hunt area during the special archery season.

Archers with a limited quota Hunt Area 41 Type 6 license may hunt the entire hunt area during the special archery season.

Archers with the following limited quota license types may hunt the entire area during the special archery season.

Hunt Areas	<u>Type</u>
33, 56	4
45, 95	<u>5</u>
7, 9, 10, 16, 37, 41, 61, 63, 67, 78, 84, 85	<u>6</u>
<u>64</u>	<u>7</u>

	Dates of Seasons	
Hunt Area	<del>Opens</del>	Closes
1, 5 16, 19, 21 25, 27, 28, 30 34, 47 49, 54 56, 58, 59, 61 65, 83, 87 96, 99, 100,	Sep. 1	Sep. 30
<del>102 111, 113, 114, 116 118, 120 122, 124 128, 130</del>		
3	Sep. 1	Sep. 14
<del>35 37, 41, 45, 67 69</del>	Sep. 15	Sep. 30
66, 123	Sep. 1	Sep. 9

7-31

60, 70, 7	1, 73, 97, 98	Sep. 1	Sep. 19
<del>78, 80 8</del>	<del>2, 84-86</del>	Sep. 1	<del>Sep. 25</del>

#### Section 54. Disabled Hunter Season Extension.

- (a)—Any person qualified for and in possession of a Disabled Hunter Permit issued by the Department in accordance with Wyoming Game and Fish-Commission Regulation regulation Chapter 35, Regulation For Disabled Hunter And Disabled Hunter Companion Permits, may hunt elk five (5) days prior to the earliest opening date in the Hunt Area(s) and for the sex of elk set forth by the limitations of their license as specified in Section 32 of this Chapter, excluding areas within Grand Teton National Park (Hunt Areas 75 and 79) and the National Elk Refuge (Hunt Area 77).
- (b) Hunters participating in a disabled hunter season extension shall be in possession of a Disabled Hunter Permit which shall be immediately produced for inspection upon request of an officer authorized to enforce this regulation.
- **Section 65. Youth Elk Seasons.** Youth hunters who possess a full price youth elk license valid for the taking of an antlered elk may take any elk during an antlered elk season in the Hunt Area(s) where their license is valid as specified in Section 32 of this Chapter, excluding areas within Grand Teton National Park (Hunt Areas 75 and 79) and the National Elk Refuge (Hunt Area 77).
- Section 76. Elk Feedground Special Management Permit. The Department's elk feedground program is a special management program that requires additional expenditures for the feeding of wildlife. An Elk Feedground Special Management Permit shall be required of any person who hunts elk in the Hunt Areas identified in subsection (a) of this section. The Elk Feedground Special Management Permit shall be in possession of any person while hunting elk in those hunt areas and shall be immediately produced upon request from an authorized Department representative. Any person who purchases an Elk Feedground Special Management Permit for the purpose set forth in this section shall sign his name in ink across the face of the permit. Hunters who acquire an elk feedground special management permit through the Electronic Licensing Service (ELS) shall not be required to meet the signature provision of this section. The permit shall be available at Cheyenne Headquarters, Department Regional Offices and at designated license selling agents.
  - (a) Elk Hunt Areas 70, 71, 75, 77-98.

# Section 87. Regulations Governing Elk Hunting in Grand Teton National Park (Hunt Areas 75 and 79) and the National Elk Refuge (Hunt Area 77).

- (a) NO HUNTER MAY HARVEST MORE THAN ONE (1) ELK IN GRAND TETON NATIONAL PARK.
- (b) Successful completion of a hunter safety course is required, regardless of a hunter's age, prior to hunting in Grand Teton National Park and a hunter safety certificate shall be in possession when hunting elk.
- (c) A Park or National Elk Refuge Permit is required prior to hunting elk and shall be in possession while hunting elk in Grand Teton National Park or the National Elk Refuge.
- (d) That portion of Hunt Area 75 beginning at the Lost Creek Road (U.S.F.S. Road 30340) at U.S. Highway 26-89-191; easterly along said road to the Grand Teton National Park boundary; southerly along said boundary to the intersection with the Shadow Mountain-Kelly Road (U.S.F.S. Road 30340) and the Antelope Flats Road at Carpenter Draw; southwesterly southerly and westerly along said road to the Junction of the Mormon Row Road; northerly along said road to the Antelope Flats Road; westerly along said road to U.S. Highway 26-89-191; northeasterly along said highway to the Lost Creek Road (U.S.F.S.

Road 30340), described as the Antelope Flats and the hayfields areas shall be open only to antlerless elkhuntingshall be known as the Antelope Flats portion of the hunt area.

- (e) That portion of Hunt Area 75 beginning where U.S. Highway 191 crosses Ditch Creek; northerly along said highway to the Deadmans Bar Access Road; westerly along said road to the eastern most bank of the main channel of the <a href="Snake River">Snake River</a>; southerly along said river to the confluence of Ditch Creek and the Snake River; easterly along said creek to U.S. Highway 191 shall be known as the Snake River Bottom of the hunt area.
- (f) An area one-quarter (1/4) mile wide along either side of U.S. Highway 26-89-191 shall be closed to all elk hunting within Grand Teton National Park.
- (g) An area within one-half (1/2) mile of any building shall be closed to elk hunting within Grand-Teton National Park buildings as indicated on the detailed Area 75 and 79 hunt area maps provided with a park permit shall be closed to elk hunting in Grand Teton National Park. Buildings not included in this closure include those within the Gros Ventre Campground, all stand-alone toilets or well houses, the McCollister Cabin, the Shane Cabin, the Cunningham Cabin, the Cowboy Cabin and the Elk Ranch buildings.
- (h) A portion of Hunt Area 75 in the SW one-quarter (1/4) of Section 22, T43N, R115W, S one-half (1/2), S one-half (1/2) of Sections 3 and 4, T42N, R115W shall be closed to elk hunting, as posted in the field.
- (i) Legal firearms include rifles with a barrel bore diameter of at least .24 caliber that fire a cartridge that is two (2) inches or more in length. The use of handguns and archery equipment for hunting are prohibited in Grand Teton National Park.

#### Section 98. Hunt Area Descriptions.

Area and Number.

- **Area 1. Black Hills.** Beginning where the north boundary of the Black Hills National Forest crosses the Wyoming-South Dakota state line; southerly along said line to U.S.F.S. Road 807; northwesterly along said road to Moskee; northerly along the Moskee Road to its junction with U.S.F.S. Road 863; northerly along said road to the Black Hills National Forest boundary marker and one-quarter (1/4) mile south of Ranch A; easterly along said boundary to the Wyoming-South Dakota state line.
- **Area 2. Fortification**. Beginning where the Wild Horse Road (Sheridan County Road 38) crosses the Powder River at Arvada; easterly along said road to the Echeta Road (Sheridan County Road 293); southeasterly along said road to the Montgomery Road; westerly along said road to the Kingsbury Road; southerly along said road to Interstate Highway 90; westerly along said highway to the Powder River; northerly down said river to the Wild Horse Road (Sheridan County Road 38).
- **Area 3. Rawhide.** Beginning at the intersection of U.S. Highway 20 and U.S. Highway 85 in the town of Lusk; easterly along U.S. Highway 20 to the Wyoming-Nebraska state line; southerly along said line to the Colorado state line; westerly along said state line to U.S. Interstate 25; northerly along said highway to U.S. Highway 26; easterly along said highway to the North Platte River; northerly and westerly up said river to Interstate Highway 25; northerly along said Interstate to U.S. Highway 20; easterly along said highway to the intersection of U.S. Highway 20 and U.S. Highway 85 in the town of Lusk.
- Area 5. Iron Mountain. Beginning at the city of Laramie and U.S. Highway 30 287; northerly along said highway to Wyoming Highway 34; northerly and easterly along said highway to Interstate Highway 25; southerly along said highway to Wyoming Highway 211 in Laramie County; northwesterly along said highway to the Fisher Canyon-Rogers Canyon Road (Laramie County Road 228-Albany County

Road 17); westerly and southerly along said road to Curtis Street; westerly along said street to U.S. Highway 30 287.

Area 6. Pole Mountain. Beginning where Interstate Highway 25 crosses the Wyoming Colorado state line; westerly along said line to U.S. Highway 287; northerly along said highway to Curtis Street; easterly along said street to the Rogers Canyon Fisher Canyon Road (Albany County Road 17 Laramie County Road 228); northeasterly along said road to Wyoming Highway 211; southeasterly along said highway to Interstate Highway 25; southerly along said highway to the Wyoming Colorado state line. Beginning at the city of Laramie and U.S. Highway 30-287; northerly along said highway to Wyoming Highway 34; northerly and easterly along said highway to Interstate Highway 25; southerly along said highway to the Wyoming-Colorado state line; westerly along said line to U.S. Highway 287; northerly along said highway to the city of Laramie and U.S. Highway 30-287.

Area 7. Laramie Peak. Beginning at the confluence of Deer Creek and the North Platte River in the town of Glenrock; easterly and southerly down said river to the town of Guernsey and U.S. Highway 26; westerly along said highway to Interstate Highway 25; southerly along said highway to Wyoming Highway 34; southwesterly along said highway to U.S. Highway 30-287; northwesterly along said highway to Wyoming Highway 487 at the town of Medicine Bow; northerly along said highway to; the Little Medicine Bow River; northeasterly and northerly along said river to the Shirley Ridge Road (Carbon County Road 2E); northwesterly along said road to Wyoming Highway 487; northwesterly along said highway to the Lone Tree Road (Bureau of Land Management B.L.M. Road 3141); northerly along said road to the Spring Creek Road; easterly along said road to the Bates Creek Road (Natrona County Road 402); northeasterly along said road to the Squaw Springs Trail Road; northeasterly along said road to U.S.F.S. Road 660; easterly along said road to Curry Creek; northwesterly down said creek to Deer Creek; northerly down said creek to the North Platte River at the town of Glenrock.

**Area 8. Boulder Ridge.** Beginning at the city of Laramie and U.S. Highway 287; southerly along said highway to the Wyoming-Colorado state line; westerly along said line to Wyoming Highway 10; northerly along said highway to Wyoming Highway 230 at Woods Landing; northeasterly along said highway to U.S. Highway 287 at the city of Laramie.

**Area 9. South Snowy Range.** Beginning at the city of Laramie and Wyoming Highway 230; southwesterly along said highway to Woods Landing and Wyoming Highway 10; southerly along said highway to the Wyoming-Colorado state line; westerly along said line to Wyoming Highway 230; northeasterly along said highway to U.S.F.S. Road 512; northwesterly along said road to U.S.F.S. Road 543; northerly along said road to Douglas Creek at Keystone; northerly up said creek to the divide between the Laramie River and the North Platte River; northerly along said divide to Wyoming Highway 130; easterly along said highway to Wyoming Highway 230.

**Area 10. Rock Creek.** Beginning at the city of Laramie and Wyoming Highway 130; westerly along said highway to the divide between the Laramie River and the North Platte River; northerly along said divide to the divide between the Medicine Bow River and the Laramie River at Medicine Bow Peak; northeasterly along said divide to Sheep Lake Trail 389; northwesterly along said trail to Deep Creek; northeasterly down said creek to Rock Creek; northeasterly down said creek to Interstate Highway 80 at Arlington; southeasterly along said highway to Wyoming Highway 130.

Area 11. Medicine Bow River. Beginning where Interstate Highway 80 crosses Rock Creek at Arlington; southwesterly up said creek to Deep Creek; southwesterly up said creek to Sheep Lake Trail 389; southeasterly along said trail to the divide between the Laramie River and the Medicine Bow River; southwesterly along said divide to Medicine Bow Peak and the divide between the Medicine Bow River and Brush Creek; northwesterly along said divide to U.S.F.S. Road 103; northwesterly along said road to the North Brush Creek Road (U.S.F.S. Road 100); northerly along said road to the Sand Lake Road (U.S.F.S. Road 101); northwesterly along said road to the Cedar Pass Road (U.S.F.S. Road 261); southwesterly along said road to U.S.F.S. Road 115; northerly along said road to the Pass Creek Basin

Road; northerly along said road to the Pass Creek Road (Carbon County Road 404); northerly along said road to Wyoming Highway 72; northwesterly along said highway to Interstate Highway 80 at the west Elk Mountain interchange; southeasterly along said highway to Rock Creek.

Area 12. Kennaday Peak. Beginning at the junction of the North Platte River and Interstate Highway 80 at Fort Steele Bridge; easterly along said highway to Wyoming Highway 130 at the Saratoga interchange; southerly along said highway to the Pass Creek Road (Carbon County Road 404); easterly along said road to the Pass Creek Basin Road; southerly along said road to U.S.F.S. Road 115; southerly along said road to the Cedar Pass Road (U.S.F.S. Road 261); northeasterly along said road to the Sand Lake Road (U.S.F.S. Road 101); southeasterly along said road to the North Brush Creek Road (U.S.F.S. Road 100); southerly along said road to U.S.F.S. Road 103; southeasterly along said road to the divide between Brush Creek and the Medicine Bow River; southeasterly along said divide to Medicine Bow Peak and the Laramie River-North Platte River divide; southerly along said divide to Wyoming Highway 130; westerly and northerly along said highway to the North Platte River at Saratoga; northwesterly down said river to Interstate Highway 80.

**Area 13. Encampment River.** Beginning where the Continental Divide crosses the Wyoming-Colorado state line; northerly along said divide to Wyoming Highway 70; easterly along said highway to Wyoming Highway 230; southeasterly along said highway to the Wyoming-Colorado state line; westerly along said line to the Continental Divide.

**Area 15. Spring Creek.** Beginning where Wyoming Highway 71 (Rawlins Sandstone Road) crosses the Continental Divide; northerly along said highway to Sage Creek; easterly down said creek to the North Platte River; southerly up said river to Wyoming Highway 130; southerly along said highway to Wyoming Highway 230; southeasterly along said highway to Wyoming Highway 70; westerly along said highway to the Continental Divide; northerly along said divide to Wyoming Highway 71.

Area 16. Shirley Mountain. Beginning at the junction of Interstate Highway 80 and the North Platte River; northeasterly down said river to Wyoming Highway 220 at Government Bridge; northeasterly along said highway to the Bolton Creek Road (Natrona County Road 404); southeasterly along said road to the Bates Hole Stock Trail (Natrona County Road 403); southeasterly along said road to Wyoming Highway 487; southerly along said highway to the Shirley Ridge Road (Carbon County Road 2E); easterly and southerly along said road to the Little Medicine Bow River; southerly and southwesterly along said river to Wyoming Highway 487; southerly along said highway to U.S. Highway 30-287 at the town of Medicine Bow; southwesterly along said highway to Interstate Highway 80; westerly along said interstate to the North Platte River.

Area 19. Muddy Mountain. Beginning at the confluence of Deer Creek and the North Platte River at the town of Glenrock; southerly up said creek to Curry Creek; southeasterly up said creek to U.S.F.S. Road 660; northwesterly along said road to the Squaw Springs Trail Road; southwesterly along said road to the Bates Creek Road (Natrona County Road 402); southwesterly along said road to the Spring Creek Road; westerly along said road to the Lone Tree Road (Bureau of Land ManagementB.L.M. Road 3141); southerly along said road to Wyoming Highway 487; northwesterly along said highway to the Bates Hole Stock Trail (Natrona County Road 403); northwesterly along said road to the Bolton Creek Road (Natrona County Road 404); northwesterly along said road to Wyoming Highway 220; southwesterly along said highway to the North Platte River at Government Bridge; easterly down said river to Wyoming Highway 95.

**Area 21. Baggs.** Beginning at the junction of Wyoming Highway 789 and the Wyoming-Colorado state line; northerly along said highway to Muddy Creek north of Dad; easterly up said creek to the Muddy Creek Road (Bureau of Land ManagementB.L.M. Road 3306); easterly along said road to Miller Hill Road (Bureau of Land ManagementB.L.M. Road 3328); southeasterly along said road to the McCarty Canyon Road (Carbon County Road 503); northeasterly along said road to the Sage Creek Road (Carbon County Road 401); southerly along said road to the Continental Divide at Middlewood Hill;

southerly along said divide to the Wyoming-Colorado state line; westerly along said line to Wyoming Highway 789.

- **Area 22. Ferris.** Beginning where Wyoming Highway 287 intersects Wyoming Highway 220 at Muddy Gap Junction; northeasterly along Wyoming Highway 220 to the Buzzard Road (Natrona County Road 410-Carbon County Road 497); southerly along said road to the South Ferris Road (Carbon County Road 100); westerly along said road to U.S. Highway 287; northerly along said highway to Muddy Gap Junction.
- Area 23. Rattlesnake. Beginning where Wyoming Highway 220 intersects the Dry Creek Road (Natrona County Road 321); northwesterly along said road to the Gas Hills Road (Natrona County Road 212); northeasterly along said road to U.S. Highway 20-26 at the town of Waltman; easterly along said highway to the North Platte River at the city of Casper; southwesterly up said river to the Kortes Road (Natrona County Road 407); northerly along said road to Wyoming Highway 220; westerly along said highway to the Dry Creek Road (Natrona County Road 321).
- **Area 24. Green Mountain.** Beginning at the junction of U.S. Highway 287 and Wyoming Highway 220; southerly along U.S. Highway 287 to Wyoming Highway 73; westerly along said highway to the Bairoil Road (Sweetwater County Road 22); westerly along said road to the Wamsutter-Crooks Gap Road (Fremont County Road 318 and Sweetwater County Road 23); northerly along said road to the Three Forks-Atlantic City Road (Bureau of Land Management<u>B.L.M.</u> Road 2317); westerly along said road to the Bison Basin Road (Fremont County Road 281 and Bureau of Land Management<u>B.L.M.</u> Road 3221); northerly along said road to U.S. Highway 287; easterly along said highway to Wyoming Highway 220.
- Area 25. South Pass. Beginning where U.S. Highway 287 crosses the south boundary of the Wind River Reservation; easterly along said boundary to Wyoming Highway 135; southerly along said highway to U.S. Highway 287 at Sweetwater Station; easterly along said highway to the Bison Basin Road (Fremont County Road 281 and Bureau of Land Management B.L.M. Road 3221); southerly along said road to the Three Forks Road-Atlantic City Road (Bureau of Land Management B.L.M. Road 2317); westerly along said road to the Sweetwater River at Phelps-Dodge Bridge; southwesterly up said river to Wyoming Highway 28; northeasterly up said highway to U.S. Highway 287; northerly along said highway to the south boundary of the Wind River Reservation.
- **Area 27. Upper Sweetwater.** Beginning where Wyoming Highway 28 crosses the Sweetwater River; northwesterly up said river to the divide between the Sweetwater River and the Popo Agie River drainages at Sweetwater Gap; southeasterly along said divide to Granite Peak and the head of Willow Creek; southeasterly down said creek to Wyoming Highway 28; southwesterly along said highway to the Sweetwater River.
- **Area 28. Cony Mountain.** Beginning where U.S. Highway 287 crosses the south boundary of the Wind River Reservation; southeasterly along said highway to Wyoming Highway 28; southwesterly along said highway to Willow Creek; northwesterly up said creek to the divide between the Sweetwater River and Popo Agie River drainages at Granite Peak; northwesterly along said divide to the Continental Divide; northwesterly along said divide to the south boundary of the Wind River Reservation; easterly along said boundary to U.S. Highway 287.
- Area 30. Aspen Mountain. Beginning where Interstate Highway 80 crosses the Green River; easterly along said highway to the town of Rock Springs and Wyoming Highway 430; southeasterly along said highway to the Mud Springs Road (Sweetwater County Road 32); southwesterly along said road to Aspen Mountain Road (Sweetwater County Road 27); southerly along said road to Clay Basin Pipeline Road (Sweetwater County Road 71); southwesterly along said road to the Ramsey Ranch Road (Sweetwater County Road 34); westerly along said road to U.S. Highway 191; westerly along said highway to the Ramsey Ranch Road (Sweetwater County Road 34); northerly along said road to Sage Creek Road (Sweetwater County Road 36); westerly along said road to Sage Creek; westerly down said creek to

Flaming Gorge Reservoir; northerly along the east shore of said reservoir to the Green River; northeasterly then northwesterly up said river to Interstate Highway 80.

- **Area 31. Little Mountain.** Beginning where the east shore of Flaming Gorge Reservoir crosses the Wyoming-Utah state line; northerly along the east shore of Flaming Gorge Reservoir to its confluence with Sage Creek; easterly up said creek to the Sage Creek Road (Sweetwater County Road 36); easterly along said road to the Ramsey Ranch Road (Sweetwater County Road 34); southerly along said road to U.S. Highway 191; southerly along said highway to the Wyoming-Utah state line; westerly along said line to the east shore of Flaming Gorge Reservoir.
- Area 32. Pine Mountain. Beginning where Wyoming Highway 430 crosses the Wyoming-Colorado state line; westerly along said line to the Wyoming-Utah state line; westerly along said line to U.S. Highway 191; northerly along said highway to the Ramsey Ranch Road (Sweetwater County Road 34); easterly along said road to the Clay Basin Pipeline Road (Sweetwater County Road 71); northeasterly along said road to the Aspen Mountain Road (Sweetwater County Road 27); northerly along said road to the Mud Springs Road (Sweetwater County Road 32); northeasterly long said road to Wyoming Highway 430; southerly along said highway to the Wyoming-Colorado state line.
- Area 33. Middle Fork. Beginning at the Kaycee interchange on Interstate Highway 25; southeasterly along said highway to the Midwest interchange and the Smoky Gap Road (Natrona County Road 115); westerly along said road to the Dead Horse Road (Natrona County Road 114); southwesterly along said road to the Wild Horse Trail Road (Natrona County Road 113); westerly along said road to the 33 Mile Road (Natrona County Road 110); northwesterly along said road to the Hazelton Road (Washakie County Road 81); northerly along said road to the Barnum Mountain Road; easterly along said road to the Barnum Road (Johnson County Road 78) at the town of Barnum; easterly along said road to Wyoming Highway 190; northeasterly along said road to Wyoming Highway 191; easterly along said highway to Interstate Highway 25.
- Area 34. Upper Powder River. Beginning at the junction of Wyoming Highway 196 and the Crazy Woman Canyon Road (Johnson County Road 14); southerly along said highway to Wyoming Highway 191 at the town of Kaycee; westerly along said highway to Wyoming Highway 190; westerly along said highway to the town of Barnum and the Barnum Mountain Road; westerly along said road to the Hazelton Road (Washakie County Road 81-Johnson County Road 3); northerly along said road to the Gold Mine Road (U.S.F.S. Road 452); northerly along said road to the Canyon Creek Road (U.S.F.S. Road 25); northerly along said road to U.S. Highway 16; easterly along said highway to the Crazy Woman Canyon Road; easterly along said road to Wyoming Highway 196.
- Area 35. Hunter Mesa. Beginning where U.S. Highway 87 business loop crosses French Creek; southerly along said highway to Wyoming Highway 196; southerly along said highway to the Crazy Woman Canyon Road (Johnson County Road 14); westerly along said road to U.S. Highway 16; westerly along said highway to the divide along the Big Horn Mountain range at Powder River Pass; northwesterly along said divide to North Clear Creek; easterly down said creek to the North Fork Ditch; easterly down said ditch to French Creek; easterly down said creek to the U.S. Highway 87 business loop.
- **Area 36. Rock Creek.** Beginning where Interstate Highway 90 crosses Piney Creek; southeasterly along said highway to Interstate Highway 25; southerly along said highway to French Creek east of the town of Buffalo; westerly up said creek to the North Fork Ditch; westerly up said ditch to the North Fork of Clear Creek; westerly up said creek to the divide along the Big Horn Mountain range; northerly along said divide to South Piney Creek; northeasterly down said creek to Piney Creek; easterly down said creek to Interstate Highway 90.
- **Area 37. Goose.** Beginning at the junction of U.S. Highway 14 and Interstate Highway 90 east of the town of Ranchester; southerly along said highway to Piney Creek; westerly up said creek to South Piney Creek; southwesterly up said creek to the divide along the Big Horn Mountain range; northwesterly

along said divide to the Woodchuck Pass Road (U.S.F.S. Road 226); northerly along said road to the Goose (Red Grade) Road (U.S.F.S. Road 26); northwesterly along said road to the Black Mountain Road (U.S.F.S. Road 16); northeasterly along said road to U.S. Highway 14; easterly along said road to Interstate Highway 90.

- Area 38. Tongue. Beginning where Interstate Highway 90 crosses the Wyoming-Montana state line; southeasterly along said highway to U.S. Highway 14; westerly along said highway to the Black Mountain Road (U.S.F.S. Road 16); southerly along said road to the Goose (Red Grade) Road (U.S.F.S. Road 26); southerly along said road to the Woodchuck Pass Road (U.S.F.S. Road 226); southerly along said road to Woodchuck Pass and the divide along the Big Horn Mountain range; northwesterly along said divide to U.S. Highway 14 at Granite Pass; northerly along said highway to the Hunt Mountain Road (U.S.F.S. Road 10); northwesterly along said road to U.S. Highway 14A; westerly along said highway to the Devils Canyon Road (U.S.F.S. Road 14); northerly along said road to the Sheep Mountain Road (U.S.F.S. Road 11); northerly along said road to the Wyoming-Montana state line; easterly along said line to Interstate Highway 90.
- **Area 39. Deer Creek.** Beginning where U.S. Highway 14A crosses the Big Horn River; northerly down said river to the Wyoming-Montana state line; easterly along said line to the Sheep Mountain Road (U.S.F.S. Road 11); southerly along said road to the Devils Canyon Road (U.S.F.S. Road 14); southerly along said road to U.S. Highway 14A; westerly along said highway to the Big Horn River.
- **Area 40. Horse Creek.** Beginning on the Big Horn River in the town of Greybull; northerly down said river to U.S. Highway 14A; easterly along said highway to the Hunt Mountain Road (U.S.F.S. Road 10); southeasterly along said road to U.S. Highway 14 at Granite Pass; southwesterly along said highway to the Big Horn River at the town of Greybull.
- Area 41. Medicine Lodge. Beginning where U.S. Highway 14 crosses the Bighorn River in the town of Greybull; easterly along said highway to Granite Pass and the divide along the Bighorn Mountain range; southeasterly along said divide to the divide between Medicine Lodge Creek and Paint Rock Creek; southwesterly along said divide to the Cold Springs Road (U.S.F.S. Road 344) at the Upper Medicine Lodge Lake; southwesterly along said road to the Alkali Road (U.S.F.S. Road 338-Bureau of Land-ManagementB.L.M. Road 1111); southerly along said road to Wyoming Highway 31; westerly along said highway to the Bighorn River at the town of Manderson; northerly down said river to U.S. Highway 14 in the town of Greybull.
- Area 45. Paint Rock Creek. Beginning where U.S. Highway 16 crosses the Big Horn River in the town of Worland; northerly down said river to Wyoming Highway 31 at the town of Manderson; easterly along said highway to the Cold Springs Road (Bureau of Land Management B.L.M. /U.S.F.S. Road 344); northeasterly along said road to the divide between Medicine Lodge Creek and Paint Rock Creek at Upper Medicine Lodge Lake; easterly along said divide to the divide along the Big Horn Mountain range; southeasterly along said divide to U.S. Highway 16 at Powder River Pass; westerly along said highway to the Canyon Creek Road (U.S.F.S. Road 25); southerly along said road to the Gold Mine Road (U.S.F.S. Road 452); southerly along said road to the Bighorn National Forest boundary; westerly along said boundary to U.S. Highway 16; westerly along said highway to the Bighorn River in the town of Worland.
- Area 47. Copper Mountain. Beginning where the Big Horn River intersects Wyoming Highway 172 (Black Mountain Road); easterly along said highway to the Kirby Creek Road (Hot Springs County Road 7); southerly along said road to the Bridger Creek Road (Fremont County Road 259); southerly along said road to the Badwater Road (Fremont County Road 117); southeasterly along said road to the Lysite-Moneta Road (Fremont County Road 176); southerly along said road to U.S. Highway 20-26; westerly along said highway to the town of Shoshoni; northerly along U.S. Highway 20 to the Wind River Reservation boundary; north and west along said boundary to the Big Horn River; northerly down said river to Wyoming Highway 172.

Area 48. Upper Nowood. Beginning at the town of Moneta and U.S. Highway 20-26; northerly along the Lysite-Moneta Road (Fremont County Road 176) to the Badwater Road (Fremont County Road 117) at the town of Lysite; westerly along said road to the Bridger Creek Road (Fremont County Road 259); northerly along the Bridger Creek Road to the Kirby Creek Road (Hot Springs County Road 7); northerly along said road to Wyoming Highway 172 (Black Mountain Road); easterly along said road to the Murphy Dome-Mud Creek Road (Bureau of Land Management B.L.M. Road 1409); northeasterly along said road to the Nowater Stock Drive Road (Bureau of Land Management B.L.M. Road 1404); easterly along said road to the Upper Nowood Road; northeasterly along said road to Deep Creek; southerly up said creek to Lost Creek; southerly up said creek to the Cherry Creek Hill Stock Drive Road; northeasterly along said road to the Hazelton Road (Washakie County Road 6215); southwesterly along said road to Natrona County Road 109; southwesterly along said road to the North Fork of Buffalo Creek; southwesterly along said creek to the divide between the Middle Fork and North Fork of Buffalo Creek; westerly along said divide to the divide between Badwater Creek, Deep Creek and Buffalo Creek; southwesterly along said divide to Badwater Creek; southwesterly along said creek to Natrona County Road 101; southwesterly along said road to Natrona County Road 102; southerly along said road to Natrona County Road 103; southeasterly along said road to Natrona County Road 104; southerly along said road to Waltman and U.S. Highway 20-26; westerly along said highway to the town of Moneta.

Area 49. Otter Creek. Beginning at the junction of U.S. Highway 16 and the Bighorn National Forest Boundary approximately nine (9) miles east of the town of Ten Sleep; easterly along said boundary to the Gold Mine Road (U.S.F.S. Road 452); southerly along said road to the Hazelton Road (Big Horn Divide Road-Johnson County Road 3); southerly along said road to the Cherry Creek Hill Stock Drive Road; southwesterly down said road to Lost Creek; northwesterly down said creek to Deep Creek; northwesterly down said creek to the Upper Nowood Road; southwesterly along said road to the Nowater Stock Drive (Bureau of Land ManagementB.L.M. Road 1404); westerly along said road to the Murphy Dome-Mud Creek Road (Bureau of Land ManagementB.L.M. Road 1409); southerly along said road to Wyoming Highway 172 (Black Mountain Road); westerly along said highway to the Big Horn River; northerly along said river to U.S. Highway 16; easterly along said highway to the Bighorn National Forest boundary.

Area 50. Beartooth. All of the area north of the Clark's Fork River and west of Wyoming-Highway 120.

Area 51. Sunlight-Crandall. All of the drainage of Soda Butte Creek outside of Yellowstone-National Park; all of the south drainage of the Clark's Fork River down to and excluding the drainage of Russell Creek. Beginning at Wyoming Highway 212 where it crosses the Wyoming-Montana state line east of Twin Lakes; southwesterly along said highway to Morrison Jeep Trail (U.S.F.S. Road 120); southeasterly along said road to the Clark's Fork River; all of the south drainage of the Clark's Fork River north of and including the Sunlight Creek drainage, but excluding the Elk Creek drainage; northerly up the Yellowstone National Park border to the Wyoming-Montana state line; easterly along said line to Wyoming Highway 212 line east of Twin Lakes.

Area 52. Sunlight. All of the drainage of Sunlight Creek and Russell Creek.

Area 53. <u>Dead Indian Trout Peak</u>. All of the drainages of <u>Elk Creek</u>, the Dead Indian Creek, <u>Jim Creek</u>, <u>Trout Creek and Rattlesnake Creek</u>.

Area 54. Bald Ridge. All of the drainage of Pat O'Hara Creek, Paint Creek, Newmeyer Creek and Dead Indian Gulch west of Wyoming Highway 120. Beginning where Wyoming Highway 212 crosses the Wyoming-Montana state line on the Beartooth Plateau; southwesterly along said highway to the Morrison Jeep Trail (U.S.F.S. Road 120); southeasterly along said road to the Clark's Fork River; westerly along said river to the divide between Dead Indian Creek and Dead Indian Gulch; southerly along said divide to the divide between Dead Indian Creek and Paint Creek; southerly along said divide to the divide between Rattlesnake Creek and Pat O'Hara Creek; southerly and

- easterly along said divide to the divide between Rattlesnake Creek and Trail Creek; southeasterly along said divide to Wyoming Highway 14-16-20; easterly along said highway to the Bighorn River; northerly along said river to the Wyoming-Montana state line; westerly along said line to Wyoming Highway 212 on the Beartooth Plateau.
- **Area 55.** Grinnell. All of the north and west drainage of the North Fork of the Shoshone River down to but excluding the drainage of Sweetwater Creek; all of the south drainage of the North Fork of the Shoshone River down to but excluding the drainage of Elk Fork Creek.
- **Area 56. Wapiti Ridge.** All of the drainage of the North Fork of the Shoshone River below and including the drainage of Sweetwater Creek and above the drainage of Jim Creek; all of the south drainage of the North Fork of the Shoshone River below and including the drainage of Elk Fork Creek; all of the north and west drainage of the South Fork of the Shoshone River below and including the drainage of Ishawooa Creek.
- **Area 58.** Sage Creek. Beginning where Wyoming Highway 120 leaves the town of Cody; southerly along said highway to Meeteetse Rim; westerly along said rim to the divide between the Greybull River and the South Fork of the Shoshone River; westerly along said divide to the west fork of Belknap Creek; northwesterly down said creek to the South Fork of the Shoshone River; northeasterly down said river to the town of Cody.
- **Area 59. Boulder Basin.** All of the south and east drainage of the South Fork of the Shoshone River, west of the west fork and mainstream of Belknap Creek; down to the South Fork of the Shoshone River; all of the north and west drainage of the South Fork of the Shoshone River, above the drainage of Ishawooa Creek.
- **Area 60. Thorofare.** All of the drainage of the Yellowstone River upstream from Yellowstone Lake outside of Yellowstone National Park.
- **Area 61. North Greybull River.** All of the north and west drainage of the Greybull River west of Wyoming Highway 120.
- **Area 62. South Greybull River.** All of the south and east drainage of the Greybull River located west of the mouth of the Wood River; all of the north and west drainage of the Wood River.
- **Area 63. Wood River-Gooseberry Creek.** All of the south and east drainage of the Wood River; all of the south and east drainage of the Greybull River located east of the mouth of the Wood River; all of the drainage of Gooseberry Creek located west of Wyoming Highway 120.
- **Area 64. Owl Creek.** Beginning where the divide between Gooseberry Creek and Grass Creek crosses Wyoming Highway 120; southeasterly along said highway to the Big Horn River; southerly up said river to the Wind River Reservation boundary; westerly, then northerly, then westerly along said boundary to the divide between Owl Creek and the South Fork of the Wood River; northeasterly along said divide to the divide between Cottonwood Creek and Gooseberry Creek; northeasterly along said divide to the divide between Gooseberry Creek and Grass Creek; easterly along said divide to Wyoming Highway 120; in addition, all non-Indian fee title lands in that portion of Hot Springs County within the exterior boundaries of the Wind River Reservation.
- Area 65. McCullough Peaks. All of the area west of the Big Horn River that lies north of U.S. Highway 14 16 20 and east of Wyoming Highway 120.
- **Area 66. Basin.** All of the area west of the Big Horn River; south of U.S. Highway 14-16-20 and U.S. Highway 14, east of Wyoming Highway 120 and north of Broadway Street in the town of Thermopolis.

- **Area 67. Wiggins Fork.** All of the drainage of the Wind River that lies north of U.S. Highway 287 and west of the Wind River Reservation and those areas of the Spence and Moriarity Wildlife Management Area east of the East Fork of the Wind River.
- **Area 68. Warm Springs.** Beginning where U.S. Highway 287 crosses Jakey's Fork Creek; southwesterly up said creek to the Continental Divide; northwesterly along said divide to U.S. Highway 287 at Togwotee Pass; southeasterly along said highway to Jakey's Fork Creek.
- **Area 69. Whiskey Mountain.** Beginning where U.S. Highway 287 crosses the west boundary of the Wind River Reservation; southerly along said boundary to the Continental Divide; northwesterly along said divide to Jakey's Fork Creek; northeasterly down said creek to U.S. Highway 287; southeasterly along said highway to the Wind River Reservation boundary.
- **Area 70. Buffalo Fork.** Beginning where U.S. Highway 26-287 intersects the easternmost Grand Teton National Park boundary; northerly and westerly along said boundary to Pacific Creek; northeasterly up said creek to Gravel Creek; northerly up said creek to the Snake River Trail; northerly along said trail to the south boundary of Yellowstone National Park; easterly along said boundary to the Continental Divide; southerly and easterly along said divide to U.S. Highway 26-287 at Togwotee Pass; westerly along said highway to the east boundary of Grand Teton National Park.
- **Area 71. Pacific Creek.** Beginning where Pacific Creek crosses the Grand Teton National Park boundary; northerly along said boundary to the Targhee National Forest boundary; northerly along said boundary to the southern boundary of Yellowstone National Park; easterly along said boundary to the Snake River Trail at Fox Park; southwesterly along said trail over Big Game Ridge to Gravel Creek; southerly down said creek to Pacific Creek; southerly down said creek to the Grand Teton National Park boundary.
- **Area 72. Berry Creek.** All of the drainages of Berry Creek, Owl Creek and Webb Canyon Creek and that area north of Berry Creek to the Grand Teton National Park boundary.
- **Area 73. Targhee-Alta.** Beginning where Wyoming Highway 22 crosses the Wyoming-Idaho state line; northerly along said line to the southern boundary of Yellowstone National Park; easterly along said boundary to the Caribou-Targhee National Forest boundary; southerly along said boundary to Teton Pass and Wyoming Highway 22; westerly along said highway to the Wyoming-Idaho state line.
- Area 75. Snake River. Beginning at the southern boundary of Grand Teton National Park and the Gros Ventre River at U.S. Highway 26-89-191; northerly along said highway to Ditch Creek; westerly along said creek to the Snake River proper; northerly along the easternmost bank of the main channel of the Snake River to the northernmost channel of Spread Creek; easterly along said creek to U.S. Highway 26-89-191; southwesterly along said highway to U.S.F.S. Road 30310 at the Cunningham Cabin; southerly along said road to the Grand Teton National Park boundary; southerly along said boundary to the southernmost intersection with the Shadow Mountain-Kelly Road (U.S.F.S. Road 30340); southwesterly along said road to the junction of the Teton Science School road; northeasterly along said road one and one-quarter (1-1/4) miles to a marked boundary; easterly one (1) mile to the Grand Teton National Park boundary; southerly along the Grand Teton National Park boundary to the Gros Ventre-Kelly Road; southwesterly along said road to a posted boundary approximately one-half (1/2) mile west of the Gros Ventre Campground; southerly along said boundary to the southern boundary of Grand Teton National Park and the Gros Ventre River; westerly along said boundary to U.S. Highway 26-89-191.
- **Area 77. National Elk Refuge.** Beginning where U.S. Highway 26-89-191 crosses the Gros Ventre River at the northwest corner of the National Elk Refuge boundary; easterly up said boundary to the Bridger-Teton National Forest and National Elk Refuge boundary; southerly along said boundary to the

town of Jackson and the National Elk Refuge boundary; westerly along said boundary to U.S. Highway 26; northerly along said highway to the Gros Ventre River at the northwest corner of the National Elk Refuge.

- **Area 78. Wilson.** Beginning where the Caribou-Targhee National Forest boundary crosses Wyoming Highway 22 at Teton Pass; northerly along said boundary to the Grand Teton National Park boundary; northerly and southerly along said boundary to U.S. Highway 191; southerly along said highway to its junction with Wyoming Highway 22; westerly along said highway to Teton Pass.
- **Area 79. Teton Park.** Beginning where the U.S. Forest Service access road (U.S.F.S. Road 30310) near Cunningham Cabin intersects U.S. Highway 26-89-191; northerly along said highway to the junction of U.S. Highway 89-287 at Moran; northwesterly along said highway to the Grand Teton National Park boundary easterly and southerly along said boundary to the U.S. Forest Service access road (U.S.F.S. Road 30310) near Cunningham Cabin; westerly along said road to U.S. Highway 26-89-191.
- Area 80. Sheep Creek. All of the drainages of Flat Creek, Sheep Creek and Nowlin Creek east of the National Elk Refuge. Beginning where the National Elk Refuge boundary crosses the divide between the Gros Ventre River and Flat Creek east of Kelly; southeasterly along said divide to the divide between Flat Creek and Granite Creek; southwesterly along said divide to the divide between Cache Creek and Flat Creek at Cache Peak; northwesterly along said divide to U.S.F.S. Trail 018; southwesterly along said trail to Cache Creek; northwesterly along said creek to the Bridger-Teton National Forest boundary; northerly along said boundary to the National Elk Refuge boundary; northeasterly along said boundary to the divide between the Gros Ventre River and Flat Creek east of Kelly.
- **Area 81. Spread Creek.** Beginning where the Grand Teton National Park boundary crosses the Gros Ventre River east of the town of Kelly; northerly along said boundary to U.S. Highway 26-287; easterly along said highway to Togwotee Pass and the Continental Divide; southerly along said divide to the Moccasin Basin Road (U.S.F.S. Road 30750); southerly down said road to the North Fork of Fish Creek at Calf Creek; southerly down said creek to Fish Creek; southeasterly down said creek to the Gros Ventre River; westerly down said river to the Grand Teton National Park boundary.
- **Area 82. Crystal Peak.** Beginning where the Gros Ventre River crosses the National Elk Refuge boundary near the town of Kelly; easterly up said river to Kinky Creek; easterly up said creek to the Darwin Ranch Road (U.S.F.S. Road 620); easterly along said road to the divide between the Green River and Gros Ventre River; southwesterly along said divide to the divide between the Green River and Hoback River at Hodges Peak; westerly along the divide between Flat Creek and the Gros Ventre River; northerly along said divide to the National Elk Refuge boundary; northerly along said boundary to the Gros Ventre River.
- **Area 83. Fish Creek.** Beginning where Kinky Creek enters the Gros Ventre River; northerly down said river to Fish Creek; northeasterly up said creek to the North Fork of Fish Creek; northerly up said creek to the Moccasin Basin Road (U.S.F.S. Road 30750) at Calf Creek; northerly up said road to the Continental Divide; southerly along said divide to the Union Pass Road (U.S.F.S. Road 600); southwesterly along said road to the Darwin Ranch Road (U.S.F.S. Road 620); westerly along said road to Kinky Creek; westerly down said creek to the Gros Ventre River.
- Area 84. Lower Hoback. Beginning where U.S. Highway 191 crosses Flat Creek at the north edge of the town of Jackson; due east to the National Elk Refuge boundary; easterly along said boundary to the Bridger-Teton National Forest boundary-and the ridge between Twin Creeks and Cache Creek; southeasterly along said ridge and; southerly along said boundary to Cache Creek; southeasterly up said creek to U.S.F.S. Trail 018; northeasterly along said trail to the divide between Flat Creek and Cache Creek to Pyramid Peak; southerly along the divide between the Gros Ventre River and the Hoback River to Steamboat Peak; southerly and westerly along the divide between Shoal Creek and Dell Creek to the Riling Draw Road;

southerly along said road to the Dell Creek Road; westerly along said road to the Hoback River; westerly down said river to Cliff Creek; southerly up Cliff Creek to the divide between the Greys River and the Hoback River; northwesterly along said divide to the divide between the Greys River and Willow Creek; northerly along said divide to the divide between the Bailey Creek and Willow Creek (Greyback Ridge); northerly along said divide to Dry Wash Draw; westerly down said draw to Baily Creek; northwesterly down said creek to the Snake River; northerly up said river to Wyoming Highway 22; easterly along said highway to U.S. Highway 191; easterly along said highway to Flat Creek at the north edge of the town of Jackson.

**Area 85. Fall Creek.** Beginning where Wyoming Highway 22 crosses the Snake River; southerly and westerly down the Snake River to the Wyoming-Idaho state line; northerly along said line to Wyoming Highway 22; easterly along said highway to the Snake River.

**Area 86. Monument Ridge.** Beginning at the head of Cliff Creek; northerly down said creek to the Hoback River; southerly up said river to the South Fork of the Hoback River; due east to the Hoback Rim and the divide between the Hoback River and the Green River; southwesterly along said divide to the divide between the Greys River and the Hoback River; northerly along said divide to the head of Cliff Creek.

Area 87. Raspberry Ridge. Beginning where U.S. Highway 191 crosses the divide between the Green River and the Hoback River on the Hoback Rim; southwesterly along said divide to a point east of the confluence of the South Fork of the Hoback River and the Hoback River; due west to the Hoback River; northerly down said river to the Dell Creek Road; easterly along said road to the Riling Draw Road; northerly along said road to the divide between Shoal Creek and Dell Creek; northeasterly along said divide to the divide between the Gros Ventre River and the Hoback River at Steamboat Peak; southeasterly along said divide to the divide between the Green River and the Hoback River at Hodges Peak; southerly along said divide to U.S. Highway 191.

Area 88. Greys Feedground. Beginning at the Wyoming-Idaho state line on the Snake River; easterly up said river to the Greys River; easterly up said river to the confluence of the Greys River and Squaw Creek; southwesterly from said confluence to the ridge between the Squaw Creek drainage and the Greys River; southerly up said ridge to the divide between the Greys River and the Salt River; southerly along said divide to the Stewart Sheep Trail; westerly along said trail to the Stewart Creek Road; westerly and southerly along said road to U.S. Highway 89; northerly along said highway to the McCoy Creek Road; westerly and northerly along said road to the Wyoming-Idaho state line; north along said line to the Snake River.

Area 89. Lower Greys River. Beginning at the confluence of Greys River and the Snake River near Alpine; easterly up the Snake River to Bailey Creek; southeasterly up said creek to Dry Wash Draw; easterly up said draw to the divide between Bailey Creek and Willow Creek (Greyback Ridge); southerly along said divide to the divide between Willow Creek and the Greys River; southerly along said divide to the divide between the Greys River and the Hoback River; southerly and easterly along said divide between the Greys River and the Green River; southerly along said divide to the head of Blind Bull Creek; westerly down said creek to Greys River; southerly up said river to Meadow Creek; westerly up said creek to the divide between the Greys River and the Salt River; northerly along said divide to the ridge between the Squaw Creek drainage and the Greys River; northeasterly along said ridge to the confluence of Squaw Creek and the Greys River; westerly down said river to the Snake River.

**Area 90.** Upper Greys River. Beginning at the point where Blind Bull Creek runs into the Greys River; easterly up said creek to the divide between the Greys River and the Green River; southerly and westerly along said divide to the divide between the Greys River and the Smith Fork Creek; northerly along said divide to the divide between the Greys River and Salt River; northerly along said divide to the head of Meadow Creek; easterly down said creek to Greys River; northerly down said river to Blind Bull Creek.

- **Area 91. Salt River.** Beginning at the point where the McCoy Creek Road crosses the Wyoming-Idaho state line; easterly and southerly along said road to U.S. Highway 89; southerly along said highway to the Stewart Creek Road; northerly and easterly along said road to the Stewart Driveway Trail; easterly along said trail to the divide between the Salt River and the Greys River; southerly along said divide to the divide between the Bear River and the Salt River; westerly along said divide to the Wyoming-Idaho state line; north along said line to the McCoy Creek Road.
- Area 92. Piney-Horse Creek. Beginning where the East Green River Road (Sublette County Road 23-110) intersects Wyoming Highway 351; westerly along said highway to the Green River; northerly up said river to Cottonwood Creek; westerly up said creek to the South Cottonwood Creek; westerly up said creek to the South Fork of Cottonwood Creek; westerly up said creek to the divide between the Greys River and the Green River; northerly along said divide to the divide between the Green River and the Hoback River; northwesterly along said divide (Hoback Rim) to U.S. Highway 191; southerly along said highway to the East Green River Road (Sublette County Road 23-110) at Cora Junction; southerly along said road to Wyoming Highway 351.
- **Area 93. Waterdog Lakes.** Beginning where U.S. Highway 191 intersects with Wyoming Highway 352; northwesterly along U.S. Highway 191 to the divide between the Hoback River and the Green River (Hoback Rim); northerly along said divide to the divide between the Green River and the Gros Ventre River at Hodges Peak; northeasterly along said divide to the Darwin Ranch Road (U.S.F.S. Road 620); easterly along said road to the Union Pass Road (U.S.F.S. Road 600); southerly and easterly along said road to Wyoming Highway 352; southerly along said highway to U.S. Highway 191.
- **Area 94. South Piney.** Beginning where LaBarge Creek enters the Green River; westerly up said river to the divide between the Green River and the Greys River; northerly along said divide to the head of the South Fork of South Cottonwood Creek; easterly down said creek to South Cottonwood Creek; easterly down said creek to Cottonwood Creek; easterly down said creek to the Green River; southerly down said river to LaBarge Creek.
- **Area 95. Green River.** Beginning where Wyoming Highway 352 meets the Union Pass Road (U.S.F.S. Road 600); northerly and easterly along said road to the Continental Divide; southerly along said divide to Mt. Helen; westerly to Summit Lake and the divide between the Green River and Pine Creek; northwesterly along said divide to the divide between the Green River and the New Fork River; northerly along said divide to the head of Jim Creek; westerly down said creek to Wyoming Highway 352; northerly up said highway to the Union Pass Road (U.S.F.S. Road 600).
- **Area 96. New Fork.** Beginning where U.S. Highway 191 crosses Pine Creek in the town of Pinedale; westerly along said highway to Wyoming Highway 352; northerly up said highway to Jim Creek; easterly up said creek to the divide between the New Fork River and the Green River; southerly along said divide to the divide between the Green River and Pine Creek; southeasterly along said divide to Summit Lake and Pine Creek; southerly down said creek to U.S. Highway 191.
- **Area 97. Pinedale.** Beginning where the East Green River Road (Sublette County Road 23-110) intersects Wyoming Highway 351; northerly along said highway to Cora Junction and U.S. Highway 191; easterly along said highway to Pine Creek; northerly up said creek to Summit Lake; easterly to Mt. Helen and the Continental Divide; southerly along said divide to the Middle Fork of Boulder Creek; westerly down said creek to Boulder Creek; westerly down said creek to the New Fork River; southerly down said river to Wyoming Highway 351; westerly along said highway to the East Green River Road (Sublette County Road 23-110).
- **Area 98. Boulder.** Beginning where U.S. Highway 28 crosses the Green River; northerly up said river to Wyoming Highway 351; easterly along said highway to the New Fork River; northerly up said river to Boulder Creek; easterly up said creek to the Middle Fork of Boulder Creek; easterly up said creek

to the Continental Divide; southerly along said divide to the Big Sandy River; southerly down said river to the Big Sandy Reservoir Road (Sweetwater County Road 28); westerly along said road to U.S. Highway 191; southerly along said highway to U.S. Highway 28; southwesterly along said highway to the Green River.

- **Area 99. Big Sandy.** Beginning at the junction of Wyoming Highway 28 and U.S. Highway 191; northerly along said highway to the Big Sandy Reservoir Road (Sweetwater County Road 28); easterly along said road to the Big Sandy River at the dam; northerly up said river to the Continental Divide; southeasterly along said divide to Mt. Nystrom; easterly from Mt. Nystrom to Sweetwater Gap and the headwaters of the Sweetwater River; southerly down said river to Wyoming Highway 28; southwesterly along said highway to U.S. Highway 191.
- **Area 100. Steamboat.** Beginning at the junction of Interstate Highway 80 and Wyoming Highway 372; northwesterly along Wyoming Highway 372 to U.S. Highway 28; northeasterly along said highway to the Sweetwater River; easterly down said river to the Three Forks-Atlantic City Road (Bureau-of Land Management B.L.M. Road 2317) at Phelps-Dodge Bridge; easterly along said road to the Wamsutter-Crooks Gap Road (Sweetwater County Road 23); southerly along said road to Interstate Highway 80; westerly along said highway to Wyoming Highway 372.
- **Area 102. West Green River.** Beginning at the junction of Interstate Highway 80 and Wyoming Highway 372; westerly along Interstate Highway 80 to U.S. Highway 30; northwesterly along said highway to the Ham's Fork River; northerly up said river to Commissary Ridge; northerly along said ridge to the head of LaBarge Creek; southeasterly down said creek to the Green River; southerly down said river to U.S. Highway 28; southwesterly along said highway to Wyoming Highway 372; southerly along said highway to Interstate Highway 80.
- **Area 103. Raymond Mountain.** Beginning where the Bear River crosses the Wyoming-Idaho state line; northerly along said line to the divide between the Salt River and Bear River; easterly along said divide to the divide between the Salt River and Smiths Fork; northeasterly along said divide to the head of Smiths Fork Creek; southerly down said creek to the Bear River at the town of Cokeville; northwesterly down said river to the Wyoming-Idaho state line.
- **Area 104. Lincoln.** Beginning where U.S. Highway 30 crosses the Ham's Fork River; westerly along said highway to Sage Junction and Wyoming Highway 89; southwesterly along said highway to the Wyoming-Utah state line; northerly along said line to the Wyoming-Idaho state line; northerly along said line to the Bear River; southeasterly up said river to the town of Cokeville and Smith's Fork Creek; northerly up said creek to the divide between Smith's Fork and Greys River; southeasterly along said divide to Commissary Ridge; southerly along said ridge to the head of Ham's Fork River; southerly down said river to U.S. Highway 30.
- **Area 105. Carter Lease.** Beginning where Interstate Highway 80 crosses the Wyoming-Utah state line; northerly along said line to Wyoming Highway 89 west of Sage Junction; easterly along said highway to U.S. Highway 30; easterly then southerly along said highway to Interstate Highway 80; westerly along said highway to the Wyoming-Utah state line.
- **Area 106. Uinta.** Beginning where Interstate Highway 80 crosses the Wyoming-Utah state line; easterly along said highway to Wyoming Highway 414; southerly along said highway to Wyoming Highway 410 at the town of Mountain View; southerly along said highway to the Stateline Dam Road (U.S.F.S. Road 072, Uinta County Road 283); southerly along said road to the Wyoming-Utah state line; west then north along said line to Interstate Highway 80.
- **Area 107. Hickey Mountain.** Beginning where the Flaming Gorge Reservoir crosses the Wyoming-Utah state line; west along said line to the Stateline Dam Road (U.S.F.S. Road 072, Uinta County Road 283); northerly along said road to Wyoming Highway 410; northerly along said highway to

Interstate Highway 80; easterly along said highway to the Green River; southerly down said river to Flaming Gorge Reservoir; southerly along the east shore of said reservoir to the Wyoming-Utah state line.

Area 108. South Rawlins. Beginning where Wyoming Highway 71 crosses Interstate Highway 80 at the city of Rawlins; southerly along said highway to the Sage Creek Road (Carbon County Road 401); southerly along said road to the McCarty Canyon Road (Carbon County Road 503); southwesterly along said road to the Miller Hill Road (Bureau of Land Management B.L.M. Road 3328); northwesterly along said road to the Muddy Creek Road (Bureau of Land Management B.L.M. Road 3306); westerly along said road to Muddy Creek; westerly down said creek to Wyoming Highway 789; northerly along said highway to Interstate Highway 80; easterly along said highway to Wyoming Highway 71.

Area 110. Upper Platte River. Beginning where Wyoming Highway 130 crosses the Laramie River-North Platte River Divide; southerly along said divide to Douglas Creek; southerly down said creek to U.S.F.S. Road 543 at Keystone; southerly along said road to U.S.F.S. Road 512; southeasterly along said road to Wyoming Highway 230; southwesterly along said highway to the Wyoming-Colorado state line; westerly along said line to Wyoming Highway 230; northwesterly along said highway to Wyoming Highway 130; easterly along said highway to the divide between the Laramie River and the North Platte River.

**Area 111. Seminoe.** Beginning at the junction of U.S. Highway 287 and Interstate Highway 80 at the city of Rawlins; northerly along said highway to the South Ferris Road (Carbon County Road 100); easterly along said road to the Buzzard Road (Carbon County Road 497-Natrona County Road 410); northerly along said road to Wyoming Highway 220; northeasterly along said highway to the Kortes Road (Natrona County Road 407); southerly along said road to the North Platte River; southerly up said river to Interstate Highway 80; westerly along said Interstate to U.S. Highway 287.

Area 113. Rochelle Hills. Beginning at the junction of Wyoming Highway 59 and Wyoming Highway 450; easterly along Wyoming Highway 450 to the Lynch Road (Weston County Road 7A); southerly along said road to the Weston-Converse County line and the Clareton Road (Converse County Road 39); southerly along said road to the Dull Center Road (Converse County Road 38); easterly along said road to the Converse-Niobrara County line and the North Lance Creek Road (Niobrara County Road 14); easterly and southerly along said road to the Slagle Road (Niobrara County Road 4); southerly along said road to the Cow Creek Road (Niobrara County Road 3); westerly along said road to the Converse-Niobrara County line and the K-Field Road (Niobrara County Road 50); southerly along said road to the Converse-Niobrara County line and the Walker Creek Road (Converse County Road 43); westerly along said road to Dry Creek; westerly up said creek to the Iberlin Ranch Road; northerly along said road to the Thunder Basin National Grassland boundary and U.S.F.S. Road 958C; northwesterly along said road to the East Bill Road (U.S.F.S. Road 958); westerly along said road to the Dull Center Road (Converse County Road 38); westerly along said road to Wyoming Highway 59; northerly along said highway to the junction of Wyoming Highway 59 and Wyoming Highway 450.

**Area 114. Kyle.** Beginning in the city of Laramie at the junction of Interstate Highway 80 and U.S. Highway 30-287; westerly along Interstate Highway 80 to Wyoming Highway 72; northerly along said highway to U.S. Highway 30-287; southeasterly along said highway to Interstate Highway 80.

Area 116. North Black Hills. Beginning where the Montana-Wyoming state line crosses the Rocky Point Road (Crook County Road 145); easterly along said line to where the Montana, Wyoming, and South Dakota state lines meet; southerly along the Wyoming-South Dakota state line to Interstate Highway 90; westerly along said Interstate to Wyoming Highway 116 at the town of Sundance; southwesterly along said highway to U.S. Highway 16 at the town of Upton; northerly and westerly along said highway to Interstate Highway 90; westerly along said Interstate to the D-Road (Crook County Road 68); northerly along said road to the Rocky Point Road in Campbell County (Campbell County Road 85); northerly along said road to the Wyoming-Montana state line.

Area 117. South Black Hills. Beginning where Interstate Highway 90 crosses the Wyoming-South Dakota state line; southerly along said line to the Black Hills National Forest boundary; westerly along said boundary to the Sand Creek Road (U.S.F.S. Road 863) at the boundary marker and one-quarter (1/4) mile south of Ranch A; southerly along said road to the Moskee Road; southeasterly along said road to Moskee and the Deer Creek Road (U.S.F.S. Road 807); southeasterly along said road to the Wyoming-South Dakota state line; southerly along said line to the Dewey Road (Weston County Road 2); northwesterly along said road to U.S. Highway 85; northerly along said highway to U.S. Highway 16; northwesterly along said highway to the town of Upton and Wyoming Highway 116; northeasterly along said highway to Interstate Highway 90; easterly along said Interstate Highway to the Wyoming-South Dakota state line.

**Area 118. Shamrock Hills.** Beginning at the junction of U.S. Highway 287 and Interstate Highway 80 at the city of Rawlins; westerly along said Interstate to the Wamsutter-Crooks Gap Road (Sweetwater County Road 23); northerly along said road to the Bairoil Road (Sweetwater County Road 22); easterly along said road to Wyoming Highway 73; easterly along said highway to U.S. Highway 287; southerly along said highway to Interstate Highway 80.

Area 120. Buffalo Creek. Beginning at the intersection of Interstate Highway 25 and U.S. Highway 20-26 in the city of Casper; westerly along U.S. Highway 20-26 to Natrona County road 104 at Waltman; northerly along said road to Natrona County Road 103; northwesterly along said road to Natrona County Road 102; northerly along said road to Natrona County Road 101; northeasterly along said road to Badwater Creek; northeasterly along said creek to the divide between Badwater Creek, Deep Creek and Buffalo Creek; northeasterly along said divide to the divide between the Middle Fork and North Fork of Buffalo Creek; easterly along said divide to the North Fork of Buffalo Creek; northeasterly along said creek to Natrona County Road 109; northeasterly along said road to Washakie County road 6215; northeasterly along said road to the 33-Mile Road (Natrona County Road 110) at Kidd Flat; southeasterly along said road to Natrona County Road 113; easterly along said road to Natrona County Road 114; northeasterly along said road to Natrona County Road 115; easterly along said road to Wyoming Highway 387; easterly along said highway to Wyoming Highway 259 in the town of Midwest; southerly along said highway to Interstate 25; southerly along said highway to U.S. Highway 20-26 in the city of Casper.

Area 121. Trout Creek-Rattlesnake Mountain. All of the drainage of Jim Creek, Trout Creek and Rattlesnake Creek north of the North Fork of the Shoshone River; all of the drainage of Cottonwood-Creek, Dry Creek and Trail Creek west of Wyoming Highway 120.

**Area 122. Pine Ridge.** Beginning at the intersection of Interstate Highway 25 and Wyoming Highway 259; northerly along Wyoming Highway 259 to U.S. Highway 387 at the town of Midwest; northeasterly along U.S. Highway 387 to the Ross Road (County Road 31 in Converse County); southeasterly along said road to Wyoming Highway 95; southwesterly along said highway to the North Platte River at the town of Glenrock; westerly up said river to Interstate Highway 25 in the city of Casper; northerly along said highway to Wyoming Highway 259.

**Area 123. Black Thunder.** Beginning where Wyoming Highway 59 crosses the Belle Fourche River; northeasterly down said river to the mouth of Raven Creek; southeasterly up said creek to the Raven Creek Road; southerly along said road to Wyoming Highway 116; southerly along said highway to Wyoming Highway 450; westerly along said highway to Wyoming Highway 59; northerly along said highway to the Belle Fourche River.

**Area 124. Powder Rim.** Beginning at the junction of Wyoming Highway 789 and the Wyoming-Colorado state line; westerly along said line to Wyoming Highway 430; northerly along said highway to Interstate Highway 80; easterly along said highway to Wyoming Highway 789; southerly along said highway to the Wyoming-Colorado state line.

**Area 125. Elk Mountain.** Beginning at the junction of Interstate Highway 80 and U.S. Highway 30 at the Saratoga interchange; northeasterly along U.S. Highway 30 to Wyoming Highway 72 at the Hanna interchange; southeasterly along Wyoming Highway 72 to the Pass Creek Road (Carbon County Road 404) west of the town of Elk Mountain; southerly and westerly along said road to Wyoming Highway 130; northerly along said highway to Interstate Highway 80.

**Area 126.** Lost Springs (non-herd unit). All of Converse, Weston and Niobrara Counties, excluding lands within other described and numbered elk hunt areas.

**Area 127. Crowheart Butte.** All non-Indian owned fee title lands within the exterior boundaries of the Wind River Reservation, and all lands within the Bureau of Reclamation's Riverton and Boysen Unit boundaries, and those lands within Boysen State Park south of Cottonwood Creek, west of Boysen Reservoir, and south of U.S. Highway 20-26; excluding those areas of the Spence and Moriarity Wildlife Management Area that lie east of the East Fork of the Wind River, and excluding those lands within Hot Springs County.

Area 128. Muskrat. Beginning where U.S. Highway 20-26 crosses the east boundary of the Wind River Reservation; easterly along said highway to the town of Waltman and the Gas Hills Road (Natrona County Road 212); southwesterly along said road to the Dry Creek Road (Natrona County Road 321); southeasterly along said road to Wyoming Highway 220; southwesterly along said highway to U.S. Highway 287; westerly along said highway to Wyoming Highway 135; northerly along said highway to the south boundary of the Wind River Reservation; easterly and northerly along said boundary to U.S. Highway 20-26.

**Area 129. Non-Herd Unit.** All of Campbell, Crook, Johnson, Natrona, and Sheridan Counties, excluding lands within other described and numbered elk hunt areas.

**Area 130. Bolten Rim.** Beginning where Wyoming Highway 71 crosses Interstate Highway 80 at the city of Rawlins; easterly along said Interstate to the North Platte River; southerly up said river to Sage Creek; southwesterly up said creek to the Sage Creek Road (Carbon County Road 401); northerly along said road to Wyoming Highway 71; northerly along said highway to Interstate Highway 80.

Section 10. Savings Clause. If any provision of this regulation shall be held to be illegal or unconstitutional, such a ruling shall not affect other provisions of this regulation which can be given effect without the illegal or unconstitutional provision; and, to this end, the provisions of this regulation shall be severable.

TOTAL TO COMMENTE TO COMMENTE COMMENTS
Bv:
Mike Healy Richard Klouda, President
winc ficaly action a sibuua, i icsidelli

WYOMING GAME AND FISH COMMISSION

Dated: April 25, 201322, 2014

### WYOMING GAME AND FISH COMMISSION

#### **CHAPTER 8**

#### MOOSE HUNTING SEASONS

Section 1. Authority. This regulation is promulgated by authority of W.S. §23-1-302, §23-1-703 and §23-2-104.

## Section 2. Regular Hunting Seasons.

Hunt areas, season dates and limitations.

Hunt		Dates of Seasons				
Area	Type	Opens	Closes	Quota	License	Limitations
1	1	Oct. 1	Oct. 31	15	Limited quota	Any moose, except cow moose with calf at side
1	4	Oct. 1	Oct. 31	10	Limited quota	Antlerless moose, except cow moose with calf at side
2	1	Oct. 1	Nov. 20	5	Limited quota	Antiered moose
3	_1	Sep. 20	Oct. 31	10	Limited quota	Antlered moose
4	1	Sep. 20	Oct. 31	10	Limited quota	Antlered moose
4	4	Sep. 20	Oct. 31	5	Limited quota	Antierless moose except cow moose with calf at side
5	1	Oct. I	Oct. 31	30	Limited quota	Antlered moose
5	4	Oct. I	Oct. 31	15	Limited quota	Antleriess moose, except cow moose with calf at side
6	1	Oct. 1	Nov. 20	5	Limited quota	Antiered moose
7						CLOSED
8				= -	10 min 10	CLOSED
9	1	Oct. 1	Oct. 31	5	Limited quota	Antiered moose
10	1	Sep. 15	Oct. 31	15	Limited quota	Antlered moose
11	1	Sep. 10	Nov. 10	5	Limited quota	Antlered moose
14						CLOSED
15			Deline			CLOSED
16, 37	1	Sep. 15	Nov. 15	5	Limited quota	Antlered moose
17, 28	1	Sep. 15	Oct. 31	5	Limited quota	Antlered moose
18	1	Oct. 1	Oct. 31	5	Limited quota	Antiered moose
19						CLOSED
20	1	Sep. 15	Oct. 31	15	Limited quota	Antlered moose
21	1	Sep. 15	Oct. 31	5	Limited quota	Antlered moose
22	1	Oct. I	Oct. 31	15	Limited quota	Antlered moose
23	1	Sep. 15	Oct. 31	25	Limited quota	Antiered moose
24	1	Sep. 15	Oct. 31	25	Limited quota	Antlered moose
24	4	Sep. 15	Oct. 31	5	Limited quota	Antierless moose, except cow moose with calf at side
25	1	Oct. 1	Oct. 31	45	Limited quota	Antiered moose
25	4	Oct. 1	Oct. 31	15	Limited quota	Antlerless moose, except cow moose with calf at side
26	1	Oct. 1	Oct. 31	50 _	Limited quota	Antiered moose
27	1	Oct. 1	Nov. 20	15	Limited quota	Antlered moose

Hunt		Dates of Seasons		(Intern		ROTTO TE LE LIVE ET LE LE
Area	Type	Opens	Closes	Quota	License	Limitations
30	1	Oct. 1	Oct. 31	5	Limited quota	Antlered moose
30	1	Nov. 1	Nov. 20		· F .	Unused Area 30 Type 1 licenses also valid in Area 2
32						CLOSED
33, 36, 40	1	Oct. 1	Oct. 31	5	Limited quota	Antlered moose in Areas 36 and 40, valid for any moose except cow moose with calf at side in Area 33
34	1	Oct. 1	Oct. 31	10	Limited quota	Any moose except cow moose with calf at side
34	4	Oct. 1	Oct. 31	20	Limited quota	Antlerless moose, except cow moose with calf at side
35	1	Oct. 1	Nov. 20	5	Limited quota	Antlered moose
38, 41	1	Oct. 1	Nov. 14	20	Limited quota	Any moose, except cow moose with calf at side
38, 41	4	Oct. 1	Nov. 14	25	Limited quota	Antlerless moose, except cow moose with calf at side
42	1	Oct. 1	Oct. 31	5	Limited quota	Any moose, except cow moose with calf at side
44						CLOSED

Please see Important Hunting Information Section of the Moose Regulation brochure regarding Chronic Wasting Disease.

Section 3. Special Archery Seasons. Hunt Areas listed in this Section shall have special archery hunting seasons during the dates specified in this Section. Archers shall possess a limited quota moose license in addition to an archery license in order to hunt moose during any special archery season. Archers shall only hunt in the Hunt Area(s) and for the sex of moose set forth by the limitations of their license as specified in Section 2 of this Chapter.

	Dates of Seasons		
Hunt Area(s)	Opens	Closes	Limitations
1, 34, 42	Sep. 15	Sep. 30	Refer to Section 2 of this Chapter
2, 5, 6, 9, 18, 22, 25-27, 30, 33, 35, 36, 38, 40, 41	Sep. 1	Sep. 30	Refer to Section 2 of this Chapter
3, 4	Sep. 1	Sep. 19	Refer to Section 2 of this Chapter
11	Sep. 1	Sep. 9	Refer to Section 2 of this Chapter
10, 16, 17, 20, 21, 23, 24, 28, 37	Sep. 1	Sep. 14	Refer to Section 2 of this Chapter

Section 4. Hunt Area Descriptions.

Area and Number.

Area 1. Goose Creek. Beginning where Interstate Highway 90 crosses the Wyoming-Montana state line; southeasterly along said highway to Piney Creek; northwesterly up said creek to South Piney Creek; southwesterly up said creek to the divide along the Big Horn Mountain range; northwesterly along said divide to the Wyoming-Montana state line; easterly along said line to Interstate Highway 90.

Area 2. Lander Area. Beginning where U.S. Highway 287 intersects the south boundary of the Wind River Reservation; easterly along said boundary to Wyoming Highway 135 (Sand Draw Road); southerly along said highway to U.S. Highway 287; easterly along said highway to the Bison Basin Road (B.L.M. Road 3221); southerly along said road to the Cyclone Ridge Road (B.L.M. Road 3216); westerly

along said road to the Red Creek Road (B.L.M. Road 3219); northwesterly along said road to the Sand Creek Road; westerly along said road to the Continental Divide Road north of Continental Peak; westerly along said road to the Oregon Buttes Road; northerly along said road to Wyoming Highway 28; northeasterly along said highway to Willow Creek; northwesterly up said creek to the divide between the Sweetwater River and the Wind River at Granite Peak; northwesterly along said divide to the Continental Divide; northwesterly along said divide to the Wind River Reservation boundary; easterly along said boundary to U.S. Highway 287.

- Area 3. Pinedale-Sandy. Beginning where Pine Creek crosses the Bridger-Teton National Forest boundary below Fremont Lake; northerly up said creek to Summit Lake; easterly to Mt. Helen and the Continental Divide; southerly along said divide to the head of the Big Sandy River; southwesterly down said river to the Bridger-Teton National Forest boundary; northerly along said boundary to Pine Creek.
- Area 4. Pinedale-Off National Forest. Beginning where the Big Sandy River crosses the Bridger-Teton National Forest boundary; southwesterly down said river to the Erramouspe Ranch Road; westerly along said road to U.S. Highway 191; northerly along said highway to Wyoming Highway 351; westerly along said highway to the East Green River Road (Sublette County Road 23-110); northerly along said road to U.S. Highway 191; northwesterly along said highway to the Green River; northeasterly up said river to Jim Creek; easterly up said creek to the Bridger-Teton National Forest boundary; southeasterly along said boundary to the Big Sandy River.
- Area 5. Upper Green River. Beginning where U.S. Highway 191 crosses the Green River at Warren Bridge; northwesterly along said highway to the divide between the Hoback River and the Green River (Hoback Rim); northerly along said divide to the divide between the Green River and the Gro Ventre River at Hodges Peak; northeasterly along said divide to the Darwin Ranch Road (U.S.F.S. Road 620); easterly along said road to the Union Pass Road (U.S.F.S. Road 600); northeasterly along said road to the Continental Divide; southerly along said divide to Mt. Helen; west to Summit Lake and Pine Creek; southerly down said creek to the Bridger-Teton National Forest boundary; northwesterly along said boundary to Jim Creek; westerly down said creek to the Green River; southerly down said river to U.S. Highway 191.
- Area 6. Wind River. All of the drainage of the Wind River west of the west boundary of the Wind River Reservation and those areas of the Spence and Moriarity Wildlife Management Area east of the East Fork of the Wind River.
- Area 7. Buffalo River. Beginning at the confluence of the South Fork and the North Fork of the Buffalo River; northerly up the North Fork to the Trail Creek Trail; northerly along said trail to Pacific Creek; easterly along said creek to the Continental Divide; easterly and southerly along said divide to the Teton Wilderness boundary and the divide between Blackrock Creek and the South Fork of the Buffalo River; westerly along said divide to Togwotee Lodge; northerly along the South Fork of the Buffalo River-Togwotee Lodge Trail to the South Fork of the Buffalo River; westerly down said river to the North Fork of the Buffalo River.
- Area 8. Thorofare-Yellowstone. All of the drainages of Mountain Creek, the Thorofare River and the Yellowstone River upstream from the Yellowstone National Park boundary.
- Area 9. Greybull-Owl Creek. Beginning where Wyoming Highway 120 crosses the divide between Dry Creek and the Greybull River drainage (Meeteetse Rim); southeasterly along said highway to the Bighorn River; southerly up said river to the Wind River Reservation boundary; westerly along said boundary to the divide between the Wood River and the Wind River; northwesterly along said divide to the divide between the Greybull River and the Wind River; northwesterly along said divide to the divide between the Greybull River and the South Fork of the Shoshone River; northeasterly along said divide to the divide between Meeteetse Creek and Sage Creek; easterly along said divide to the divide between Dry Creek and the Greybull River; easterly along said divide to Wyoming Highway 120; in addition, all non-

Indian fee title lands in that portion of Hot Springs County within the exterior boundaries of the Wind River Reservation.

Area 10. South Hoback. Beginning at the confluence of the Hoback and Snake rivers; southeasterly up the Hoback River to the South Fork of the Hoback River; east to Hoback Rim and the divide between the Green River and Hoback River; southwesterly along said divide to the divide between the Greys River and the Hoback River; northerly along said divide to the divide between the Greys River and Willow Creek; northerly along said divide to the divide between Bailey Creek and Willow Creek; northerly along said divide to Drywash Draw; westerly down said draw to Bailey Creek; northwesterly down said creek to the Snake River; northerly up said river to the confluence of the Hoback and Snake rivers.

Area 11. Absaroka. All of the drainage of the Clark's Fork River west of Wyoming Highway 120; all of the drainage of the Shoshone River west of Wyoming Highway 120 and outside of Yellowstone National Park; the Dry Creek drainages west of Wyoming Highway 120; and the drainage of Soda Butte Creek outside of Yellowstone National Park.

Area 14. Fox Park. Beginning at the head of the Pacific Creek at the Continental Divide; westerly down Pacific Creek to the Whetstone Creek-Wildcat Peak Trail (#3034); northerly and westerly along said trail to Wildcat Ridge and the West Pilgrim Creek Trail; northerly along said trail to Brown Meadows and the Arizona Creek-Sheffield Creek Trail (#3026); northerly along said trail to Huckleberry Ridge and the divide between Sheffield Creek and Rodent Creek; northerly along said divide to the Yellowstone National Park boundary; easterly along said boundary to the Continental Divide; southerly along said divide to the head of Pacific Creek.

Area 15. Glade Creek-Pilgrim Creek. Beginning where Pacific Creek crosses the Grand Teton National Park boundary; northerly and westerly along said boundary to the Targhee National Forest boundary; northerly along said boundary to the Yellowstone National Park boundary; easterly along said boundary to Huckleberry Ridge; southerly along said ridge to the Sheffield Creek-Arizona Creek Trail (#3026); southerly along said trail to Brown Meadows and the West Pilgrim Creek Trail; southerly along said trail to Wildcat Ridge and the Wildcat Peak-Whetstone Creek Trail (#3034); southerly and easterly along said trail to Pacific Creek; southwesterly down said creek to the Grand Teton National Park boundary.

Area 16. Alta. Beginning at the intersection of Wyoming Highway 22 and the Wyoming-Idaho state line; northerly along said line to the South Fork of Badger Creek; easterly up said creek to the Caribou-Targhee National Forest-Grand Teton National Park boundary; southerly along said boundary to the Targhee/Bridger-Teton interforest boundary; southerly along said boundary to Wyoming Highway 22; westerly along said highway to the Wyoming-Idaho state line.

Area 17. Lower Gros Ventre-Spread Creek. Beginning where the Gros Ventre River crosses the Grand Teton National Park boundary; northerly along said boundary to U.S. Highway 26-287; easterly along said highway to Togwotee Lodge and the divide between the Buffalo River and Blackrock Creek; easterly along said divide and the Teton Wilderness boundary to the Continental Divide; southerly along said divide to the Moccasin Basin Road (U.S.F.S. Road 30750); southerly along said road to the North Fork of Fish Creek at Calf Creek; southerly down said creek to Fish Creek; westerly down said creek to the Gros Ventre River; westerly down said river to the Grand Teton National Park boundary.

Area 18. Fish Creek. Beginning at the confluence of the Gros Ventre River and Fish Creek; northeasterly up said creek to North Fork of Fish Creek; northerly up said creek to the Moccasin Basin Road (U.S.F.S. Road 30750) at Calf Creek; northerly up said road to the Continental Divide; southeasterly along said divide to the Union Pass Road (U.S.F.S. Road 600); southwesterly along said road to the Darwin Ranch Road (U.S.F.S. Road 620); westerly along said road to Kinky Creek; northwesterly down said creek to the Gros Ventre River; northwesterly down said river to Fish Creek.

- Area 19. Wilson. Beginning at the junction of Wyoming Highway 22 and Wyoming Highway 390 west of the Snake River; northerly along Wyoming Highway 390 to the Grand Teton National Park boundary; northerly, easterly and southerly along said boundary to U.S. Highway 191; southerly along said highway to Wyoming Highway 22; westerly along said highway to Wyoming Highway 390.
- Area 20. Fall Creek-Targhee. Beginning at the junction of Wyoming Highway 22 and Wyoming Highway 390 west of the Snake River; easterly along Wyoming Highway 22 to the Snake River; southerly and westerly down said river to the Wyoming-Idaho state line; northerly along said line to Wyoming Highway 22; easterly along said highway to the Caribou-Targhee/Bridger-Teton interforest boundary at Teton Pass; northerly along said boundary to the Grand Teton National Park boundary; northeasterly along said boundary to Wyoming Highway 390; southerly along said highway to Wyoming Highway 22.
- Area 21. North Hoback. Beginning where U.S. Highway 191 crosses Flat Creek at the north edge of the town of Jackson; due east to the National Elk Refuge boundary; easterly and northerly along said boundary to Flat Creek; easterly and southerly up Flat Creek to Cache Peak; southeasterly along the divide between Flat Creek and Granite Creek to Pyramid Peak; southeasterly along the divide between the Gros Ventre River and the Hoback River to Steamboat Peak; southerly and westerly along the divide between Shoal Creek and Dell Creek to the Riling Draw Road; southerly along said road to the Dell Creek Road; westerly along said road to the Hoback River; westerly down said river to the Snake River; northerly up said river to Wyoming Highway 22; easterly along said highway to U.S. Highway 191; easterly and northerly along said highway to Flat Creek at the north edge of the town of Jackson.
- Area 22. Raspberry Ridge. Beginning where U.S. Highway 191 crosses the divide between the Green River and the Hoback River on Hoback Rim; southwesterly along said divide to a point east of the confluence of the South Fork of the Hoback River and the Hoback River; due west to the Hoback River; northerly along said river to the Dell Creek Road; easterly along said road to the Riling Draw Road; northerly along said road to the divide between Shoal Creek and Dell Creek; easterly and northerly along said divide to the divide between the Gros Ventre River and the Hoback River at Steamboat Peak; southeasterly along the divide between the Gros Ventre River and the Hoback River to the divide between the Green River and the Hoback River at Hodges Peak; southerly along the divide between the Green River and the Hoback River to U.S. Highway 191.
- Area 23. Greys River-Salt River. Beginning at the confluence of the Greys River and the Snake River; easterly up the Snake River to Bailey Creek; southerly up said creek to Dry Wash Draw; easterly up said draw to Greyback Ridge; southerly along said ridge to the divide between the Little Grays River and the Hoback River; southerly and easterly along said divide to the divide between the Greys River and the Green River; southerly, westerly, and northerly along said divide to the divide between the Greys River and the Smiths Fork River; northerly and westerly along said divide to the divide between the Bear River and the Salt River; westerly along said divide to the Wyoming-Idaho state line; northerly along said line to the Snake River; easterly up said river to the Greys River.
- Area 24. Big Piney-On National Forest. Beginning at Deadman Peak and the divide between the Green River and the Hoback River; northeasterly along said divide to the Bridger-Teton National Forest boundary; southerly along said boundary to LaBarge Creek Road (U.S.F.S. Road 10-138); northwesterly along said road to the Smiths Fork Road (U.S.F.S. Road 10-072); northerly along said road to the divide between the Green River and the Greys River; northerly along said divide to Deadman Peak.
- Area 25. Big Piney-Off National Forest. Beginning where U.S. Highway 191 crosses the divide between the Green River and the Hoback River (Hoback Rim); southeasterly along said highway to the East Green River Road (Sublette County Road 23-110) at Cora Junction; southerly along said road to Wyoming Highway 351; easterly along said highway to the Burma Road (B.L.M. Road 5406); southerly along said road to the Yellow Point Road (B.L.M. Road 5409); westerly along said road to Colorado Point

and the CCC Road (B.L.M. Road 5402); southerly along said road to the Fontenelle Reservoir Dam Road; westerly along said road to the Fontenelle Reservoir Dam (Lincoln County Road 313) on the Green River; northerly up said river to LaBarge Creek; westerly up said creek to U.S. Highway 189; northerly along said highway to the LaBarge Creek Road (Lincoln County Road 315) northwesterly along said road to the forest boundary; northerly up said boundary to the divide between the Green River and the Hoback River; northeasterly along said divide to U.S. Highway 191.

Area 26. Lincoln. Beginning at the town of Kemmerer and U.S. Highway 30; westerly along said highway to Wyoming Highway 89 at Sage Junction; southwesterly along said highway to the Wyoming-Utah state line; northerly along said line to the Wyoming-Idaho state line; northerly along said line to the divide between the Salt River and the Bear River; easterly along said divide to the divide between the Greys River and the Smiths Fork; northeasterly along said divide to the divide between the Greys River and LaBarge Creek; southeasterly along said divide to the LaBarge Creek Road (U.S.F.S. Road 10-138 and Lincoln County Road 315); southeasterly along said road to U.S. Highway 189; southerly along said highway to LaBarge Creek; easterly down said creek to the Green River; southeasterly down said river to the Fontenelle Reservoir Dam Road (Lincoln County Road 313); westerly along said road to Wyoming Highway 189; southwesterly along said road to the town of Kemmerer.

Area 27. Uinta. Beginning where Interstate Highway 80 crosses the Wyoming-Utah state line; easterly along said highway to Wyoming Highway 410; southerly along said highway to the Stateline Dam Road (U.S.F.S. Road 072); southerly along said road to the Wyoming-Utah state line; west then north along said line to Interstate Highway 80.

Area 28. Crystal Creek-Flat Creek. Beginning where the Gros Ventre River crosses the Bridger-Teton National Forest boundary; easterly and southerly up said river to Kinky Creek; southeasterly up said creek to the Darwin Ranch Road (U.S.F.S. Road 620); easterly along said road to the divide between the Green River and the Gros Ventre River; southwesterly along said divide to the divide between the Green River and the Hoback River at Hodges Peak; westerly along said divide to the divide between the Granite Creek-Cache Creek-Flat Creek and the head of Flat Creek; northwesterly down Flat Creek to the Bridger-Teton National Forest boundary; northerly along said boundary to the Gros Ventre River.

Area 30. Sweetwater. Beginning where Wyoming Highway 28 crosses Willow Creek; southwesterly along said highway to U.S. Highway 191; northerly along said highway to the Big Sandy Reservoir Road (Sweetwater County Road 28); easterly along said road to the Big Sandy River at the dam; northerly up said river to the Continental Divide; southeasterly along said divide to Mt. Nystrom and the divide between the Sweetwater River and the Wind River; southeasterly along said divide to Granite Peak and the headwaters of Willow Creek; southeasterly down said creek to Wyoming Highway 28.

Area 32. Enos Lake. Beginning where Pacific Creek crosses the Grand Teton National Park boundary; easterly and northerly up said creek to Trail Creek and the Trail Creek trail; southerly along said trail to the North Fork of the Buffalo River; southerly down said river to the South Fork of the Buffalo River; easterly up the South Fork to the South Fork of the Buffalo-Togwotee Lodge Trail; southerly along said trail to Togwotee Lodge and U.S. Highway 26-287; westerly along said highway to the Grand Teton National Park boundary; westerly and northerly along said boundary to Pacific Creek.

Area 33. Lower Green River. Beginning at the junction of Interstate Highway 80 and Wyoming Highway 372; northwesterly along Wyoming Highway 372 to Lincoln County Road 316 at the Fontenelle Junction; northerly along said road to the Fontenelle Reservoir Dam Road (Lincoln County Road 313); easterly along said road to the County Line Road (Sweetwater County Road 52); southerly along said road to the Lower Farson Cutoff Road (Sweetwater County Road 8); easterly along said road to Wyoming Highway 28; easterly along said highway to the continuation of the Lower Farson Cutoff Road (Sweetwater County Road 8); southerly along said road to the Blue Rim Road (Sweetwater County Road 5); southerly along said road to Interstate Highway 80; westerly along said highway to Wyoming Highway 372.

- Area 34. Hunter Mesa. Beginning at the junction of Piney Creek and Interstate Highway 90; southerly along said highway to Interstate Highway 25; southerly along said highway to the North Fork of the Powder River; northwesterly up said river to Pass Creek; westerly up said creek to the Hazelton Road (Johnson County Road 3); northerly along said road to the Gold Mine Road (U.S.F.S. Road 452); northerly along said road to the Canyon Creek Road (U.S.F.S. Road 25); northerly along said road to U.S. Highway 16; easterly along said highway to the divide along the Big Horn Mountain range at Powder River Pass; northerly along said divide to South Piney Creek; northeasterly down said creek to Piney Creek; southeasterly down said creek to Interstate Highway 90.
- Area 35. Henry's Fork. Beginning where Interstate Highway 80 crosses the Green River; southerly along the east bank of said river to Flaming Gorge Reservoir; southerly along the east shore of said reservoir to the Wyoming-Utah state line; westerly along said line to the Stateline Dam Road (U.S.F.S. Road 072); northerly along said road to Wyoming Highway 410; northerly along said highway to Interstate Highway 80; easterly along said highway to the Green River.
- Area 36. Bear River Divide. Beginning where Interstate Highway 80 crosses the Wyoming-Utah state line; northerly along said line to Wyoming Highway 89 west of Sage Junction; easterly along said highway to U.S. Highway 189; southerly along said highway to Interstate Highway 80; westerly along said highway to the Wyoming-Utah state line.
- Area 37. Grassy Lake. Beginning where the South Fork of Badger Creek crosses the Wyoming-Idaho state line; northerly along said line to the south boundary of Yellowstone National Park; easterly along said boundary to the Targhee National Forest boundary; southerly along said boundary to the Caribou-Targhee National Forest-Grand Teton National Park boundary; southerly along said boundary to the South Fork of Badger Creek; westerly down said creek to the Wyoming-Idaho state line.
- Area 38. Snowy Range. Beginning where Interstate Highway 25 crosses the Wyoming-Colorado state line; westerly along said line to Wyoming Highway 230 west of the North Platte River; northwesterly along said highway to Wyoming Highway 130; northerly along said highway to U.S. Highway 30 at Walcott Junction; easterly and southerly along said highway to the town of Laramie and the Rogers Canyon-Fisher Canyon Road (Albany County Road 17-Laramie County Road 228); easterly along said road to Wyoming Highway 211; southeasterly along said highway to Interstate Highway 25; southerly along said highway to the Wyoming-Colorado state line.
- Area 40. Lower Hams Fork. Beginning at the town of Kemmerer and U.S. Highway 189; northerly then northeasterly along said highway to Wyoming Highway 372; easterly then southeasterly along said highway to Interstate Highway 80; westerly along said highway to U.S. Highway 189; northerly along said highway to the town of Kemmerer.
- Area 41. Sierra Madres. Beginning where Wyoming Highway 230 west of the North Platte River crosses the Wyoming-Colorado state line; westerly along said line to Wyoming Highway 789; northerly along said highway to Interstate Highway 80; easterly along said highway to Wyoming Highway 130; southerly along said highway to Wyoming Highway 230; southeasterly along said highway to the Wyoming-Colorado state line.
- Area 42. West Bighorn. Beginning where the Big Horn River crosses the Wyoming-Montana state line; easterly along said line to the divide along the Big Horn Mountain range; southerly and easterly along said divide to U.S. Highway 16 at the Powder River Pass; westerly along said highway to the Canyon Creek Road (U.S.F.S. Road 25); southerly along said road to the Gold Mine Road (U.S.F.S. Road 452); southerly along said road to the Hazelton Road (Big Horn Divide Road-Johnson County Road 3); southerly along said road to the Rome Hill Road (Wyoming Highway 436); northwesterly along said road to U.S. Highway 16; westerly along said highway to the Nowood River; northwesterly down said river to the Big Horn River; northerly down said river to the Wyoming-Montana state line.

Area 44. East Flaming Gorge. Beginning where Interstate Highway 80 crosses the Green River; easterly along said highway to the Bitter Creek Road (Sweetwater County Road 19); southerly along said road to Carson Springs Junction and the Cow Creek-Powder Wash Road; southerly along said road to the Wyoming-Colorado state line; westerly along said line to the Wyoming-Utah state line; westerly along said line to Flaming Gorge Reservoir; northerly along the east shore of said reservoir to the Green River; northerly up the east bank of said river to Interstate Highway 80.

WYOMING GAME AND FISH COMMISSION

Dishard Klauda Drag

Dated: April 22, 2014

# **DRAFT 4-3-14.6**

## WYOMING GAME AND FISH COMMISSION

## **CHAPTER 8**

# MOOSE HUNTING SEASONS

**Section 1. Authority.** This regulation is promulgated by authority of W.S.  $\S 23-1-302$ ,  $\S 23-1-703$  and  $\S 23-2-104$ .

Section 2. Hunting Seasons Established. There shall be open seasons during 2013 for the hunting of moose as set forth in this Chapter and in accordance with Chapter 2, General Hunting Regulation.

# Section 32. Regular Hunting Seasons.

Hunt areas, season dates and limitations.

Hunt		Dates of	Seasons	Limited		
Area	Type	Opens	Closes	Quota	<u>License</u>	Limitations
1	1	Oct. 1	Oct. 31	<del>20</del> 15	Limited	Limited quota licenses; any Any
					<u>quota</u>	moose, except cow moose with calf
						at side
<u>1</u>	4	Oct. 1	Oct. 31	<del>20</del> 10	<b>Limited</b>	Limited quota licenses; antlerless
					<u>quota</u>	Antlerless moose, except cow moose
						with calf at side
2	1	Oct. 1	Nov. 20	5	<u>Limited</u>	Limited quota licenses; antlered
					<u>quota</u>	<u>Antlered</u> moose
3	1	Sep. 20	Oct. 31	10	<b>Limited</b>	Limited quota licenses; antlered
					<u>quota</u>	<u>Antlered</u> moose
4	1	Sep. 20	Oct. 31	10	<b>Limited</b>	Limited quota licenses; antlered
					<u>quota</u>	<u>Antlered</u> moose
<u>4</u>	4	Sep. 20	Oct. 31	5	<b>Limited</b>	Limited quota licenses; antlerless
					<u>quota</u>	Antlerless moose except cow moose
						with calf at side
5	1	Oct. 1	Oct. 31	30	<b>Limited</b>	Limited quota licenses; antlered
					<u>quota</u>	<u>Antlered</u> moose
<u>5</u>	4	Oct. 1	Oct. 31	15	<b>Limited</b>	Limited quota licenses, antlerless
					<u>quota</u>	Antlerless moose, except cow moose
						with calf at side
6	1	Oct. 1	Nov. 20	5	<b>Limited</b>	Limited quota licenses; antlered
					<u>quota</u>	<u>Antlered</u> moose
7						CLOSED
8						CLOSED
9	1	Oct. 1	Oct. 31	5	Limited	Limited quota licenses; antlered
					<u>quota</u>	<u>Antlered</u> moose
10	1	Sep.	Oct. 31	15	<b>Limited</b>	Limited quota licenses; antlered
		<u> 1015</u>			<u>quota</u>	<u>Antlered</u> moose
11	1	Sep. 10	Nov. 10	5	<u>Limited</u>	Limited quota licenses; antlered
					<u>quota</u>	<u>Antlered</u> moose
14						CLOSED

Hunt		Dates of	Seasons	Limited		
Area	Type	Opens	Closes	Quota	License	Limitations
15		_				CLOSED
16, 37	1	Sep.	Nov. 15	5	Limited	Limited quota licenses; antlered
		<del>10</del> 15			quota	Antlered moose
17, 28	1	Sep.	Oct. 31	5	Limited	Limited quota licenses; antlered
		<del>10</del> 15			quota	Antlered moose
18	1	Oct. 1	Oct. 31	5	Limited	Limited quota licenses; antlered
					quota	Antlered moose
19						CLOSED
20	1	Sep.	Oct. 31	<del>20</del> 15	Limited	Limited quota licenses; antlered
		<del>10</del> 15			quota	Antlered moose
21	1	Sep.	Oct. 31	5	Limited	Limited quota licenses; antlered
		10 <u>15</u>			quota	Antlered moose
22	1	Oct. 1	Oct. 31	15	Limited	Limited quota licenses; antlered
					quota	Antlered moose
23	1	Sep. 15	Oct. 31	25	Limited	Limited quota licenses; antlered
					quota	Antlered moose
24	1	Oct.	Oct. 31	25	Limited	Limited quota licenses; antlered
		<del>1</del> Sep.			quota	Antlered moose
		15				
24	4	Oct.	Oct. 31	5	Limited	Limited quota licenses; antlerless
		<del>1</del> Sep.			quota	Antlerless moose, except cow moose
		15				with calf at side
25	1	Oct. 1	Oct. 31	45	Limited	Limited quota licenses; antlered
					quota	Antlered moose
25	4	Oct. 1	Oct. 31	15	Limited	Limited quota licenses; antlerless
					quota	Antlerless moose, except cow moose
						with calf at side
26	1	Oct. 1	Oct. 31	<del>40</del> 50	Limited	Limited quota licenses; antlered
					quota	Antlered moose
27	1	Oct. 1	Nov. 20	15	Limited	Limited quota licenses; antlered
					quota	Antlered moose
30	1	Oct. 1	Oct. 31	5	Limited	Limited quota licenses; antlered
					quota	Antlered moose
30	1	Nov. 1	Nov. 20			Unused Area 30 Type 1 licenses also
	_					valid in Area 2
32						CLOSED
33						CLOSED
33,	1	Oct. 1	Oct. 31	<u>5</u>	Limited	Limited quota antlered Antlered
36, 40	_	<u> </u>	000.01	<u>-</u>	quota	moose in Areas 36 and 40, valid for
20, 10					quott	any moose except cow moose with
						calf at side in Area 33
34	1	Oct. 1	Oct. 31	10	Limited	Limited quota licenses, any Any
	1				quota	moose except cow moose with calf at
						side
34	4	Oct. 1	Oct. 31	<del>25</del> 20	Limited	Limited quota licenses; antlerless
<del></del>	] -			<u></u>	quota	Antlerless moose, except cow moose
						with calf at side
35	1	Oct. 1	Nov. 20	5	Limited	Limited quota licenses; antlered
	-			-	quota	Antlered moose
36, 40	1	Oct. 1	Oct. 31	5		Limited quota licenses; antlered
50, <del>10</del>		OUL F	JUL 3T	1 -	<u> </u>	Emmed quota necises, antiered

Hunt		Dates of	Seasons	Limited		
Area	Type	Opens	Closes	Quota	<u>License</u>	Limitations
						moose
38, 41	1	Oct. 1	Nov. 14	<del>25</del> 20	Limited	Limited quota licenses; any Any
					quota	moose, except cow moose with calf
						at side
<u>38, 41</u>	4	Oct. 1	Nov. 14	<del>35</del> 25	Limited	Limited quota licenses; antlerless
					<u>quota</u>	Antlerless moose, except cow moose
						with calf at side
42	1	Oct. 1	Oct. 31	5	Limited	Limited quota licenses; any Any
					<u>quota</u>	moose, except cow moose with calf
						at side
44						CLOSED

Please see Important Hunting Information Section of the Moose Regulation brochure regarding Chronic Wasting Disease.

Section 43. Special Archery Seasons. Hunt Areas listed in this Section shall have special archery hunting seasons during the dates specified in this Section. Archers shall possess a limited quota moose license in addition to an archery license in order to hunt moose during any special archery season. Archers shall only hunt in the Hunt Area(s) and for the sex of moose set forth by the limitations of their license as specified in Section 32 of this Chapter.

	Dates of	Seasons	
Hunt Area(s)	Opens	Closes	Limitations
1, 34, 42	Sep. 15	Sep. 30	Refer to Section 32 of this Chapter
2, 5, 6, 9, 18, 22, <del>24</del> 25-	Sep. 1	Sep. 30	Refer to Section 32 of this Chapter
27, 30, <u><b>33,</b></u> 35, 36, 38,			
40, 41			
3, 4	Sep. 1	Sep. 19	Refer to Section 32 of this Chapter
<del>10,</del> 11 <del>, 16, 17, 20, 21,</del>	Sep. 1	Sep. 9	Refer to Section 32 of this Chapter
<del>28, 37</del>			
<del>23</del> 10, 16, 17, 20, 21, 23,	Sep. 1	Sep. 14	Refer to Section 32 of this Chapter
24, 28, 37			_

#### Section 54. Hunt Area Descriptions.

#### (a) Area and Number.

**Area 1. Goose Creek.** Beginning where Interstate Highway 90 crosses the Wyoming-Montana state line; southeasterly along said highway to Piney Creek; northwesterly up said creek to South Piney Creek; southwesterly up said creek to the divide along the Big Horn Mountain range; northwesterly along said divide to the Wyoming-Montana state line; easterly along said line to Interstate Highway 90.

Area 2. Lander Area. Beginning where U.S. Highway 287 intersects the south boundary of the Wind River Reservation; easterly along said boundary to Wyoming Highway 135 (Sand Draw Road); southerly along said highway to U.S. Highway 287; easterly along said highway to the Bison Basin Road (B.L.M. Road 3221); southerly along said road to the Cyclone Ridge Road (B.L.M. Road 3216); westerly along said road to the Red Creek Road (B.L.M. Road 3219); northwesterly along said road to the Sand Creek Road; westerly along said road to the Continental Divide Road north of Continental Peak; westerly along said road to the Oregon Buttes Road; northerly along said road to Wyoming Highway 28; northeasterly along said highway to Willow Creek; northwesterly up said creek to the divide between the Sweetwater River and the Wind River at Granite Peak; northwesterly along said divide to the Continental

Divide; northwesterly along said divide to the Wind River Reservation boundary; easterly along said boundary to U.S. Highway 287.

- **Area 3. Pinedale-Sandy.** Beginning where Pine Creek crosses the Bridger-Teton National Forest boundary below Fremont Lake; northerly up said creek to Summit Lake; easterly to Mt. Helen and the Continental Divide; southerly along said divide to the head of the Big Sandy River; southwesterly down said river to the Bridger-Teton National Forest boundary; northerly along said boundary to Pine Creek.
- **Area 4. Pinedale-Off National Forest.** Beginning where the Big Sandy River crosses the Bridger-Teton National Forest boundary; southwesterly down said river to the Erramouspe Ranch Road; westerly along said road to U.S. Highway 191; northerly along said highway to Wyoming Highway 351; westerly along said highway to the East Green River Road (Sublette County Road 23-110); northerly along said road to U.S. Highway 191; northwesterly along said highway to the Green River; northeasterly up said river to Jim Creek; easterly up said creek to the Bridger-Teton National Forest boundary; southeasterly along said boundary to the Big Sandy River.
- Area 5. Upper Green River. Beginning where U.S. Highway 191 crosses the Green River at Warren Bridge; northwesterly along said highway to the divide between the Hoback River and the Green River (Hoback Rim); northerly along said divide to the divide between the Green River and the Gro Ventre River at Hodges Peak; northeasterly along said divide to the Darwin Ranch Road (U.S.F.S. Road 620); easterly along said road to the Union Pass Road (U.S.F.S. Road 600); northeasterly along said road to the Continental Divide; southerly along said divide to Mt. Helen; west to Summit Lake and Pine Creek; southerly down said creek to the Bridger-Teton National Forest boundary; northwesterly along said boundary to Jim Creek; westerly down said creek to the Green River; southerly down said river to U.S. Highway 191.
- **Area 6. Wind River.** All of the drainage of the Wind River west of the west boundary of the Wind River Reservation and those areas of the Spence and Moriarity Wildlife Management Area east of the East Fork of the Wind River.
- **Area 7. Buffalo River.** Beginning at the confluence of the South Fork and the North Fork of the Buffalo River; northerly up the North Fork to the Trail Creek Trail; northerly along said trail to Pacific Creek; easterly along said creek to the Continental Divide; easterly and southerly along said divide to the Teton Wilderness boundary and the divide between Blackrock Creek and the South Fork of the Buffalo River; westerly along said divide to Togwotee Lodge; northerly along the South Fork of the Buffalo River-Togwotee Lodge Trail to the South Fork of the Buffalo River; westerly down said river to the North Fork of the Buffalo River.
- **Area 8. Thorofare-Yellowstone.** All of the drainages of Mountain Creek, the Thorofare River and the Yellowstone River upstream from the Yellowstone National Park boundary.
- **Area 9. Greybull-Owl Creek.** Beginning where Wyoming Highway 120 crosses the divide between Dry Creek and the Greybull River drainage (Meeteetse Rim); southeasterly along said highway to the Bighorn River; southerly up said river to the Wind River Reservation boundary; westerly along said boundary to the divide between the Wood River and the Wind River; northwesterly along said divide to the divide between the Greybull River and the Wind River; northwesterly along said divide to the divide between Meeteetse Creek and Sage Creek; easterly along said divide to the divide between Dry Creek and the Greybull River; easterly along said divide to Wyoming Highway 120; in addition, all non-Indian fee title lands in that portion of Hot Springs County within the exterior boundaries of the Wind River Reservation.
- **Area 10. South Hoback.** Beginning at the confluence of the Hoback and Snake rivers; southeasterly up the Hoback River to the South Fork of the Hoback River; east to Hoback Rim and the

divide between the Green River and Hoback River; southwesterly along said divide to the divide between the Greys River and the Hoback River; northerly along said divide to the divide between the Greys River and Willow Creek; northerly along said divide to the divide between Bailey Creek and Willow Creek; northerly along said divide to Drywash Draw; westerly down said draw to Bailey Creek; northwesterly down said creek to the Snake River; northerly up said river to the confluence of the Hoback and Snake rivers.

- **Area 11. Absaroka.** All of the drainage of the Clark's Fork River west of Wyoming Highway 120; all of the drainage of the Shoshone River west of Wyoming Highway 120 and outside of Yellowstone National Park; the Dry Creek drainages west of Wyoming Highway 120; and the drainage of Soda Butte Creek outside of Yellowstone National Park.
- **Area 14. Fox Park.** Beginning at the head of the Pacific Creek at the Continental Divide; westerly down Pacific Creek to the Whetstone Creek-Wildcat Peak Trail (#3034); northerly and westerly along said trail to Wildcat Ridge and the West Pilgrim Creek Trail; northerly along said trail to Brown Meadows and the Arizona Creek-Sheffield Creek Trail (#3026); northerly along said trail to Huckleberry Ridge and the divide between Sheffield Creek and Rodent Creek; northerly along said divide to the Yellowstone National Park boundary; easterly along said boundary to the Continental Divide; southerly along said divide to the head of Pacific Creek.
- Area 15. Glade Creek-Pilgrim Creek. Beginning where Pacific Creek crosses the Grand Teton National Park boundary; northerly and westerly along said boundary to the Targhee National Forest boundary; northerly along said boundary to the Yellowstone National Park boundary; easterly along said boundary to Huckleberry Ridge; southerly along said ridge to the Sheffield Creek-Arizona Creek Trail (#3026); southerly along said trail to Brown Meadows and the West Pilgrim Creek Trail; southerly along said trail to Wildcat Ridge and the Wildcat Peak-Whetstone Creek Trail (#3034); southerly and easterly along said trail to Pacific Creek; southwesterly down said creek to the Grand Teton National Park boundary.
- **Area 16. Alta.** Beginning at the intersection of Wyoming Highway 22 and the Wyoming-Idaho state line; northerly along said line to the South Fork of Badger Creek; easterly up said creek to the Caribou-Targhee National Forest-Grand Teton National Park boundary; southerly along said boundary to the Targhee/Bridger-Teton interforest boundary; southerly along said boundary to Wyoming Highway 22; westerly along said highway to the Wyoming-Idaho state line.
- **Area 17. Lower Gros Ventre-Spread Creek.** Beginning where the Gros Ventre River crosses the Grand Teton National Park boundary; northerly along said boundary to U.S. Highway 26-287; easterly along said highway to Togwotee Lodge and the divide between the Buffalo River and Blackrock Creek; easterly along said divide and the Teton Wilderness boundary to the Continental Divide; southerly along said divide to the Moccasin Basin Road (U.S.F.S. Road 30750); southerly along said road to the North Fork of Fish Creek at Calf Creek; southerly down said creek to Fish Creek; westerly down said creek to the Gros Ventre River; westerly down said river to the Grand Teton National Park boundary.
- **Area 18. Fish Creek.** Beginning at the confluence of the Gros Ventre River and Fish Creek; northeasterly up said creek to North Fork of Fish Creek; northerly up said creek to the Moccasin Basin Road (U.S.F.S. Road 30750) at Calf Creek; northerly up said road to the Continental Divide; southeasterly along said divide to the Union Pass Road (U.S.F.S. Road 600); southwesterly along said road to the Darwin Ranch Road (U.S.F.S. Road 620); westerly along said road to Kinky Creek; northwesterly down said creek to the Gros Ventre River; northwesterly down said river to Fish Creek.
- **Area 19. Wilson.** Beginning at the junction of Wyoming Highway 22 and Wyoming Highway 390 west of the Snake River; northerly along Wyoming Highway 390 to the Grand Teton National Park boundary; northerly, easterly and southerly along said boundary to U.S. Highway 191; southerly along said highway to Wyoming Highway 22; westerly along said highway to Wyoming Highway 390.

Area 20. Fall Creek-Targhee. Beginning at the junction of Wyoming Highway 22 and Wyoming Highway 390 west of the Snake River; easterly along Wyoming Highway 22 to the Snake River; southerly and westerly down said river to the Wyoming-Idaho state line; northerly along said line to Wyoming Highway 22; easterly along said highway to the Caribou-Targhee/Bridger-Teton interforest boundary at Teton Pass; northerly along said boundary to the Grand Teton National Park boundary; northeasterly along said boundary to Wyoming Highway 390; southerly along said highway to Wyoming Highway 22.

Area 21. North Hoback. Beginning where U.S. Highway 191 crosses Flat Creek at the north edge of the town of Jackson; due east to the National Elk Refuge boundary; easterly and northerly along said boundary to Flat Creek; easterly and southerly up Flat Creek to Cache Peak; southeasterly along the divide between Flat Creek and Granite Creek to Pyramid Peak; southeasterly along the divide between the Gros Ventre River and the Hoback River to Steamboat Peak; southerly and westerly along the divide between Shoal Creek and Dell Creek to the Riling Draw Road; southerly along said road to the Dell Creek Road; westerly along said road to the Hoback River; westerly down said river to the Snake River; northerly up said river to Wyoming Highway 22; easterly along said highway to U.S. Highway 191; easterly and northerly along said highway to Flat Creek at the north edge of the town of Jackson.

Area 22. Raspberry Ridge. Beginning where U.S. Highway 191 crosses the divide between the Green River and the Hoback River on Hoback Rim; southwesterly along said divide to a point east of the confluence of the South Fork of the Hoback River and the Hoback River; due west to the Hoback River; northerly along said river to the Dell Creek Road; easterly along said road to the Riling Draw Road; northerly along said road to the divide between Shoal Creek and Dell Creek; easterly and northerly along said divide to the divide between the Gros Ventre River and the Hoback River at Steamboat Peak; southeasterly along the divide between the Gros Ventre River and the Hoback River to the divide between the Green River and the Hoback River at Hodges Peak; southerly along the divide between the Green River and the Hoback River to U.S. Highway 191.

Area 23. Greys River-Salt River. Beginning at the confluence of the Greys River and the Snake River; easterly up the Snake River to Bailey Creek; southerly up said creek to Dry Wash Draw; easterly up said draw to Greyback Ridge; southerly along said ridge to the divide between the Little Grays River and the Hoback River; southerly and easterly along said divide to the divide between the Greys River and the Green River; southerly, westerly, and northerly along said divide to the divide between the Greys River and the Smiths Fork River; northerly and westerly along said divide to the divide between the Bear River and the Salt River; westerly along said divide to the Wyoming-Idaho state line; northerly along said line to the Snake River; easterly up said river to the Greys River.

**Area 24. Big Piney-On National Forest.** Beginning at Deadman Peak and the divide between the Green River and the Hoback River; northeasterly along said divide to the Bridger-Teton National Forest boundary; southerly along said boundary to LaBarge Creek Road (U.S.F.S. Road 10-138); northwesterly along said road to the Smiths Fork Road (U.S.F.S. Road 10-072); northerly along said road to the divide between the Green River and the Greys River; northerly along said divide to Deadman Peak.

Area 25. Big Piney-Off National Forest. Beginning where U.S. Highway 191 crosses the divide between the Green River and the Hoback River (Hoback Rim); southeasterly along said highway to the East Green River Road (Sublette County Road 23-110) at Cora Junction; southerly along said road to Wyoming Highway 351; easterly along said highway to the Burma Road (B.L.M. Road 5406); southerly along said road to the Yellow Point Road (B.L.M. Road 5409); westerly along said road to Colorado Point and the CCC Road (B.L.M. Road 5402); southerly along said road to the Fontenelle Reservoir Dam Road; westerly along said road to the Fontenelle Reservoir Dam (Lincoln County Road 313) on the Green River; northerly up said river to LaBarge Creek; westerly up said creek to U.S. Highway 189; northerly along said highway to the LaBarge Creek Road (Lincoln County Road 315) northwesterly along said road to the forest

boundary; northerly up said boundary to the divide between the Green River and the Hoback River; northeasterly along said divide to U.S. Highway 191.

- Area 26. Lincoln. Beginning at the town of Kemmerer and U.S. Highway 30; westerly along said highway to Wyoming Highway 89 at Sage Junction; southwesterly along said highway to the Wyoming-Utah state line; northerly along said line to the Wyoming-Idaho state line; northerly along said line to the divide between the Salt River and the Bear River; easterly along said divide to the divide between the Smiths Fork; northeasterly along said divide to the divide between the Greys River and the Smiths Fork; southeasterly along said divide to the divide between the Greys River and LaBarge Creek; southeasterly along said divide to the LaBarge Creek Road (U.S.F.S. Road 10-138 and Lincoln County Road 315); southeasterly along said road to U.S. Highway 189; southerly along said river to the Fontenelle Reservoir Dam Road (Lincoln County Road 313); westerly along said road to Wyoming Highway 189; southwesterly along said road to the town of Kemmerer.
- **Area 27. Uinta.** Beginning where Interstate Highway 80 crosses the Wyoming-Utah state line; easterly along said highway to Wyoming Highway 410; southerly along said highway to the Stateline Dam Road (U.S.F.S. Road 072); southerly along said road to the Wyoming-Utah state line; west then north along said line to Interstate Highway 80.
- Area 28. Crystal Creek-Flat Creek. Beginning where the Gros Ventre River crosses the Bridger-Teton National Forest boundary; easterly and southerly up said river to Kinky Creek; southeasterly up said creek to the Darwin Ranch Road (U.S.F.S. Road 620); easterly along said road to the divide between the Green River and the Gros Ventre River; southwesterly along said divide to the divide between the Green River and the Hoback River at Hodges Peak; westerly along said divide to the divide between the Granite Creek-Cache Creek-Flat Creek and the head of Flat Creek; northwesterly down Flat Creek to the Bridger-Teton National Forest boundary; northerly along said boundary to the Gros Ventre River.
- **Area 30.** Sweetwater. Beginning where Wyoming Highway 28 crosses Willow Creek; southwesterly along said highway to U.S. Highway 191; northerly along said highway to the Big Sandy Reservoir Road (Sweetwater County Road 28); easterly along said road to the Big Sandy River at the dam; northerly up said river to the Continental Divide; southeasterly along said divide to Mt. Nystrom and the divide between the Sweetwater River and the Wind River; southeasterly along said divide to Granite Peak and the headwaters of Willow Creek; southeasterly down said creek to Wyoming Highway 28.
- **Area 32. Enos Lake.** Beginning where Pacific Creek crosses the Grand Teton National Park boundary; easterly and northerly up said creek to Trail Creek and the Trail Creek trail; southerly along said trail to the North Fork of the Buffalo River; southerly down said river to the South Fork of the Buffalo River; easterly up the South Fork to the South Fork of the Buffalo-Togwotee Lodge Trail; southerly along said trail to Togwotee Lodge and U.S. Highway 26-287; westerly along said highway to the Grand Teton National Park boundary; westerly and northerly along said boundary to Pacific Creek.
- Area 33. Lower Green River. Beginning at the junction of Interstate Highway 80 and Wyoming Highway 372; northwesterly along Wyoming Highway 372 to Lincoln County Road 316 at the Fontenelle Junction; northerly along said road to the Fontenelle Reservoir Dam Road (Lincoln County Road 313); easterly along said road to the County Line Road (Sweetwater County Road 52); southerly along said road to the Lower Farson Cutoff Road (Sweetwater County Road 8); easterly along said road to Wyoming Highway 28; easterly along said highway to the continuation of the Lower Farson Cutoff Road (Sweetwater County Road 8); southerly along said road to the Blue Rim Road (Sweetwater County Road 5); southerly along said road to Interstate Highway 80; westerly along said highway to Wyoming Highway 372.
- **Area 34. Hunter Mesa.** Beginning at the junction of Piney Creek and Interstate Highway 90; southerly along said highway to Interstate Highway 25; southerly along said highway to the North Fork of the Powder River; northwesterly up said river to Pass Creek; westerly up said creek to the Hazelton Road

(Johnson County Road 3); northerly along said road to the Gold Mine Road (U.S.F.S. Road 452); northerly along said road to the Canyon Creek Road (U.S.F.S. Road 25); northerly along said road to U.S. Highway 16; easterly along said highway to the divide along the Big Horn Mountain range at Powder River Pass; northerly along said divide to South Piney Creek; northeasterly down said creek to Piney Creek; southeasterly down said creek to Interstate Highway 90.

- **Area 35. Henry's Fork.** Beginning where Interstate Highway 80 crosses the Green River; southerly along the east bank of said river to Flaming Gorge Reservoir; southerly along the east shore of said reservoir to the Wyoming-Utah state line; westerly along said line to the Stateline Dam Road (U.S.F.S. Road 072); northerly along said road to Wyoming Highway 410; northerly along said highway to Interstate Highway 80; easterly along said highway to the Green River.
- **Area 36. Bear River Divide.** Beginning where Interstate Highway 80 crosses the Wyoming-Utah state line; northerly along said line to Wyoming Highway 89 west of Sage Junction; easterly along said highway to U.S. Highway 189; southerly along said highway to Interstate Highway 80; westerly along said highway to the Wyoming-Utah state line.
- Area 37. Grassy Lake. Beginning where the South Fork of Badger Creek crosses the Wyoming-Idaho state line; northerly along said line to the south boundary of Yellowstone National Park; easterly along said boundary to the Targhee National Forest boundary; southerly along said boundary to the Caribou-Targhee National Forest-Grand Teton National Park boundary; southerly along said boundary to the South Fork of Badger Creek; westerly down said creek to the Wyoming-Idaho state line.
- Area 38. Snowy Range. Beginning where Interstate Highway 25 crosses the Wyoming-Colorado state line; westerly along said line to Wyoming Highway 230 west of the North Platte River; northwesterly along said highway to Wyoming Highway 130; northerly along said highway to U.S. Highway 30 at Walcott Junction; easterly and southerly along said highway to the town of Laramie and the Rogers Canyon-Fisher Canyon Road (Albany County Road 17-Laramie County Road 228); easterly along said road to Wyoming Highway 211; southeasterly along said highway to Interstate Highway 25; southerly along said highway to the Wyoming-Colorado state line.
- **Area 40. Lower Hams Fork.** Beginning at the town of Kemmerer and U.S. Highway 189; northerly then northeasterly along said highway to Wyoming Highway 372; easterly then southeasterly along said highway to Interstate Highway 80; westerly along said highway to U.S. Highway 189; northerly along said highway to the town of Kemmerer.
- **Area 41. Sierra Madres.** Beginning where Wyoming Highway 230 west of the North Platte River crosses the Wyoming-Colorado state line; westerly along said line to Wyoming Highway 789; northerly along said highway to Interstate Highway 80; easterly along said highway to Wyoming Highway 130; southerly along said highway to Wyoming Highway 230; southeasterly along said highway to the Wyoming-Colorado state line.
- Area 42. West Bighorn. Beginning where the Big Horn River crosses the Wyoming-Montana state line; easterly along said line to the divide along the Big Horn Mountain range; southerly and easterly along said divide to U.S. Highway 16 at the Powder River Pass; westerly along said highway to the Canyon Creek Road (U.S.F.S. Road 25); southerly along said road to the Gold Mine Road (U.S.F.S. Road 452); southerly along said road to the Hazelton Road (Big Horn Divide Road-Johnson County Road 3); southerly along said road to the Rome Hill Road (Wyoming Highway 436); northwesterly along said road to U.S. Highway 16; westerly along said highway to the Nowood River; northwesterly down said river to the Big Horn River; northerly down said river to the Wyoming-Montana state line.
- **Area 44. East Flaming Gorge.** Beginning where Interstate Highway 80 crosses the Green River; easterly along said highway to the Bitter Creek Road (Sweetwater County Road 19); southerly along said road to Carson Springs Junction and the Cow Creek-Powder Wash Road; southerly along said road to the

Wyoming-Colorado state line; westerly along said line to the Wyoming-Utah state line; westerly along said line to Flaming Gorge Reservoir; northerly along the east shore of said reservoir to the Green River; northerly up the east bank of said river to Interstate Highway 80.

Section 6. Savings Clause. If any provision of this regulation shall be held to be illegal or unconstitutional, such a ruling shall not affect other provisions of this regulation which can be given effect without the illegal or unconstitutional provision; and, to this end, the provisions of this regulation shall be severable.

	WYOMING GAME AND FISH COMMISSION
Dated: April 25, 201322, 2014	By: Mike Healy Richard Klouda, President

## WYOMING GAME AND FISH COMMISSION

## **CHAPTER 9**

## **BIGHORN SHEEP AND MOUNTAIN GOAT HUNTING SEASONS**

**Section 1. Authority.** This regulation is promulgated by authority of W.S. §23-1-302, §23-1-703, §23-2-104 and §23-3-117.

# Section 2. Definitions.

- (a) "Bighorn sheep horns" mean the hollow horn sheaths of male bighorn sheep, either attached to the skull or separated.
- (b) "Plugging" means placement of a permanent metal plug provided and attached by the Department.

Section 3. Bighorn Sheep Regular Hunting Seasons.

Hunt areas, season dates and limitations.

Hunt		Dates of	Seasons			
Area	Type	Opens	Closes	Quota	License	Limitations
1	1	Sep. 1	Oct. 31	20	Limited quota	Any ram (15 residents, 5 nonresidents)
2	1	Sep. I	Oct. 31	25	Limited quota	Any ram (19 residents, 6 nonresidents)
3	1	Sep. I	Oct. 31	41	Limited quota	Any ram (30 residents, 11 nonresidents)
4	ī	Sep. 1	Oct. 31	12	Limited quota	Any ram (9 residents, 3 nonresidents)
5	1	Sep. 1	Oct. 31	49	Limited quota	Any ram (36 residents, 13 nonresidents)
5	6	Oct. 15	Oct. 31	4	Limited quota	Ewe or lamb valid in that portion of Area 5 within the Greybull River drainage of the Washakie Wilderness; also valid in the Jack Creek and Pickett Creek drainages
6	1	Aug. 15	Oct. 31	2	Limited quota	Any ram (1 resident, I nonresident)
7	I	Sep. 1	Oct. 31	8	Limited quota	Any bighorn sheep
8, 23	1	Sep. 1	Oct. 15	12	Limited quota	Any ram
9	1	Aug. 15	Oct. 15	4	Limited quota	Any ram
10	1	Aug. 15	Oct. 15	8	Limited quota	Any ram
12	1	Sep. I	Oct. 15	2	Limited quota	Any ram (2 residents)
17	1 %	Sep. I	Oct. 31	1	Limited quota	Any ram (resident only)
18, 21	1	Sep. I	Oct. 31	2	Limited quota	Any ram (2 residents)
19	1	Sep. 1	Oct. 31	8	Limited quota	Any ram
20	1	Sep. 1	Dec. 31	2	Limited quota	Any ram (2 residents)
22	1	Sep. 1	Oct. 31	4	Limited quota	Any ram
22	1 =	Oct. 1	Oct. 31			Unused Area 22 Type 1 licenses also valid in Area 5
24						CLOSED

## Section 4. Special Archery Seasons.

Hunt Areas listed in this Section shall have special archery hunting seasons during the dates specified in this Section. Archers shall possess a limited quota bighorn sheep license in addition to an archery license in order to hunt bighorn sheep during any special archery season. Archers shall only hunt in the Hunt Area(s) and for the sex of bighorn sheep set forth by the limitations of their license as specified in Section 3 of this Chapter.

	Dates of	f Seasons	
Hunt Area	Opens	Closes	Limitations
1-5, 7, 8, 12, 17-23	Aug. 15	Aug. 31	Refer to Section 3 of this Chapter
9, 10	Aug. I	Aug. 14	Refer to Section 3 of this Chapter

Section 5. Registration of Bighorn Sheep and Mountain Goats. Any person harvesting a bighorn sheep or mountain goat in Wyorning shall within fifteen (15) consecutive days following the harvest present the homs attached to the skull plate for registration. All harvested bighorn sheep shall be plugged. Any person picking up any bighorn sheep horns in Wyoming shall within fifteen (15) consecutive days following the pickup of the horns present the horn or horns for registration, plugging and interstate game tagging. Plugging may be omitted if the Department determines that the size or condition of the horn prevents proper plugging. Any person taking bighorn sheep horns shall present them in person at one of the following Department offices, Monday through Friday, excluding legal holidays, 8:00 a.m. – 5:00 p.m. Bighorn sheep horns not originating in Wyoming shall not be plugged.

TS		
Headquarters	Cheyenne	1-800-842-1934
Casper Region	Casper	1-800-233-8544
Cody Region	Cody	1-800-654-1178
Green River Region	Green River	1-800-843-8096
Jackson Region	Jackson	1-800-423-4113
Lander Region	Lander	1-800-654-7862
Laramie Region	Laramie	1-800-843-2352
Pinedale Region	Pinedale	1-800-452-9107
Sheridan Region	Sheridan	1-800-331-9834

- (a) The Department may require substantive proof from individuals who do not possess a valid bighorn sheep license and take bighorn sheep horns that the horns were legally acquired. Failure to provide such proof may result in seizure of the horns. Before a person's bighorn sheep horns may be plugged, the person may be required to take a Department enforcement officer to the location where the bighorn sheep horns were acquired. Failure to comply with this request shall be a violation of this regulation and the bighorn sheep horns may be seized.
- (b) No person shall alter, deface or remove a plug placed in a bighorn sheep horn by the Department.
- (c) No person shall possess the horn(s) of a bighorn sheep that bears an altered, defaced or counterfeit Wyoming plug or from which the plug has been removed.
- (d) The insertion of a Wyoming plug does not in itself certify that the animal was legally taken or possessed.

(e) Any person who makes a false statement on the bighorn sheep or mountain goat registration form shall be in violation of this regulation. Such violation shall be punishable as provided by Title 23, Wyoming Statutes for violation of Commission regulations.

## Section 6. Bighorn Sheep Hunt Area Descriptions.

Area and number.

- Area I. Clark's Fork. All of the drainage of the Clark's Fork River north of Sunlight Creek and north of the Clark's Fork River below its confluence with Sunlight Creek; and the drainage of Soda Butte Creek outside of Yellowstone National Park.
- Area 2. Trout Peak. All of the north drainage of the North Fork of the Shoshone River and north of U.S. Highway 14-16-20 between Pahaska Teepee and the east boundary of Yellowstone National Park; all of the south drainage of the Clark's Fork River south and east of Sunlight Creek and west of Wyoming Highway 120; all of the north drainage of the Shoshone River west of Wyoming Highway 120.
- Area 3. Wapiti Ridge. Beginning where U.S. Highway 14-16-20 intersects the east boundary of Yellowstone National Park; easterly down said highway to the North Fork of the Shoshone River; easterly down said river to the South Fork of the Shoshone River at the Buffalo Bill Reservoir; southwesterly up said river to Deer Creek; westerly up said creek to the head of Butte Creek; westerly down said creek to the Thorofare River; westerly down said river to the Yellowstone National Park boundary; easterly then northerly along said boundary to U.S. Highway 14-16-20.
- Area 4. Yount's Peak. Beginning where Deer Creek enters the South Fork of the Shoshone River; southerly up said river to Needle Creek; southerly up said creek to the head of Emerald Creek; southerly down said creek to Wiggins Fork Creek; southerly down said creek to the Wiggins Fork Road (Shoshone National Forest Road 285); southerly down said road to the Shoshone National Forest boundary; westerly then southerly along said boundary to U.S. Highway 287; northwesterly along said highway to the east boundary of Grand Teton National Park; northerly and westerly along said boundary to U.S. Highway 287; northerly along said highway to the south boundary of Yellowstone National Park; easterly along said boundary to the Thorofare River; easterly up said river to Butte Creek; northeasterly up said creek to the head of Deer Creek; easterly down said creek to the South Fork of the Shoshone River.
- Area 5. Franc's Peak. Beginning where Needle Creek enters the South Fork of the Shoshone River; northeasterly down said river to the Shoshone River; easterly down said river to Wyoming Highway 120; southeasterly along said highway to the Bighorn River; southerly up said river to the Wind River Reservation boundary; westerly along said boundary to the Shoshone National Forest boundary; northwesterly, southwesterly, then westerly along said boundary to the Wiggins Fork Road (Shoshone National Forest Road 285); northerly along said road to Wiggins Fork Creek; northerly up said creek to Emerald Creek; northerly up said creek to Needle Creek; northerly down said creek to the South Fork of the Shoshone River; in addition, all non-Indian fee title lands in that portion of Hot Springs County within the exterior boundaries of the Wind River Reservation.
- Area 6. Targhee. Beginning where the Snake River crosses the Wyoming-Idaho state line; northerly along said line to the Yellowstone National Park boundary; easterly along said boundary to the Targhee-John D. Rockefeller Jr. Memorial Parkway boundary; southerly along said boundary to the Targhee Forest-Grand Teton National Park boundary; southerly along said boundary to the Bridger-Teton National Forest-Grand Teton National Park boundary; northerly, easterly and southerly along said boundary to Wyoming Highway 390 west of the Snake River; southerly along said highway to Wyoming Highway 22; easterly along said highway to the Snake River; southerly along said river to the Wyoming-Idaho state line.

- Area 7. Jackson. Beginning at Togwotee Pass on the Continental Divide; southerly along said divide to the Union Pass Road (U.S.F.S. Road 600); westerly along said road to Wagon Creek; southerly down said creek to the Green River; southerly down said river to the Bridger-Teton National Forest boundary; westerly along said boundary to the divide between the Green River and the Hoback River at the Hoback Rim where U.S. Highway 191 crosses the Rim; westerly along said divide to the divide between the Greys River and the Hoback River; northerly along said divide to the divide between the Greys River and Willow Creek; northerly along said divide to the divide between Bailey Creek and Willow Creek (Greyback Ridge); northerly along said divide to the Dry Wash Draw; westerly down said draw to Bailey Creek; northwesterly down said creek to the Snake River; northerly along said river to Wyoming Highway 22; easterly along said highway to U.S. Highway 191; easterly along said highway to the National Elk Refuge boundary at the north end of the town of Jackson; southerly, easterly and northerly along said boundary to the Grand Teton National Park boundary; northerly along said boundary to U.S. Highway 26-287; easterly along said highway to Togwotee Pass.
- Area 8. Sheep Mountain. Beginning where Pine Creek crosses U.S. Highway 191 in the town of Pinedale; northwesterly along said highway to the Green River at Warren Bridge; northerly, easterly and southerly up said river to Trail Creek; southerly up said creek to Summit Lake and the head of Pine Creek; southerly down said creek to U.S. Highway 191.
- Area 9. Dinwoody. Beginning where U.S. Highway 287 crosses Torrey Creek; southerly along said highway to the Wind River Reservation boundary; southerly along said boundary to the Continental Divide; northwesterly along said divide to the head of Bomber Creek (East Fork of Torrey Creek); northeasterly down said creek to Torrey Creek; northerly down said creek to U.S. Highway 287.
- Area 10. Jakey's Fork. Beginning where Torrey Creek crosses U.S. Highway 287; southwesterly up said creek to Bomber Creek (East Fork of Torrey Creek); southwesterly up said creek to the Continental Divide; northerly along said divide to the head of Roaring Fork Creek; southerly down said creek to the Green River; westerly and southerly down said river to Wagon Creek; northwesterly up said creek to the Union Pass Road (U.S.F.S. Road 600); northerly along said road to the Continental Divide; northwesterly along said divide to U.S. Highway 287; southeasterly along said highway to Torrey Creek.
- Area 12. Porcupine. Beginning where U.S. Highway 14A crosses the Big Horn River; northerly down said river to the Wyoming-Montana state line; east along said line to the Sheep Mountain Road (U.S.F.S. Road 11); southerly along said road to the Devils Canyon Road (U.S.F.S. Road 14); southerly along said road to U.S. Highway 14A; westerly along said highway to the Big Horn River.
- Area I7. Ferris-Seminoe. Beginning at the city of Rawlins; northerly along U.S. Highway 287 to Wyoming Highway 220; northeasterly along said highway to the Kortes Road (Natrona County Road 407); southerly along said road to the North Platte River; southerly up said river to Interstate Highway 80; westerly along said highway to the city of Rawlins.
- Area 18. Douglas Creek. Beginning where Wyoming Highway 287 crosses the Wyoming-Colorado state line; westerly along said line to Wyoming Highway 230 in Carbon County; northwesterly along said highway to Wyoming Highway 130; northerly along said highway to Interstate Highway 80; easterly along said highway to Wyoming Highway 287 in Laramie; southeasterly along said highway to the Wyoming-Colorado state line.
- Area 19. Laramie Peak. Beginning at the junction of Interstate Highway 25 and Wyoming Highway 211 at the town of Chugwater; southwesterly along Wyoming Highway 211 to the Iron Mountain-Jordan Road (Platte County Road 10-Laramie County Road 106-2), southwesterly along said road to Wyoming Highway 211; southerly along said road to the Fisher Canyon-Rogers Canyon Road (Laramie County Road 228-1 Albany County Road 17) at Horse Creek Station; southwesterly along said road to U.S. Highway 30 at the town of Laramie; northwesterly along said highway to Wyoming Highway 487;

northerly along said highway to Wyoming Highway 220; northeasterly along said highway to Interstate Highway 25; southeasterly along said interstate to Wyoming Highway 211.

- Area 20. Kouba Canyon. Beginning where U.S. Highway 85 crosses the Wyoming South Dakota state line; southerly along said line to the Dewey Road (Weston County Rd. #2); northwesterly along said road to U.S. Highway 85; northerly along said highway to the Wyoming-South Dakota state line.
- Area 21. Encampment River. Beginning where Wyoming Highway 130 crosses the North Platte River in the town of Saratoga; southerly along said highway to Wyoming Highway 230; southeasterly along said highway to the Wyoming-Colorado state line; westerly along said line to the Medicine Bow National Forest boundary near the confluence of Spring Creek and the Little Snake River; westerly and northerly along said boundary to Wyoming Highway 70; northeasterly along said highway to the Sage Creek Road (U.S.F.S. Road 801-Carbon County Road 401); northerly along said road to Sage Creek; easterly down said creek to the North Platte River; southerly up said river to Wyoming Highway 130 in the town of Saratoga.
- Area 22. Dubois Badlands. Beginning where U.S. Highway 287 crosses the Wind River Reservation boundary; westerly along said highway to the Wiggins Fork Road (Fremont County Road 285); northerly along said road to the Shoshone National Forest boundary; easterly along said boundary to the Wind River Reservation boundary; southerly along said boundary to U.S. Highway 287. This includes those areas of the Spence-Moriarity Wildlife Habitat Area east of the East Fork of the Wind River.
- Area 23. Desolation Peak. Beginning where Roaring Fork Creek enters the Green River; easterly up said creek to the Continental Divide; southwesterly along said divide to Hay Pass and the head of the North Fork of Boulder Creek; southwesterly down said creek to the Bridger-Teton National Forest boundary; northwesterly along said boundary to Pine Creek; northerly up said creek to Summit Lake and the head of Trail Creek; northerly down said creek to the Green River; northerly down said river to Roaring Fork Creek.
- Area 24. Big Piney. Beginning at a point where the Bridger-Teton National Forest boundary crosses LaBarge Creek; westerly up said creek to the head of the Greys River; northerly down said river to Deadman Creek; easterly up said creek to the divide between the Greys River and the Hoback River, southerly along said divide to the divide between the Hoback River and the Green River; easterly along said divide to the Bridger-Teton National Forest boundary on Hoback Rim; southerly along said boundary to LaBarge Creek.

Section 7. Mountain Goat Regular Hunting Seasons.

Hunt areas, season dates and limitations.

Hunt		Dates of	f Seasons			
Area	Туре	Opens	Closes	Quota	Licenses	Limitations
1	1	Sep. 1	Oct. 31	14	Limited quota	Any mountain goat (10 residents, 4
						nonresidents)
2	1	Sep. 1	Oct. 31	8	Limited quota	Any mountain goat
3	1	Sep. 1	Oct. 31	6	Limited quota	Any mountain goat (5 residents, 1
		-				nonresident)

Section 8. Special Archery Seasons. Hunt areas listed in this section shall have special archery hunting seasons during the dates and with limitations as specified in this section. Archers shall possess a limited quota mountain goat license in addition to an archery license in order to hunt mountain goat during any special archery season. Archers shall hunt only in the hunt area(s) and for the type of mountain goat as set forth by the limitations for their license as specified in Section 7 of this Chapter.

ľ		Dates o	f Seasons	وتصاصبها للتناف في للألفة بصورتا والأناب والتناف التناف والتناف
	Hunt Area	Opens	Closes	Limitations
ĺ	1, 2, 3	Aug. 15	Aug. 31	Refer to Section 7 of this Chapter

Section 9. Mountain Goat Hunt Area Descriptions.

Area and number.

Area I. Beartooth. Beginning where Wyoming Highway 120 crosses the Wyoming-Montana state line; southerly along said highway to Wyoming Highway 296; northwesterly along said highway to the junction with U.S. Highway 212; northwesterly along said highway to the Wyoming-Montana state line; easterly along said line to Wyoming Highway 120.

Area 2. Palisades. Beginning where the Snake River crosses the Wyoming-Idaho state line; northerly along said line to the Yellowstone National Park boundary; easterly along said boundary to the Caribou-Targhee National Forest- John D. Rockefeller Jr. Memorial Parkway boundary; southerly along said boundary to the Caribou-Targhee National Forest - Grand Teton National Forest-Grand Teton National Park boundary; northerly, easterly and southerly along said boundary to Wyoming Highway 390 west of the Snake River; southerly along said highway to Wyoming Highway 22; easterly along said highway to the Snake River; southerly along said river to the Wyoming-Idaho state line.

Area 3. North Absaroka. Beginning at the junction of U.S. Highway 14-16-20 and Wyoming Highway 120; westerly along U.S. Highway 14-16-20 to the Yellowstone National Park boundary; northerly along said boundary to the Wyoming-Montana state line; easterly along said line to U.S. Highway 212; southeasterly along said highway to the junction with Wyoming Highway 296; southeasterly along said highway to Wyoming Highway 120; southerly along said highway to the junction of Wyoming Highway 120 and U.S. Highway 14-16-20.

WYOMING GAME AND FISH COMMISSION

Richard Klouda, President

Dated: April 22, 2014

# **DRAFT 4-3-14.7**

### WYOMING GAME AND FISH COMMISSION

### **CHAPTER 9**

## BIGHORN SHEEP AND MOUNTAIN GOAT HUNTING SEASONS

**Section 1. Authority.** This regulation is promulgated by authority of W.S. \$23-1-302, \$23-1-703, \$23-2-104 and \$23-3-117.

Section 2. Hunting Seasons Established. There shall be open seasons during 2013 for the hunting of bighorn sheep as set forth in this Chapter and in accordance with Chapter 2, General Hunting-Regulation.

# Section 2. Definitions.

- (a) "Bighorn sheep horns" mean the hollow horn sheaths of male bighorn sheep, either attached to the skull or separated.
- (b) "Plugging" means placement of a permanent metal plug provided and attached by the Wyoming Game and Fish Department.

# Section 3. <u>Bighorn Sheep</u> Regular Hunting Seasons.

(a) Hunt areas, season dates and limitations.

Hunt		Dates of	Seasons	Limited		
Area	Type	Opens	Closes	Quota	License	Limitations
1	1	Sep. 1	Oct. 31	20	Limited quota	Limited quota licenses; any Any ram
						(15 residents, 5 nonresidents)
2	1	Sep. 1	Oct. 31	25	Limited quota	Limited quota licenses, any Any ram
						$(18\underline{19} \text{ residents}, 7\underline{6} \text{ nonresidents})$
3	1	Sep. 1	Oct. 31	40 <u>41</u>	Limited quota	Limited quota licenses; any Any ram
					_	(30 residents, 1011 nonresidents)
4	1	Sep. 1	Oct. 31	<del>20</del> 12	Limited quota	Limited quota licenses; any Any ram
						(159  residents, 53  nonresidents)
5	1	Sep. 1	Oct. 31	<del>57</del> 49	Limited quota	Limited quota licenses; any Any ram
						(43 <u>36</u> residents, 14 <u>13</u> nonresidents)
<u>5</u>	6	Oct. 15	Oct. 31	<u>84</u>	Limited quota	Limited quota licenses; ewe Ewe or
						lamb valid in that portion of Area 5
						within the Greybull River drainage
						of the Washakie Wilderness; also
						valid in the Jack Creek and Pickett
						Creek drainages
6	1	Aug. 15	Oct. 31	2	Limited quota	Limited quota licenses; any Any ram
						(21 residents, 1 nonresident only)
7	1	Sep. 1	Oct. 31	8	Limited quota	Limited quota licenses; any Any
						bighorn sheep
8, 23	1	Sep. 1	Oct. 15	12	Limited quota	Limited quota licenses; any Any ram
9	1	Aug. 15	Oct. 15	4	Limited quota	Limited quota licenses; any Any ram

Hunt		Dates of	Seasons	Limited		
Area	Type	Opens	Closes	Quota	License	Limitations
10	1	Aug. 15	Oct. 15	8	Limited quota	Limited quota licenses; any Any ram
12	1	Sep. 1	Oct. 15	2	Limited quota	Limited quota licenses; any Any ram
						( <del>1 resident, 1 nonresident</del> <u><b>2 residents</b></u> )
17	1	Sep. 1	Oct. 31	1	Limited quota	Limited quota licenses; any Any ram
						(resident only)
<del>18</del>						CLOSED
<u>18, 21</u>	1	<b>Sep. 1</b>	Oct. 31	<u>2</u>	Limited quota	Any ram (2 residents)
19	1	Sep. 1	Oct. 31	8	Limited quota	Limited quota licenses; any Any ram
20	1	Sep. 1	Dec. 31	<u>12</u>	Limited quota	Limited quota licenses; any Any ram
						( <u>2</u> resident <u>s-only</u> )
<del>21</del>						CLOSED
22	1	Sep. 1	Oct. 31	4	Limited quota	Limited quota licenses; any Any ram
22	1	Oct. 1	Oct. 31			Unused Area 22 Type 1 licenses
						also valid in Area 5
24						CLOSED

## Section 4. Special Archery Seasons.

Hunt Areas listed in this Section shall have special archery hunting seasons during the dates specified in this Section. Archers shall possess a limited quota bighorn sheep license in addition to an archery license in order to hunt bighorn sheep during any special archery season. Archers shall only hunt in the Hunt Area(s) and for the sex of bighorn sheep set forth by the limitations of their license as specified in Section 3 of this Chapter.

	Dates of Seasons		
Hunt Area	Opens Closes		Limitations
1-5, 7, 8, 12, <del>17, 19,</del>	1-5, 7, 8, 12, <del>17, 19,</del> Aug. 15 Aug. 31		Refer to Section 3 of this Chapter
<del>20,-22</del> <b>17-23</b>			_
9, 10	Aug. 1	Aug. 14	Refer to Section 3 of this Chapter

#### Section 5. Definitions.

Section 65. Registration and Plugging of Bighorn Sheep Horns and Mountain Goats. Any person harvesting a bighorn sheep or mountain goat in Wyoming shall within fifteen (15) consecutive days following the harvest present the horns attached to the skull plate for registration and plugging. All harvested bighorn sheep shall be plugged. Any person picking up any bighorn sheep horns in Wyoming shall within fifteen (15) consecutive days following the pickup of the horns present the horn or horns for registration, plugging and interstate game tagging. Plugging may be omitted if the Game and Fish-Department determines that the size or condition of the horn prevents proper plugging. Any person taking bighorn sheep horns shall present them in person at one of the following Game and Fish-Department offices, Monday through Friday, excluding legal holidays, 8:00 a.m. – 5:00 p.m. Bighorn sheep horns not originating in Wyoming shall not be plugged.

<sup>(</sup>a) "Bighorn sheep horns" mean the hollow horn sheaths of male bighorn sheep, either attached to the skull or separated.

<sup>(</sup>b) "Plugging" means placement of a permanent metal plug provided and attached by the Wyoming Game and Fish-Department.

Game and Fish Department:					
Headquarters	Cheyenne	1-800-842-1934			
Casper Region	Casper	1-800-233-8544			
Cody Region	Cody	1-800-654-1178			
Green River Region	Green River	1-800-843-8096			
Jackson Region	Jackson	1-800-423-4113			
Lander Region	Lander	1-800-654-7862			
Laramie Region	Laramie	1-800-843-2352			
Pinedale Region	Pinedale	1-800-452-9107			
Sheridan Region	Sheridan	1-800-331-9834			

- (a) The Wyoming Game and Fish-Department may require substantive proof from individuals who do not possess a valid bighorn sheep license and take bighorn sheep horns that the horns were legally acquired. Failure to provide such proof may result in seizure of the horns. Before a person's bighorn sheep horns may be plugged, the person may be required to take a Wyoming Game and Fish-Department enforcement officer to the location where the bighorn sheep horns were acquired. Failure to comply with this request shall be a violation of this regulation and the bighorn sheep horns may be seized.
- (b) No person shall alter, deface or remove a plug placed in a bighorn sheep horn by the Wyoming Game and Fish Department.
- (c) No person shall possess the horn(s) of a bighorn sheep that bears an altered, defaced or counterfeit Wyoming plug or from which the plug has been removed.
- (d) The insertion of a Wyoming plug does not in itself certify that the animal was legally taken or possessed.
- (e) Any person who makes a false statement on the <u>bighorn sheep or mountain goat</u> registration form regarding the date the bighorn sheep was taken or the hunt area in which it was taken shall be in violation of this regulation. Such violation shall be punishable as provided by Title 23, Wyoming Statutes for violation of Commission regulations.

## Section 76. Bighorn Sheep Hunt Area Descriptions.

### (a) Area and Number

- **Area 1. Clark's Fork.** All of the drainage of the Clark's Fork River north of Sunlight Creek and north of the Clark's Fork River below its confluence with Sunlight Creek; and the drainage of Soda Butte Creek outside of Yellowstone National Park.
- **Area 2. Trout Peak.** All of the north drainage of the North Fork of the Shoshone River and north of U.S. Highway 14-16-20 between Pahaska Teepee and the east boundary of Yellowstone National Park; all of the south drainage of the Clark's Fork River south and east of Sunlight Creek and west of Wyoming Highway 120; all of the north drainage of the Shoshone River west of Wyoming Highway 120.
- **Area 3. Wapiti Ridge**. Beginning where U.S. Highway 14-16-20 intersects the east boundary of Yellowstone National Park; easterly down said highway to the North Fork of the Shoshone River; easterly down said river to the South Fork of the Shoshone River at the Buffalo Bill Reservoir; southwesterly up said river to Deer Creek; westerly up said creek to the head of Butte Creek; westerly down said creek to the Thorofare River; westerly down said river to the Yellowstone National Park boundary; easterly then northerly along said boundary to U.S. Highway 14-16-20.
- Area 4. Yount's Peak. Beginning where Deer Creek enters the South Fork of the Shoshone River; southerly up said river to Needle Creek; southerly up said creek to the head of Emerald Creek; southerly down said creek to Wiggins Fork Creek; southerly down said creek to the Wiggins Fork Road (Shoshone National Forest Road 285); southerly down said road to the Shoshone National Forest boundary; westerly then southerly along said boundary to U.S. Highway 287; northwesterly along said highway to the east boundary of Grand Teton National Park; northerly and westerly along said boundary to U.S. Highway 287; northerly along said highway to the south boundary of Yellowstone National Park; easterly along said boundary to the Thorofare River; easterly up said river to Butte Creek; northeasterly up said creek to the head of Deer Creek; easterly down said creek to the South Fork of the Shoshone River.
- **Area 5. Franc's Peak.** Beginning where Needle Creek enters the South Fork of the Shoshone River; northeasterly down said river to the Shoshone River; easterly down said river to Wyoming Highway 120; southeasterly along said highway to the Bighorn River; southerly up said river to the Wind River

Reservation boundary; westerly along said boundary to the Shoshone National Forest boundary; northwesterly, southwesterly, then westerly along said boundary to the Wiggins Fork Road (Shoshone National Forest Road 285); northerly along said road to Wiggins Fork Creek; northerly up said creek to Emerald Creek; northerly up said creek to Needle Creek; northerly down said creek to the South Fork of the Shoshone River; in addition, all non-Indian fee title lands in that portion of Hot Springs County within the exterior boundaries of the Wind River Reservation.

- Area 6. Targhee. Beginning where the Snake River crosses the Wyoming-Idaho state line; northerly along said line to the Yellowstone National Park boundary; easterly along said boundary to the Targhee-John D. Rockefeller Jr. Memorial Parkway boundary; southerly along said boundary to the Targhee Forest-Grand Teton National Park boundary; southerly along said boundary to the Bridger-Teton National Forest-Grand Teton National Park boundary; northerly, easterly and southerly along said boundary to Wyoming Highway 390 west of the Snake River; southerly along said highway to Wyoming Highway 22; easterly along said highway to the Snake River; southerly along said river to the Wyoming-Idaho state line.
- Area 7. Jackson. Beginning at Togwotee Pass on the Continental Divide; southerly along said divide to the Union Pass Road (U.S.F.S. Road 600); westerly along said road to Wagon Creek; southerly down said creek to the Green River; southerly down said river to the Bridger-Teton National Forest boundary; westerly along said boundary to the divide between the Green River and the Hoback River at the Hoback Rim where U.S. Highway 191 crosses the Rim; westerly along said divide to the divide between the Greys River and the Hoback River; northerly along said divide to the divide between the Greys River and Willow Creek; northerly along said divide to the divide between Bailey Creek and Willow Creek (Greyback Ridge); northerly along said divide to the Dry Wash Draw; westerly down said draw to Bailey Creek; northwesterly down said creek to the Snake River; northerly along said river to Wyoming Highway 22; easterly along said highway to U.S. Highway 191; easterly along said highway to the National Elk Refuge boundary at the north end of the town of Jackson; southerly, easterly and northerly along said boundary to U.S. Highway 26-287; easterly along said highway to Togwotee Pass.
- **Area 8. Sheep Mountain.** Beginning where Pine Creek crosses U.S. Highway 191 in the town of Pinedale; northwesterly along said highway to the Green River at Warren Bridge; northerly, easterly and southerly up said river to Trail Creek; southerly up said creek to Summit Lake and the head of Pine Creek; southerly down said creek to U.S. Highway 191.
- **Area 9. Dinwoody.** Beginning where U.S. Highway 287 crosses Torrey Creek; southerly along said highway to the Wind River Reservation boundary; southerly along said boundary to the Continental Divide; northwesterly along said divide to the head of Bomber Creek (East Fork of Torrey Creek); northeasterly down said creek to Torrey Creek; northerly down said creek to U.S. Highway 287.
- **Area 10. Jakey's Fork.** Beginning where Torrey Creek crosses U.S. Highway 287; southwesterly up said creek to Bomber Creek (East Fork of Torrey Creek); southwesterly up said creek to the Continental Divide; northerly along said divide to the head of Roaring Fork Creek; southerly down said creek to the Green River; westerly and southerly down said river to Wagon Creek; northwesterly up said creek to the Union Pass Road (U.S.F.S. Road 600); northerly along said road to the Continental Divide; northwesterly along said divide to U.S. Highway 287; southeasterly along said highway to Torrey Creek.
- **Area 12. Porcupine.** Beginning where U.S. Highway 14A crosses the Big Horn River; northerly down said river to the Wyoming-Montana state line; east along said line to the Sheep Mountain Road (U.S.F.S. Road 11); southerly along said road to the Devils Canyon Road (U.S.F.S. Road 14); southerly along said road to U.S. Highway 14A; westerly along said highway to the Big Horn River.
- **Area 17. Ferris-Seminoe.** Beginning at the city of Rawlins; northerly along U.S. Highway 287 to Wyoming Highway 220; northeasterly along said highway to the Kortes Road (Natrona County Road 407);

southerly along said road to the North Platte River; southerly up said river to Interstate Highway 80; westerly along said highway to the city of Rawlins.

- **Area 18. Douglas Creek.** Beginning where Wyoming Highway 287 crosses the Wyoming-Colorado state line; westerly along said line to Wyoming Highway 230 in Carbon County; northwesterly along said highway to Wyoming Highway 130; northerly along said highway to Interstate Highway 80; easterly along said highway to Wyoming Highway 287 in Laramie; southeasterly along said highway to the Wyoming-Colorado state line.
- Area 19. Laramie Peak. Beginning at the junction of Interstate Highway 25 and Wyoming Highway 211 at the town of Chugwater; southwesterly along Wyoming Highway 211 to the Iron Mountain-Jordan Road (Platte County Road 10-Laramie County Road 106-2), southwesterly along said road to Wyoming Highway 211; southerly along said road to the Fisher Canyon-Rogers Canyon Road (Laramie County Road 228-1 Albany County Road 17) at Horse Creek Station; southwesterly along said road to U.S. Highway 30 at the town of Laramie; northwesterly along said highway to Wyoming Highway 487; northerly along said highway to Wyoming Highway 220; northeasterly along said highway to Interstate Highway 25; southeasterly along said interstate to Wyoming Highway 211.
- **Area 20. Kouba Canyon.** Beginning where U.S. Highway 85 crosses the Wyoming South Dakota state line; southerly along said line to the Dewey Road (Weston County Rd. #2); northwesterly along said road to U.S. Highway 85; northerly along said highway to the Wyoming-South Dakota state line.
- Area 21. Encampment River. Beginning where Wyoming Highway 130 crosses the North Platte River in the town of Saratoga; southerly along said highway to Wyoming Highway 230; southeasterly along said highway to the Wyoming-Colorado state line; westerly along said line to the Medicine Bow National Forest boundary near the confluence of Spring Creek and the Little Snake River; westerly and northerly along said boundary to Wyoming Highway 70; northeasterly along said highway to the Sage Creek Road (U.S.F.S. Road 801-Carbon County Road 401); northerly along said road to Sage Creek; easterly down said creek to the North Platte River; southerly up said river to Wyoming Highway 130 in the town of Saratoga.
- **Area 22. Dubois Badlands**. Beginning where U.S. Highway 287 crosses the Wind River Reservation boundary; westerly along said highway to the Wiggins Fork Road (Fremont County Road 285); northerly along said road to the Shoshone National Forest boundary; easterly along said boundary to the Wind River Reservation boundary; southerly along said boundary to U.S. Highway 287. This includes those areas of the Spence-Moriarity Wildlife Habitat Area east of the East Fork of the Wind River.
- **Area 23. Desolation Peak.** Beginning where Roaring Fork Creek enters the Green River; easterly up said creek to the Continental Divide; southwesterly along said divide to Hay Pass and the head of the North Fork of Boulder Creek; southwesterly down said creek to the Bridger-Teton National Forest boundary; northwesterly along said boundary to Pine Creek; northerly up said creek to Summit Lake and the head of Trail Creek; northerly down said creek to the Green River; northerly down said river to Roaring Fork Creek.
- Area 24. Big Piney. Beginning at a point where the Bridger-Teton National Forest boundary crosses LaBarge Creek; westerly up said creek to the head of the Greys River; northerly down said river to Deadman Creek; easterly up said creek to the divide between the Greys River and the Hoback River, southerly along said divide to the divide between the Hoback River and the Green River; easterly along said divide to the Bridger-Teton National Forest boundary on Hoback Rim; southerly along said boundary to LaBarge Creek.

Section 8. Savings Clause. If any provision of this regulation shall be held to be illegal or unconstitutional, such a ruling shall not affect other provisions of this regulation which can be given effect without the illegal or unconstitutional provision; and, to this end, the provisions of this regulation shall be severable.

## Section 7. Mountain Goat Regular Hunting Seasons.

## Hunt areas, season dates and limitations.

Hunt		Dates of	f Seasons			
Area	<b>Type</b>	<b>Opens</b>	Closes	Quota	Licenses	<u>Limitations</u>
1	<u>1</u>	Sep. 1	Oct. 31	<u>14</u>	Limited quota	Any mountain goat (10 residents, 4
	_					nonresidents)
2	1	Sep. 1	Oct. 31	8	Limited quota	Any mountain goat
3	1	Sep. 1	Oct. 31	<u>6</u>	Limited quota	Any mountain goat (5 residents, 1
-	_	· · · · · · · · · · · · · · · · · · ·		_		nonresident)

Section 8. Special Archery Seasons. Hunt areas listed in this section shall have special archery hunting seasons during the dates and with limitations as specified in this section. Archers shall possess a limited quota mountain goat license in addition to an archery license in order to hunt mountain goat during any special archery season. Archers shall hunt only in the hunt area(s) and for the type of mountain goat as set forth by the limitations for their license as specified in Section 7 of this Chapter.

	Dates of Seasons		
Hunt Area	<u>Opens</u>	Closes	<u>Limitations</u>
1, 2, 3	Aug. 15	Aug. 31	Refer to Section 7 of this Chapter

#### Section 9. Mountain Goat Hunt Area Descriptions.

## Area and Number.

Area 1. Beartooth. Beginning where Wyoming Highway 120 crosses the Wyoming-Montana state line; southerly along said highway to Wyoming Highway 296; northwesterly along said highway to the junction with U.S. Highway 212; northwesterly along said highway to the Wyoming-Montana state line; easterly along said line to Wyoming Highway 120.

Area 2. Palisades. Beginning where the Snake River crosses the Wyoming-Idaho state line; northerly along said line to the Yellowstone National Park boundary; easterly along said boundary to the Caribou-Targhee National Forest- John D. Rockefeller Jr. Memorial Parkway boundary; southerly along said boundary to the Caribou-Targhee National Forest - Grand Teton National Forest-Grand Teton National Park boundary; northerly, easterly and southerly along said boundary to Wyoming Highway 390 west of the Snake River; southerly along said highway to Wyoming Highway 22; easterly along said highway to the Snake River; southerly along said river to the Wyoming-Idaho state line.

Area 3. North Absaroka. Beginning at the junction of U.S. Highway 14-16-20 and Wyoming Highway 120; westerly along U.S. Highway 14-16-20 to the Yellowstone National Park boundary; northerly along said boundary to the Wyoming-Montana state line; easterly along said line to U.S. Highway 212; southeasterly along said highway to the junction with Wyoming Highway 296; southeasterly along said highway to Wyoming Highway 120; southerly along said highway to the junction of Wyoming Highway 120 and U.S. Highway 14-16-20.

WYOMING GAME AND FISH COMMISSION

By:	
	Mike HealyRichard Klouda, President

Dated: April 25, 2013 22, 2014

#### WYOMING GAME AND FISH COMMISSION

#### CHAPTER 11

### UPLAND GAME BIRD AND SMALL GAME HUNTING SEASONS

Section 1. Authority. This regulation is promulgated by authority of W.S. §23-1-302 and §23-2-105(d).

### Section 2. Hunting Regulations.

- (a) Bag and Possession Limit. Only one (1) daily bag limit of upland game birds and small game may be taken per day regardless of the number of hunt areas hunted in a single day. When hunting more than one (1) hunt area, a person's daily and possession limits shall be equal to, but shall not exceed, the largest daily and possession limit prescribed for any one (1) of the specified hunt areas in which the hunting and possession occurs.
- (b) Evidence of Sex and Species. Excluding pheasants, one fully-feathered wing shall remain naturally attached to the carcass of any upland game bird in the field and during transportation. Evidence of sex and species shall be retained on each pheasant harvested. The feathered head, feathered wing or foot shall remain naturally attached to the carcass of a pheasant in the field and during transportation.
- (c) Nontoxic Shot. Nontoxic shot shall be required for hunting upland game birds and small game on all of the lands in the Springer and Table Mountain Wildlife Habitat Management Areas and on all national wildlife refuges open for hunting. No person shall possess shot shells loaded with shot other than nontoxic shot while hunting upland game birds or small game on all lands in the Springer and Table Mountain Wildlife Habitat Management Areas, and on national wildlife refuges.
- (d) Required Clothing. Any person hunting pheasants within the boundaries of any Wyoming Game and Fish Commission Wildlife Habitat Management Area, or on Bureau of Reclamation Withdrawal lands bordering and including Glendo State Park, shall wear in a visible manner at least one (1) outer garment of fluorescent orange color which shall include a hat, shirt, jacket, coat, vest or sweater.

## Section 3. Upland Game Bird Hunting Seasons.

(a) Sage Grouse Hunt Areas, Season Dates, Bag Limits and Limitations.

Dates of Seasons		Ba	g Limit		
Hunt Area	Opens	Closes	Daily	Possession	Limitations
I =	Sep. 20	Sep. 30	2	4	Any sage grouse
2, 3					CLOSED
4	Sep. 20	Sep. 22	2	4	Any sage grouse

#### (i) Sage Grouse Hunt Area Descriptions.

Area 1. Includes all of Big Horn, Fremont, Hot Springs, Park, Sweetwater, Uinta and Washakie counties, as well as that portion of Albany County north of U.S. Highway 30-287 and west of the Fetterman Road (Albany County Road 61), that portion of Converse County south and west of the Balsh Road (U.S.F.S. Road 660), all of Carbon County except that portion east of the Medicine Bow River and South of U.S. Highway 30-287, all of Lincoln and Sublette counties except those portions of the Snake River drainage, and all of Natrona County except that portion east of Interstate Highway 25. Area I also excludes that portion of Natrona County south of 1-25 in the Muddy Creek drainage.

Area 2. The entire state of Wyoming excluding the lands described in Areas 1, 3 and 4.

Area 3. All lands in the Snake River drainage within Lincoln, Sublette and Teton counties.

Area 4. Beginning at the intersection of the Sheridan-Big Horn County line with the Wyoming-Montana state line; easterly along said state line to the Rocky Point Road in Crook County; southerly along said road to the "D" Road; southerly along said road to Interstate Highway 90; easterly along said highway to U.S. Highway 16 at Moorcroft; southeasterly along said highway to U.S. Highway 85 at Newcastle; southerly along said highway to the Weston-Niobrara-Campbell-Converse-Natrona-Johnson County lines; westerly along said county lines to the Washakie-Johnson-Big-Horn-Sheridan County lines; northerly then northwesterly along said county lines to the Wyoming-Montana state line.

(b) Blue Grouse Hunt Areas, Season Dates, Bag Limit and Limitations.

	Date of Seasons		Bag I	imit	
Hunt Area	Opens	Closes	Daily	Possession	Limitations
1	Sep. 1	Nov. 30	3	9	Any blue grouse

(i) Blue Grouse Hunt Area Description.

Area 1. The entire state of Wyoming.

(c) Ruffed Grouse Hunt Areas, Season Dates, Bag Limits and Limitations.

	Date of Seasons		Bag	Limit	
Hunt Area	Opens	Closes	Daily	Possession	Limitations
1	Sep. I	Nov. 30	3	9	Any ruffed grouse

(i) Ruffed Grouse Hunt Area Description.

Area I. The entire state of Wyoming.

(d) Partridge Hunt Areas, Season Dates, Bag Limit and Limitations.

CHUKAR PARTRIDGE								
Dates of Seasons Bag Limit								
Hunt Area	Opens	Closes	Daily	Possession	Limitations			
1	Oct. 1	Jan. 31	5 chukar partridge	15 chukar partridge	Any chukar partridge			

			GRAY PAR	TRIDGE	
	Dates	of Seasons	Ba	ng Limit	
Hunt Area	Opens	Closes	Daily	Possession	Limitations
I	Oct. I	Jan. 31	5 gray partridge	15 gray partridge	Any gray partridge

(i) Partridge Hunt Area Description.

# Area 1. The entire state of Wyoming.

(e) Sharp-Tailed Grouse Hunt Areas, Season Dates, Bag Limit and Limitations.

	Dates of Seasons		Bag	Limit		
Hunt Area	Opens	Closes	Daily	Possession	Limitations	
1	Sep. 1	Dec. 31	3	9	Any sharp-tailed grouse	

(i) Sharp-Tailed Grouse Hunt Area Description.

Area 1. That portion of Wyoming east of the Continental Divide.

# (f) Pheasant Hunt Areas, Season Dates, Bag Limit and Limitations.

Hunt Area	Dates of Seasons		Ī	Limit Daily		Shooting Hours	
	Opens	Closes		session	Limitations	Start	End
1	Nov. 1	Dec. 31	3	9	Male pheasant only	½ hour before Sunrise	Sunset
2	Nov. 1	Dec. 7	2	6	Any pheasant (Youth Hunt-Refer to Section 7)	8:00 a.m.	4:00 p.m.
2	Dec. 8	Dec. 31	2	6	Male pheasant only	8:00 a.m.	4:00 p.m.
5	Nov. 1	Dec. 31	3	9	Male pheasant only except that portion of Area 5 north of the Shoshone River and west of the Yellowtail Reservoir shall be open for any pheasant (Youth Hunt-Refer to Section 7)	Veterans Day (State Observed Holiday), Thanks- giving Day, Christmas Day, and Weekend Days ½ hour before Sunrise	Sunset
						Week Days 11:00 a.m.	Sunset
7	Nov. 1	Dec. 31	3	9	Male pheasant only	½ hour before Sunrise Table Mount	Sunset
						Tuble Modile	am min
						½ hour before Sunrise	4:00 p.m.
8	Oct. 16	Oct. 31	3	Season Limit 3	Any pheasant (Springer permits) Refer to Section 5	8:00 a.m.	4:00 p.m.
8	Nov. I	Nov. 21	3	9	Any pheasant	8:00 a.m.	4:00 p.m.
9	Nov. 1	Dec. 31	3	9	Any pheasant (Glendo permits) Refer to Section 6	8:00 a.m.	4:00 p.m.
11	Nov. 1	Dec. 31	3	9	Any pheasant	½ hour before Sunrise	Sunset

# (i) Pheasant Hunt Area Descriptions.

Area I. All of Fremont County, excluding the Ocean Lake Wildlife Habitat Management Area surrounding Ocean Lake and excluding the Sand Mesa Wildlife Habitat Management Area east of the Bass Lake Road. All of Sheridan, Johnson, Park, Washakie and Hot Springs counties, and all of Big Horn County excluding lands in the Yellowtail Wildlife Habitat Management Area north of U.S. Highway 14A.

- Area 2. All lands included in the Ocean Lake Wildlife Habitat Management Area surrounding Ocean Lake and all lands included in the Sand Mesa Wildlife Habitat Management Area east of the Bass Lake Road.
- Area 5. All of the lands included in the Yellowtail Wildlife Habitat Management Area north of U.S. Highway 14A.
  - Area 7. All of Goshen County excluding Hunt Area 8.
- Area 8. All of the lands included in the Springer/Bump-Sullivan Wildlife Habitat Management Area.
- Area 9. All Bureau of Reclamation Withdrawal lands bordering and including Glendo State Park and the adjoining Department Private Lands/Public Wildlife Walk-in Area.
- Area 11. The entire State of Wyoming excluding the lands described in Areas 1, 2, 5, 7, 8 and 9.
  - (ii) Closed Areas.
- (A) The Ocean Lake Wildlife Habitat Management Area in Fremont County shall be closed during the period of December 15 through March 10 to all human presence within one-half (1/2) mile of the aerator on the ice and as marked by signs on Wyoming Game and Fish Commission lands around the aerator. Wyoming Game and Fish Department administrative access shall be allowed during this period.
- (B) The Downar Bird Farm and Springer Headquarters in Goshen County shall be closed to pheasant hunting as marked by signs.
- (C) Pond Number I and adjacent lands on the Table Mountain Wildlife Habitat Management Area in Goshen County, as marked by colored signs and posts, shall be closed to pheasant hunting beginning November 21.
- (D) The Sheridan Bird Farm in Sheridan County shall be closed to pheasant hunting, except during hunts sponsored and supervised by the Wyoming Game and Fish Department.
- Section 4. Pheasant Special Management Permit. A pheasant special management permit shall be required of any person, except those exempted in this section, who participates in the hunting of pheasants in those areas listed in subsection (a) of this section. Owners of lands enrolled in the Private Lands/Public Wildlife Walk-In Access Program, and members of their immediate families (landowner's spouse, parents, grandparents, or lineal descendants and their spouses) are exempt from the requirement to obtain a pheasant special management permit when they are hunting pheasants on the deeded land of the landowner. The pheasant special management permit shall be in possession of any person while hunting pheasants, and shall be immediately produced for inspection upon request from any authorized Department representative. Any person purchasing a pheasant special management permit for the purpose set forth in this section shall validate the permit by signing that person's name in ink across the face of the permit. Hunters who acquire a pheasant special management permit through the Electronic Licensing Service (ELS) shall not be required to meet the signature provision of this section. The permit shall be available at Headquarters, Department Regional Offices and designated license selling agents.
- (a) Special Management Permit Areas. A pheasant special management permit shall be required to hunt pheasants in the areas listed in this subsection:
  - (i) Bud Love Wildlife Habitat Management Area in Johnson County.

- (ii) Glendo State Park; including all Bureau of Reclamation Withdrawal lands bordering the Park and the adjoining Department Private Lands/Public Wildlife Walk-In Area in Platte County.
  - (iii) Ocean lake Wildlife Habitat Management Area in Fremont County.
- (iv) Springer Wildlife Habitat Management Area, excluding any private lands included within the Yellowtail Wildlife Habitat Management Area, in Bighorn County.
  - (v) Table Mountain Wildlife Habitat Management Area in Goshen County.
- (vi) Yellowtail Wildlife Habitat Management Area, excluding any private lands included within the Yellowtail Wildlife Habitat Management Area, in Bighorn County.
- (vii) All lands in the Sand Mesa Wildlife Habitat Management Area east of the Bass Lake Road in Fremont County.
- (viii) All lands opened to the hunting of pheasants that are enrolled in the Department's Private Lands/Public Wildlife Walk-In Access Program, excluding Walk-In Access Areas in Big Horn, Fremont, Hot Springs, Park and Washakie counties on which pheasants are not released by the Department.
  - (ix) All State lands in Johnson and Sheridan counties.
- Section 5. Springer Permit Pheasant Season. In order to participate in this season, a person shall possess and present upon request a valid Springer permit, a valid bird license and conservation stamp (unless otherwise exempted by state statute) and a pheasant special management permit. Persons born on or after January 1, 1966, shall possess and present upon request a hunter safety certificate. The Springer permit shall only be valid for the day printed on the permit by the Department. There shall be a Springer permit pheasant season in Hunt Area 8 beginning October 16 through October 31.
- (a) Application for Springer Permits. Applications shall be submitted through the ELS beginning August 15 and shall be accepted until 12:00 midnight September 15. A drawing shall be utilized to determine successful applicants. Only youths may apply for Springer permits for youth only hunt days as set forth in Section 5 (c) of this Chapter. A drawing shall be utilized to determine successful applicants. A person shall only submit a single application. Successful applicants shall be notified by mail of their hunting date and furnished a set of special instructions.
- (b) Issuance of Springer Permits. A maximum of one hundred twenty (120) permits shall be issued to successful applicants in the drawing for each day of the Springer permit pheasant season. A maximum of one hundred twenty (120) hunters shall be allowed to hunt at any one time during the Springer permit pheasant season. When a hunter checks out of the Springer Check Station, the Department may issue a permit to another person at the check station. If all one hundred twenty (120) permits for a single day have not been issued by the Department, or if the check station attendants are advised that a permitted hunter will not participate, the Department may issue a permit to another person at the check station on a first-come, first-served basis, not to exceed a maximum of one hundred twenty (120) permitted hunters. Permitted hunters may begin hunting at 8:00 a.m. Hunters who are issued permits through the drawing must check in at the check station by 9:00 a.m. on the date their permit is valid. Permits that are unclaimed after 9:00 a.m. shall be issued to other hunters on a first-come, first-served basis.
- (c) Youth Only Hunt Days. Only youths shall be allowed to take pheasants on the youth hunt days. Youths under the age of fourteen (14) shall be accompanied by an adult. No adult shall take any pheasant during the youth only hunt days. The youth only hunt days are October 18 and October 26.

- (d) Springer Check Station. The Springer Check Station is located one and one-quarter (1-1/4) miles west of U.S. Highway 85 on the south boundary of the Springer Wildlife Habitat Management Area. The hours of operation of the check station shall be from 7:00 a.m. to 4:30 p.m. daily during the Springer permit pheasant season. Persons participating in the Springer permit pheasant season shall check in at the check station prior to hunting. Prior to leaving the Springer permit pheasant area, each hunter shall check out at the check station by 4:30 p.m. on the same day that the hunter registered and shall accurately report all harvested pheasants and return all special hunt materials to the check station.
- (e) Parking Assignment. Parking lot assignments and tags shall be issued by the Department for each vehicle utilized by hunters. Parking lot tags shall be displayed in a visible manner in each vehicle. All vehicles shall be parked in assigned parking lots.

Section 6. Glendo Permit Pheasant Season. Glendo permits shall be required to hunt pheasants in Hunt Area 9 on each Friday, Saturday and Monday during the open season in November. Glendo permits are not required to hunt pheasants in Hunt Area 9 on other days during the open season. A person shall possess and present upon request a valid Glendo permit (on those days required), a valid bird license, a pheasant special management permit and conservation stamp (unless otherwise exempted by state statute).

- (a) Youth Only Hunt Days. Youth only hunt days shall be November 2, 9, 16, 23 and 30. Only youths shall be allowed to take pheasants on youth hunt days. Youths under the age of fourteen (14) shall be accompanied by an adult. No adult shall take any pheasant during the youth only hunt days. No Glendo permit is required for youths to hunt on youth only hunt days.
- (b) Application for Glendo Permits. Applications shall be submitted through the ELS beginning August 15 and shall be accepted until 12:00 midnight September 15. A drawing shall be utilized to determine successful applicants. A person shall only submit a single application. No person shall apply for and receive more than one (1) Glendo permit in a calendar year. Successful applicants shall be notified by mail of their hunting date and furnished a set of special instructions.
- (c) Issuance of Glendo Permits. A maximum of sixty (60) permits shall be issued in the drawing for each day a permit is required. The Glendo permit shall only be valid for the day printed on the permit by the Department.

Section 7. Sand Mesa and Yellowtail Habitat Areas Youth Pheasant Hunt. The youth only hunt day is November 15. Only youths shall be allowed to take pheasants on this date. Youths under the age of fourteen (14) shall be accompanied by an adult. No adults shall take any pheasant during the youth only hunt day, except as provided in this section. The youth hunt shall take place on all lands included in the Sand Mesa Wildlife Habitat Area east of the Bass Lake Road, and all lands included in the Yellowtail Wildlife Habitat Area north of the Shoshone River.

Section 8. Small Game Hunting Seasons. Small Game Species, Seasons Dates, Bag Limits and Limitations.

	Dates of Seasons		Ba	g Limit	
Species	Opens	Closes	Daily	Possession	Limitations
Cottontail Rabbit	Sep. I	Mar. I	10	20	Any cottontail rabbit
Snowshoe Hare	Sep. 1	Mar. 1	4	8	Any snowshoe hare
Red, Gray and Fox Squirrel	Sep. 1	Mar. 1	10	20	Any red, gray or fox squirrel

(i) Small Game Hunt Area Description.

Area 1. The entire state of Wyoming.

Section 9. Archery Regulations. Upland game birds and small game may be taken with archery equipment in accordance with Section 3 and Section 8 of this Chapter.

## Section 10. Upland Game Bird and Small Game Falconry Seasons.

- (a) Upland Game Birds may be taken with falcons in accordance with Section 3 of this Chapter. Persons hunting with falcons may take any pheasant.
- (b) The falconry season shall open September 1 and close March 1 in those hunt areas listed in Section 3 of this Chapter and Subsection 10(c) of this Chapter.
  - (c) Closed Areas.

Pheasant Hunt Area	Limitations
8, 9	Closed to falconry hunting

- (d) The upland game bird daily and possession limit, except for sage grouse, shall be as set forth in Section 3 of this Chapter. The daily bag limit shall be one (1) sage grouse and the possession limit shall be two (2) sage grouse.
- (e) Persons taking sage grouse with falcons shall respond to Wyoming Game and Fish Department surveys requesting harvest information.
- (f) Small game animals may be taken with falcons in accordance with the open seasons in the table below.

754 - 255 TT	Dates of Seasons		Ba	g Limit	La Viene de la Time	
Species	Opens	Closes	Daily	Possession	Limitations	
Cottontail Rabbit	Sep. 1	Mar. 1	10	20	Any cottontail rabbit	
	Mar. 2	Aug. 31	1	2	Any cottontail rabbit	
Snowshoe Hare	Sep. 1	Mar. 1	10	20	Any snowshoe hare	
	Mar. 2	Aug. 31	1	2	Any snowshoe hare	
Red, Gray and Fox Squirrel	Sep. I	Mar. I	10	20	Any red, gray or fox squirrel	
	Mar. 2	Aug. 31	1	2	Any red, gray or fox squirrel	

WYOMING GAME AND FISH COMMISSION

Richard Klouda, President

Dated: April 22, 2014

### **DRAFT 4-21-14.8**

#### WYOMING GAME AND FISH COMMISSION

## **CHAPTER 11**

# SAGE GROUSE HUNTING SEASONS UPLAND GAME BIRD AND SMALL GAME HUNTING SEASONS

**Section 1. Authority.** This regulation is promulgated by authority of W.S. §23-1-302 and §23-2-105(d).

Section 2. Hunting Seasons Established. There shall be open seasons for the hunting of sage grouse as set forth in this Chapter, and in accordance with Chapter 2, General Hunting Regulation. This regulation shall remain in effect until modified or repealed by the Commission.

## **Section 2. Hunting Regulations.**

- (a) Bag and Possession Limit. Only one (1) daily bag limit of upland game birds and small game may be taken per day regardless of the number of hunt areas hunted in a single day. When hunting more than one (1) hunt area, a person's daily and possession limits shall be equal to, but shall not exceed, the largest daily and possession limit prescribed for any one (1) of the specified hunt areas in which the hunting and possession occurs.
- (b) Evidence of Sex and Species. Excluding pheasants, one fully-feathered wing shall remain naturally attached to the carcass of any upland game bird in the field and during transportation. Evidence of sex and species shall be retained on each pheasant harvested. The feathered head, feathered wing or foot shall remain naturally attached to the carcass of a pheasant in the field and during transportation.
- (c) Nontoxic Shot. Nontoxic shot shall be required for hunting upland game birds and small game on all of the lands in the Springer and Table Mountain Wildlife Habitat Management Areas and on all national wildlife refuges open for hunting. No person shall possess shot shells loaded with shot other than nontoxic shot while hunting upland game birds or small game on all lands in the Springer and Table Mountain Wildlife Habitat Management Areas, and on national wildlife refuges.
- (d) Required Clothing. Any person hunting pheasants within the boundaries of any Wyoming Game and Fish Commission Wildlife Habitat Management Area, or on Bureau of Reclamation Withdrawal lands bordering and including Glendo State Park, shall wear in a visible manner at least one (1) outer garment of fluorescent orange color which shall include a hat, shirt, jacket, coat, vest or sweater.
- Section 3. Definitions. For the purpose of this regulation, definitions shall be as set forth in Title-23, Wyoming Statutes, and the Commission also adopts the following definitions:
- (a) "Daily bag limit" means the maximum number of sage grouse that may be legally taken in a single day.
- (b) "Nontoxic shot" means steel or any other federally approved nontoxic shot.
- (c) "Possession limit" means the maximum number of sage grouse that may be legally in possession. Sage grouse in transit or storage shall be considered in possession.

## Section 3. Upland Game Bird Hunting Seasons.

## (a) Sage Grouse Hunt Areas, Season Dates, Bag Limits and Limitations.

	Dates of Seasons		Bag	Limit	
Hunt Area	Opens	Closes	Daily	Possession	Limitations
1	Sep. 2120	Sep. 30	2	4	Any sage grouse
2, 3					CLOSED
4	Sep. 2120	Sep. <del>23</del> 22	2	4	Any sage grouse

## (i) Sage Grouse Hunt Area Descriptions.

and 4.

counties.

Area 1. Includes all of Big Horn, Fremont, Hot Springs, Park, Sweetwater, Uinta and Washakie counties, as well as that portion of Albany County north of U.S. Highway 30-287 and west of the Fetterman Road (Albany County Road 61), that portion of Converse County south and west of the Balsh Road (U.S.F.S. Road 660), all of Carbon County except that portion east of the Medicine Bow River and South of U.S. Highway 30-287, all of Lincoln and Sublette counties except those portions of the Snake River drainage, and all of Natrona County except that portion east of Interstate Highway 25. Area 1 also excludes that portion of Natrona County south of I-25 in the Muddy Creek drainage.

Area 2. The entire state of Wyoming excluding the lands described in Areas 1, 3

Area 3. All lands in the Snake River drainage within Lincoln, Sublette and Teton

Area 4. Beginning at the intersection of the Sheridan-Big Horn County line with the Wyoming-Montana state line; easterly along said state line to the Rocky Point Road in Crook County; southerly along said road to the "D" Road; southerly along said road to Interstate Highway 90; easterly along said highway to U.S. Highway 16 at Moorcroft; southeasterly along said highway to U.S. Highway 85 at Newcastle; southerly along said highway to the Weston-Niobrara-Campbell-Converse-Natrona-Johnson County lines; westerly along said county lines to the Washakie-Johnson-Big-Horn-Sheridan County lines; northerly then northwesterly along said county lines to the Wyoming-Montana state line.

## (b) Blue Grouse Hunt Areas, Season Dates, Bag Limit and Limitations.

	Date of Seasons		Bag I	<u>imit</u>	
<u>Hunt Area</u>	<b>Opens</b>	Closes	<u>Daily</u>	<b>Possession</b>	<u>Limitations</u>
1	Sep. 1	Nov. 30	<u>3</u>	9	Any blue grouse

#### (i) Blue Grouse Hunt Area Description.

# **Area 1. The entire state of Wyoming.**

## (c) Ruffed Grouse Hunt Areas, Season Dates, Bag Limits and Limitations.

	Date of Seasons		Bag l	<u>Limit</u>	
<b>Hunt Area</b>	<b>Opens</b>	Closes	<b>Daily</b>	Possession	<u>Limitations</u>

## (i) Ruffed Grouse Hunt Area Description.

# Area 1. The entire state of Wyoming.

# (d) Partridge Hunt Areas, Season Dates, Bag Limit and Limitations.

<u>CHUKAR PARTRIDGE</u>								
	Dates of Seasons Bag Limit							
<b>Hunt Area</b>	<b>Opens</b>	Closes	<u>Daily</u>	Possession	<u>Limitations</u>			
1	Oct. 1	Jan. 31	5 chukar	15 chukar	Any chukar partridge			
			partridge	partridge				

GRAY PARTRIDGE							
	Dates of Seasons Bag Limit						
<b>Hunt Area</b>	Opens	Closes	<b>Daily</b>	Possession	<u>Limitations</u>		
1	Oct. 1	Jan. 31	5 gray	15 gray	Any gray partridge		
			<u>partridge</u>	<u>partridge</u>			

## (i) Partridge Hunt Area Description.

# Area 1. The entire state of Wyoming.

# (e) Sharp-Tailed Grouse Hunt Areas, Season Dates, Bag Limit and Limitations.

	Dates of Seasons		Bag L	<u>imit</u>	
<u>Hunt Area</u>	<b>Opens</b>	Closes	<u>Daily</u>	<b>Possession</b>	<u>Limitations</u>
1	<u>Sep. 1</u>	Dec. 31	<u>3</u>	9	Any sharp-tailed grouse

# (i) Sharp-Tailed Grouse Hunt Area Description.

# Area 1. That portion of Wyoming east of the Continental Divide

# (f) Pheasant Hunt Areas, Season Dates, Bag Limit and Limitations.

Hunt	Dates of Seasons		Bag Limit			<b>Shooting Hours</b>	
Area	<u>Opens</u>	Closes	<b>Daily</b>	Possession	<u>Limitations</u>	Start	End
1	Nov. 1	Dec. 31	3	<u>9</u>	Male pheasant only	½ hour before Sunrise	Sunset
2	<u>Nov. 1</u>	<u>Dec. 7</u>	2	<u>6</u>	Any pheasant (Youth Hunt-Refer to Section 7)	8:00 a.m.	4:00 p.m.
2	Dec. 8	Dec. 31	2	6	Male pheasant only	8:00 a.m.	4:00 p.m.

5	Nov. 1	<u>Dec. 31</u>	3	2	Male pheasant only except that portion of Area 5 north of the Shoshone River and west of the Yellowtail Reservoir shall be open for any pheasant (Youth Hunt-Refer to Section 7)	Veterans Day (State Observed Holiday), Thanks- giving Day, Christma s Day, and Weekend Days ½ hour before Sunrise Week Days 11:00 a.m.	<u>Sunset</u>
7	<u>Nov. 1</u>	<u>Dec. 31</u>	<u>3</u>	<u>9</u>	Male pheasant only	1/2 hour before Sunrise Table Mou WHMA	4:00 p.m.
8	Oct. 16	Oct. 31	<u>3</u>	Season Limit 3	Any pheasant (Springer permits) Refer to Section 5	8:00 a.m.	4:00 p.m.
8	Nov. 1	Nov. 21	3	9	Any pheasant	8:00 a.m.	4:00 p.m.
9	Nov. 1	Dec. 31	3	9	Any pheasant (Glendo permits) Refer to Section 6	8:00 a.m.	4:00 p.m.
<u>11</u>	<u>Nov. 1</u>	<u>Dec. 31</u>	<u>3</u>	<u>9</u>	Any pheasant	1/2 hour before Sunrise	Sunset

# (i) Pheasant Hunt Area Descriptions.

Area 1. All of Fremont County, excluding the Ocean Lake Wildlife Habitat

Management Area surrounding Ocean Lake and excluding the Sand Mesa Wildlife Habitat

Management Area east of the Bass Lake Road. All of Sheridan, Johnson, Park, Washakie and Hot

Springs counties, and all of Big Horn County excluding lands in the Yellowtail Wildlife Habitat

Management Area north of U.S. Highway 14A.

Area 2. All lands included in the Ocean Lake Wildlife Habitat Management Area surrounding Ocean Lake and all lands included in the Sand Mesa Wildlife Habitat Management Area east of the Bass Lake Road.

Area 5. All of the lands included in the Yellowtail Wildlife Habitat Management Area north of U.S. Highway 14A.

Area 7. All of Goshen County excluding Hunt Area 8.

Area 8. All of the lands included in the Springer/Bump-Sullivan Wildlife Habitat Management Area.

Area 9. All Bureau of Reclamation Withdrawal lands bordering and including Glendo State Park and the adjoining Department Private Lands/Public Wildlife Walk-in Area.

Area 11. The entire State of Wyoming excluding the lands described in Areas 1, 2, 5, 7, 8 and 9.

#### (ii) Closed Areas.

(A) The Ocean Lake Wildlife Habitat Management Area in Fremont
County shall be closed during the period of December 15 through March 10 to all human presence
within one-half (1/2) mile of the aerator on the ice and as marked by signs on Wyoming Game and
Fish Commission lands around the aerator. Wyoming Game and Fish Department administrative
access shall be allowed during this period.

(B) The Downar Bird Farm and Springer Headquarters in Goshen County shall be closed to pheasant hunting as marked by signs.

(C) Pond Number 1 and adjacent lands on the Table Mountain Wildlife
Habitat Management Area in Goshen County, as marked by colored signs and posts, shall be closed
to pheasant hunting beginning November 21.

(D) The Sheridan Bird Farm in Sheridan County shall be closed to pheasant hunting, except during hunts sponsored and supervised by the Wyoming Game and Fish Department.

#### Section 4. Hunting Regulations.

- (a) Shooting Hours. Shooting hours for the hunting of sage grouse shall be one half (1/2) hour-before sunrise to sunset.
- (b) Nontoxic shot shall be required for hunting sage grouse on all national wildlife refuges openfor hunting. No person shall possess shot shells loaded with shot other than nontoxic shot while hunting sage grouse on national wildlife refuges.
  - (c) Hunt areas, season dates, bag limit and limitations.

Section 4. Pheasant Special Management Permit. A pheasant special management permit shall be required of any person, except those exempted in this section, who participates in the hunting of pheasants in those areas listed in subsection (a) of this section. Owners of lands enrolled in the Private Lands/Public Wildlife Walk-In Access Program, and members of their immediate families (landowner's spouse, parents, grandparents, or lineal descendants and their spouses) are exempt from the requirement to obtain a pheasant special management permit when they are

hunting pheasants on the deeded land of the landowner. The pheasant special management permit shall be in possession of any person while hunting pheasants, and shall be immediately produced for inspection upon request from any authorized Department representative. Any person purchasing a pheasant special management permit for the purpose set forth in this section shall validate the permit by signing that person's name in ink across the face of the permit. Hunters who acquire a pheasant special management permit through the Electronic Licensing Service (ELS) shall not be required to meet the signature provision of this section. The permit shall be available at Headquarters, Department Regional Offices and designated license selling agents.

- (a) Special Management Permit Areas. A pheasant special management permit shall be required to hunt pheasants in the areas listed in this subsection:
  - (i) Bud Love Wildlife Habitat Management Area in Johnson County.
- (ii) Glendo State Park; including all Bureau of Reclamation Withdrawal lands bordering the Park and the adjoining Department Private Lands/Public Wildlife Walk-In Area in Platte County.
  - (iii) Ocean Lake Wildlife Habitat Management Area in Fremont County.
- (iv) Springer Wildlife Habitat Management Area, excluding any private lands included within the Yellowtail Wildlife Habitat Management Area, in Bighorn County.
  - (v) Table Mountain Wildlife Habitat Management Area in Goshen County.
- (vi) Yellowtail Wildlife Habitat Management Area, excluding any private lands included within the Yellowtail Wildlife Habitat Management Area, in Bighorn County.
- (vii) All lands in the Sand Mesa Wildlife Habitat Management Area east of the Bass Lake Road in Fremont County.
- (viii) All lands opened to the hunting of pheasants that are enrolled in the Department's Private Lands/Public Wildlife Walk-In Access Program, excluding Walk-In Access Areas in Big Horn, Fremont, Hot Springs, Park and Washakie counties on which pheasants are not released by the Department.
  - (ix) All State lands in Johnson and Sheridan counties.

#### Section 5. Archery Regulations.

- (a) Sage grouse may be taken with archery equipment in accordance with Section 4 of this-Chapter.
- Section 5. Springer Permit Pheasant Season. In order to participate in this season, a person shall possess and present upon request a valid Springer permit, a valid bird license and conservation stamp (unless otherwise exempted by state statute) and a pheasant special management permit.

  Persons born on or after January 1, 1966, shall possess and present upon request a hunter safety certificate. The Springer permit shall only be valid for the day printed on the permit by the Department. There shall be a Springer permit pheasant season in Hunt Area 8 beginning October 16 through October 31.
- (a) Application for Springer Permits. Applications shall be submitted through the ELS beginning August 15 and shall be accepted until 12:00 midnight September 15. A drawing shall be utilized to determine successful applicants. Only youths may apply for Springer permits for youth

only hunt days as set forth in Section 5 (c) of this Chapter. A drawing shall be utilized to determine successful applicants. A person shall only submit a single application. Successful applicants shall be notified by mail of their hunting date and furnished a set of special instructions.

- (b) Issuance of Springer Permits. A maximum of one hundred twenty (120) permits shall be issued to successful applicants in the drawing for each day of the Springer permit pheasant season. A maximum of one hundred twenty (120) hunters shall be allowed to hunt at any one time during the Springer permit pheasant season. When a hunter checks out of the Springer Check Station, the Department may issue a permit to another person at the check station. If all one hundred twenty (120) permits for a single day have not been issued by the Department, or if the check station attendants are advised that a permitted hunter will not participate, the Department may issue a permit to another person at the check station on a first-come, first-served basis, not to exceed a maximum of one hundred twenty (120) permitted hunters. Permitted hunters may begin hunting at 8:00 a.m. Hunters who are issued permits through the drawing must check in at the check station by 9:00 a.m. on the date their permit is valid. Permits that are unclaimed after 9:00 a.m. shall be issued to other hunters on a first-come, first-served basis.
- (c) Youth Only Hunt Days. Only youths shall be allowed to take pheasants on the youth hunt days. Youths under the age of fourteen (14) shall be accompanied by an adult. No adult shall take any pheasant during the youth only hunt days. The youth only hunt days are October 18 and October 26.
- (d) Springer Check Station. The Springer Check Station is located one and one-quarter (1-1/4) miles west of U.S. Highway 85 on the south boundary of the Springer Wildlife Habitat

  Management Area. The hours of operation of the check station shall be from 7:00 a.m. to 4:30 p.m. daily during the Springer permit pheasant season. Persons participating in the Springer permit pheasant season shall check in at the check station prior to hunting. Prior to leaving the Springer permit pheasant area, each hunter shall check out at the check station by 4:30 p.m. on the same day that the hunter registered and shall accurately report all harvested pheasants and return all special hunt materials to the check station.
- (e) Parking Assignment. Parking lot assignments and tags shall be issued by the Department for each vehicle utilized by hunters. Parking lot tags shall be displayed in a visible manner in each vehicle. All vehicles shall be parked in assigned parking lots.

#### Section 6. Falconry Seasons.

- (a) Sage grouse may be taken with falcons in accordance with Section 4 of this Chapter.
- (b) The falconry season shall open September 1 and close March 1 in those hunt areas listed in Section 4 of this Chapter.
- (c) The daily bag limit shall be one (1) sage grouse and the possession limit shall be two (2) sage grouse.
- (d) Persons taking sage grouse with falcons shall respond to Wyoming Game and Fish-Department surveys requesting harvest information.

Section 6. Glendo Permit Pheasant Season. Glendo permits shall be required to hunt pheasants in Hunt Area 9 on each Friday, Saturday and Monday during the open season in November. Glendo permits are not required to hunt pheasants in Hunt Area 9 on other days during the open season. A person shall possess and present upon request a valid Glendo permit (on those days required), a valid bird license, a pheasant special management permit and conservation stamp (unless otherwise exempted by state statute).

- (a) Youth Only Hunt Days. Youth only hunt days shall be November 2, 9, 16, 23 and 30.

  Only youths shall be allowed to take pheasants on youth hunt days. Youths under the age of fourteen

  (14) shall be accompanied by an adult. No adult shall take any pheasant during the youth only hunt days. No Glendo permit is required for youths to hunt on youth only hunt days.
- (b) Application for Glendo Permits. Applications shall be submitted through the ELS beginning August 15 and shall be accepted until 12:00 midnight September 15. A drawing shall be utilized to determine successful applicants. A person shall only submit a single application. No person shall apply for and receive more than one (1) Glendo permit in a calendar year. Successful applicants shall be notified by mail of their hunting date and furnished a set of special instructions.
- (c) Issuance of Glendo Permits. A maximum of sixty (60) permits shall be issued in the drawing for each day a permit is required. The Glendo permit shall only be valid for the day printed on the permit by the Department.

#### **Section 7. Hunt Area Description**

(a) Area and number.

Area 1. Includes all of Big Horn, Fremont, Hot Springs, Park, Sweetwater, Uinta and Washakie Counties, as well as that portion of Albany County north of U.S. Highway 30 287 and west of the Fetterman Road (Albany County Road 61), that portion of Converse County south and west of the Balsh Road (U.S.F.S. Road 660), all of Carbon County except that portion east of the Medicine Bow River and south of U.S. Highway 30 287, all of Lincoln and Sublette Counties except those portions in the Snake-River drainage, and all of Natrona County except that portion east of Interstate Highway 25. Area 1 also excludes that portion of Natrona County south of I 25 in the Muddy Creek drainage.

Area 2. The entire state of Wyoming excluding the lands described in Areas 1, 3 and 4.

Area 3. All lands in the Snake River drainage within Lincoln, Sublette and Teton Counties.

Area 4. Beginning at the intersection of the Sheridan Big Horn County line with the Wyoming Montana state line; easterly along said state line to the Rocky Point Road in Crook County; southerly along said road to the "D" Road; southerly along said road to Interstate Highway 90; easterly along said highway to U.S. Highway 16 at Moorcroft; southeasterly along said highway to U.S. Highway 85 at Newcastle; southerly along said highway to the Weston Niobrara Campbell Converse Natrona Johnson County lines; westerly along said county lines to the Washakie Johnson Big Horn Sheridan County lines; northerly then northwesterly along said county lines to the Wyoming Montana state line.

Section 7. Sand Mesa and Yellowtail Habitat Areas Youth Pheasant Hunt. The youth only hunt day is November 15. Only youths shall be allowed to take pheasants on this date. Youths under the age of fourteen (14) shall be accompanied by an adult. No adults shall take any pheasant during the youth only hunt day, except as provided in this section. The youth hunt shall take place on all lands included in the Sand Mesa Wildlife Habitat Area east of the Bass Lake Road, and all lands included in the Yellowtail Wildlife Habitat Area north of the Shoshone River.

Section 8. Savings Clause. If any provision of this regulation shall be held to be illegal or unconstitutional, such a ruling shall not affect other provisions of this regulation which can be given effect without the illegal or unconstitutional provision; and, to this end, the provisions of this regulation shall be severable.

Section 8. Small Game Hunting Seasons.

## (a) Small Game Species, Seasons Dates, Bag Limits and Limitations.

	Dates of Seasons		Ba	g Limit	
<b>Species</b>	<b>Opens</b>	Closes	<b>Daily</b>	Possession	<b>Limitations</b>
Cottontail Rabbit	<b>Sep. 1</b>	<u>Mar. 1</u>	<u>10</u>	<u>20</u>	Any cottontail rabbit
<b>Snowshoe Hare</b>	<b>Sep. 1</b>	<b>Mar. 1</b>	4	8	Any snowshoe hare
Red, Gray and	<b>Sep. 1</b>	Mar. 1	<u>10</u>	<u>20</u>	Any red, gray or fox
Fox Squirrel					squirrel

#### (i) Small Game Hunt Area Description.

#### Area 1. The entire state of Wyoming.

Section 9. Archery Regulations. Upland game birds and small game may be taken with archery equipment in accordance with Section 3 and Section 8 of this Chapter.

#### Section 10. Upland Game Bird and Small Game Falconry Seasons.

- (a) Upland Game Birds may be taken with falcons in accordance with Section 3 of this Chapter. Persons hunting with falcons may take any pheasant.
- (b) The falconry season shall open September 1 and close March 1 in those hunt areas listed in Section 3 of this Chapter and Subsection 10(c) of this Chapter.

## (c) Closed Areas.

Pheasant Hunt Area	Limitations
8, 9	Closed to falconry hunting

- (d) The upland game bird daily and possession limit, except for sage grouse, shall be as set forth in Section 3 of this Chapter. The daily bag limit shall be one (1) sage grouse and the possession limit shall be two (2) sage grouse.
- (e) Persons taking sage grouse with falcons shall respond to Wyoming Game and Fish Department surveys requesting harvest information.

# (f) Small game animals may be taken with falcons in accordance with the open seasons in the table below.

	Dates of Seasons		Bag Limit		
<b>Species</b>	<b>Opens</b>	Closes	<b>Daily</b>	Possession	<b>Limitations</b>
<b>Cottontail Rabbit</b>	<b>Sep. 1</b>	<u>Mar. 1</u>	<u>10</u>	<u>20</u>	Any cottontail rabbit
	Mar. 2	Aug. 31	<u>1</u>	<u>2</u>	Any cottontail rabbit
<b>Snowshoe Hare</b>	Sep. 1	Mar. 1	<u>10</u>	<u>20</u>	Any snowshoe hare
	<b>Mar. 2</b>	Aug. 31	<u>1</u>	<u>2</u>	Any snowshoe hare
Red, Gray and Fox Squirrel	<u>Sep. 1</u>	<u>Mar. 1</u>	<u>10</u>	<u>20</u>	Any red, gray or fox squirrel
rox Squirter	<u>Mar. 2</u>	<u>Aug. 31</u>	1	<u>2</u>	Any red, gray or fox
					<u>squirrel</u>

WYOMING GAME AND FISH COMMISSION

By:		
٠	Mike Healy Richard Klouda, President	

Dated: April 25, 2013 22, 2014

#### **CHAPTER 12**

# **BLUE AND RUFFED GROUSE HUNTING SEASONS**

The Wyoming Game and Fish Commission hereby repeals this regulation.

WYOMING GAME AND FISH COMMISSION

BY:

Richard Klouda, President

April 22, 2014

# **DRAFT 1-7-14.1**

# WYOMING GAME AND FISH COMMISSION

## CHAPTER 12

# BLUE AND RUFFED GROUSE HUNTING SEASONS

Secti §23 2 105(d).		ority. This regu	lation is promul	gated by authoria	ty of W.S. §23-1-302 and
and ruffed gro	ouse as set for	rth in this Chapt	er, and in accord	lance with Chap	easons for the hunting of blueter 2, General Huntinged by the Commission.
			ourpose of this re on also adopts the		tions shall be as set forth in Title nitions:
(a) 'taken in a sing		mit" means the r	naximum numbe	er of blue and ru	ffed grouse that may be legally
<del>(b)</del> '	'Nontoxic sh	ot" means steel	or any other fede	erally approved	nontoxic shot.
					uffed grouse that may be legally- red in possession.
Section	<del>ion 4. Hunti</del>	ng Regulations	•		
(a) S (1/2) hour bef			ours for the hunti	<del>ng of blue and r</del>	uffed grouse shall be one half
refuges open to while hunting	for hunting. blue or ruffe	No person shalled grouse on nati		lls loaded with s uges.	ouse on all national wildlife- shot other than nontoxic shot-
Hunt Area		f Seasons	_	Limit   Danasaian	Limitations
1	Opens Sep. 1	Closes Nov. 30	Daily 3	Possession 9	Any blue or ruffed grouse
	ion 5. Arche	ery Regulations		hery equipment	in accordance with Section 4 of
Secti	ion 6. Falco	nry Seasons.			
——————————————————————————————————————	Blue and ruff	<del>ed grouse may b</del>	e taken with fak	<del>cons in accordan</del>	ece with Section 4 of this

Section 4 of this Chapter.	open september 1 and close March 1 in those nunt areas listed in
Section 7. Hunt Area Descri	<del>ptions.</del>
(a) Area and Number.	
Area 1. The entire State of V	Wyoming.
unconstitutional, such a ruling shall not	If any provision of this regulation shall be held to be illegal or taffect other provisions of this regulation which can be given effectorovision; and, to this end, the provisions of this regulation shall be
	WYOMING GAME AND FISH COMMISSION
	Ву:
	Mike Healy, President

Dated: April 25, 2013

## **CHAPTER 13**

#### PARTRIDGE HUNTING SEASONS

The Wyoming Game and Fish Commission hereby repeals this regulation.

WYOMING GAME AND FISH COMMISSION

BY:

Richard Klouda, Presiden

Dated: April 22, 2014

# **DRAFT 1-7-14.1**

# WYOMING GAME AND FISH COMMISSION

## CHAPTER 13

# PARTRIDGE HUNTING SEASONS

Section 1. Authority. This regulation is promulgated by authority of W.S. §23 1 302 and §23 2 105(d).
Section 2. Hunting Seasons Established. There shall be open seasons for the hunting of chuka and gray partridge as set forth in this Chapter, and in accordance with Chapter 2, General Hunting-Regulation. This regulation shall remain in effect until modified or repealed by the Commission.
Section 3. Definitions. For the purpose of this regulation, definitions shall be as set forth in Titl 23, Wyoming Statutes, and the Commission also adopts the following definitions:
(a) "Daily bag limit" means the maximum number of partridge that may be legally taken in a single day.
(b) "Nontoxic shot" means steel or any other federally approved nontoxic shot.
(c) "Partridge" means chukar partridge and gray partridge.
(d) "Possession limit" means the maximum number of partridge that may be legally in possession. Chukar and gray partridge in transit or storage shall be considered in possession.
Section 4. Hunting Regulations.
(a) Shooting Hours. Shooting hours for the hunting of chukar and gray partridge shall be from one half (1/2) hour before sunrise to sunset.
(b) Nontoxic shot shall be required for hunting chukar and gray partridge on all of the lands in the Springer and Table Mountain Wildlife Habitat Management Areas and all national wildlife refuges openfor hunting. No person shall possess shot shells loaded with shot other than nontoxic shot while hunting-chukar and gray partridge on all lands in the Springer and Table Mountain Wildlife Habitat Management-Areas, and on national wildlife refuges.
(c) Evidence of Species. One fully feathered wing or the feathered head shall remain naturally attached to the carcass as a means of identification in the field and while partridge are being transported.
(d) Hunt Areas, Season Dates, Bag Limit and Limitations.

CHUKAR PARTRIDGE							
	Dates of	<del>Seasons</del>	Bag	Limit			
Hunt Area	<del>Opens</del>	Closes	<del>Daily</del>	Possession	<b>Limitations</b>		
1	Oct. 1	<del>Jan. 31</del>	5 chukar	15 chukar	Any chukar partridge		
			<del>partridge</del>	<del>partridge</del>			

GRAY PARTRIDGE							
	Dates of	Seasons	Bag	Limit			
Hunt Area	<del>Opens</del>	Closes	<del>Daily</del>	Possession	<b>Limitations</b>		
1	Oct. 1	<del>Jan. 31</del>	<del>5 gray</del>	15 gray	Any gray partridge		
			<del>partridge</del>	<del>partridge</del>			

Section 5. Archery Regulations.	
(a) Chukar and gray partridge may be taken wi of this Chapter.	th archery equipment in accordance with Section 4
Section 6. Falconry Seasons.	
(a) Chukar and gray partridge may be taken wi Chapter.	th falcons in accordance with Section 4 of this
— (b) The falconry season shall open September : Section 4 of this Chapter.	l and close March 1 for all hunt areas listed in
Section 7. Hunt Area Descriptions.	
(a) Area and Number.	
Area 1. The entire State of Wyoming.	
Section 8. Savings Clause. If any provision of unconstitutional, such a ruling shall not affect other provisite without the illegal or unconstitutional provision; and, to severable.	isions of this regulation which can be given effect
W	YOMING GAME AND FISH COMMISSION
— <u>By:</u>	T. W. I. D H
<del>M</del>	ike Healy, President

Dated: April 25, 2013

#### **CHAPTER 15**

#### WILD BISON RECREATIONAL HUNTING SEASON

Section 1. Authority. This regulation is promulgated by authority of W.S. §23-1-101, §23-1-302 and §23-2-107.

- Section 2. Definitions. Definitions shall be as set forth in Title 23, Wyoming Statutes, Commission regulations and the Commission also adopts the following definitions:
- (a) "Archery Equipment" means a bow of at least fifty (50) pounds draw weight. The crossbow hunter must be equipped with a crossbow of not less than ninety (90) pounds draw weight and a crossbow bolt of at least sixteen (16) inches in length. The broadhead of arrows or bolts shall have a minimum cutting width of one (1) inch.
  - (b) "Bull" means any male wild bison older than one (1) year of age.
  - (c) "Calf" means young of the year wild bison.
- (d) "Edible portions" means the meat of the front quarters as far down as the knees, the meat of the hindquarters as far down as the hocks, and the meat along the backbone between the neck and hindquarters including the loins and tenderloins, excluding meat on the ribs and neck.
  - (e) "Female" means any female wild bison older than one (1) year of age.
- (f) "Firearm" means any firearm which has a barrel bore diameter of at least twenty-seven hundredths (27/100) of an inch and is chambered to fire a center-fire cartridge not less than two (2) inches in overall length, including a soft or expanding point bullet of a minimum of one hundred fifty (150) grains, seated to a normal depth.
- (g) "Hunter Information Card" means a survey form used by the Department to collect wild bison hunting and harvest information.
- (h) "Muzzle-loading Firearm" means a muzzle-loading rifle having a barrel bore diameter of at least 50/100 of an inch and a charge of at least one hundred (100) grains of black powder or equivalent.
- (i) "National Elk Refuge Permit" means a permit that allows a properly licensed wild bison hunter to access the National Elk Refuge to take a wild bison.
  - (j) "Site of kill" means the location where the harvested animal died.
- (k) "Type" means a limitation on a wild bison license in a particular hunt area for the sex of animal, the length of season, the type of weapon or a portion of a hunt area in which the license shall be valid.
- Section 3. Legal Methods of Take. Wild bison shall be taken by the use of legal firearms, archery equipment and muzzle-loading firearms.

- Section 4. National Elk Refuge Permits. A National Elk Refuge permit is required prior to hunting wild bison on the National Elk Refuge and shall be in possession of the hunter while hunting wild bison on the National Elk Refuge. A limited number of permits shall be available to hunt wild bison on the National Elk Refuge. Permits shall be issued by the Department to licensed wild bison hunters by random drawing and shall be valid only for specified dates. Alternate permits may become available throughout the hunting season depending upon harvest and management objectives.
- Section 5. Tagging Requirements. When any wild bison is killed under a license, the licensee shall detach, sign and date the carcass coupon and attach the coupon to the carcass before leaving the site of the kill. The coupon shall remain on the wild bison carcass at all times until the meat undergoes processing, except that during transportation of the carcass the coupon may be removed to prevent its loss. If the coupon is removed for transportation of the carcass, it shall be in the possession of the person accompanying the carcass at all times.
- Section 6. Retrieval of Edible Portions. No person shall take and leave, abandon, or allow any wild bison, or edible portion to intentionally or needlessly go to waste. The failure of any person to properly dress and care for any wild bison killed by that person and if the carcass is reasonably accessible, within forty-eight (48) hours to take or transport the carcass to the camp of that person, and to properly care for the carcass is prima facie evidence of a violation of this section. The Department may require substantive proof from any person who fails to retrieve from the site of kill all edible portions of a wild bison as to why the edible portions were not removed from the field.
- Section 7. Wearing of Fluorescent Orange Clothing. No person shall hunt any wild bison without wearing in a visible manner one (1) or more exterior garments, which shall include a hat, shirt, jacket, coat, vest or sweater of a fluorescent orange color.
- Section 8. Retention of Evidence To Identify Sex of Wild Bison Harvested. Any person who takes any wild bison in a hunt area where the taking of either sex is controlled or prohibited shall comply with this section while said animal is in transportation from the site of the kill to the residence of the person taking the wild bison, or delivered to a processor for processing.
- (a) In hunt areas where the taking of any wild bison is restricted to a specific sex of animal, the visible external sex organs shall accompany the animal as a whole, or edible portion thereof.

#### Section 9. Transportation and Exportation.

- (a) No person shall ship, transport, or receive for shipment or transportation within Wyoming, any wild bison or part thereof, unless tagged with a Wyoming interstate game tag, or unless:
- (i) The transportation is by a person accompanying the carcass of a wild bison who is in possession of a proper coupon.
- (b) No wild bison or any part thereof shall be shipped or transported from the State unless accompanied by the licensee who harvested the animal, in possession of a proper coupon, or unless:
- (i) The part to be exported from the State is of a nonedible trophy or hidelike nature and properly tagged with a Wyoming interstate game tag.
- (ii) The wild bison was legally harvested by a nonresident and is tagged with a Wyoming interstate game tag.

#### Section 10. Hunting Regulations.

- (a) Shooting Hours. Shooting hours for the hunting of wild bison shall be from one-half (1/2) hour before sunrise to one-half (1/2) hour after sunset.
- (b) Bag and Possession Limits. The bag and possession limit for wild bison shall be one (1) wild bison per license.
  - (c) Open Areas, Season Dates and Limitations.

Hunt		Dates of	Seasons		
Area	Туре	Opens	Closes	Quota	Limitations
2	Ī	Aug. 15	Jan. 18	90	Any wild bison; also valid in Area 1 within the Clark's Fork River and Soda Butte Creek drainages.  Valid in other portions of Area 1 upon notification and authorization by the Department
2	4	Aug. 15	Jan. 18	225	Any female or calf wild bison; also valid in Area 1 within the Clark's Fork River and Soda Butte Creek drainages. Valid in other portions of Area 1 upon notification and authorization by the Department

- (d) Wild bison hunting seasons may be closed because of an emergency upon forty-eight (48) hours notice.
- Section 11. Mandatory Reporting. Within three (3) consecutive days (seventy-two (72) hours) after taking a wild bison, the licensee shall submit a completed hunter information card to the Department Jackson Regional Office. All unsuccessful wild bison hunters shall submit a completed hunter information card to the Department's Jackson Regional Office within three (3) consecutive days (seventy-two (72) hours) after the season closes.
- (a) For successful hunters, the hunter information card shall include the licensee's name, license number, date of harvest, total number of days hunted, the sex and age class (adult, yearling, calf) of the wild bison harvested, the drainage and the legal description of where the wild bison was harvested to include section, range and township or UTM coordinates. Successful hunters shall also supply biological samples as required by the Department.
- (b) For unsuccessful hunters, the hunter information card shall include licensee's name, license number and total number of days hunted.
- (c) Any person who makes a false statement on the hunter information card shall be in violation of this regulation and, such violation shall be punishable as provided by Title 23, Wyoming Statutes for violation of Commission regulations.

#### Section 12. Hunt Area Descriptions.

Area and number.

Area I. Absaroka. All lands within Park, Hot Springs and Fremont counties and Teton County east of the Continental Divide, excluding lands administered by the Wind River Reservation and Yellowstone National Park.

Area 2. Jackson. All lands within Lincoln and Sublette counties and Teton County west of the Continental Divide, excluding Grand Teton National Park, John D. Rockefeller Jr. Memorial Parkway and Yellowstone National Park.

WYOMING GAME AND FISH COMMISSION

Dishard Vlauda President

•

Date: April 22, 2014

#### **DRAFT 4-21-14.6**

#### WYOMING GAME AND FISH COMMISSION

#### **CHAPTER 15**

#### WILD BISON RECREATIONAL HUNTING SEASON

#### **EMERGENCY RULE**

(Emergency rules are no longer in effect 120 days after filing with the Secretary of State.)

- **Section 1. Authority.** This regulation is promulgated by authority of W.S. §23-1-101, §23-1-302 and §23-2-107.
- Section 2. Regulation. The Wyoming Game and Fish Commission hereby adopts the following regulation governing wild bison recreational hunting seasons. This regulation shall remain in effect until-modified or repealed by the Commission.
- **Section 32. Definitions.** For the purpose of this regulation, definitions <u>Definitions</u> shall be as set forth in Title 23, Wyoming Statutes, <u>Commission regulations</u> and the Commission also adopts the following definitions:
- (a) "Archery Equipment" means a bow of at least fifty (50) pounds draw weight-or possessing the ability to cast a hunting arrow of five hundred (500) grain weight at least one hundred sixty (160) yards. The crossbow hunter must be equipped with a crossbow of not less than ninety (90) pounds draw weight which has a minimum draw length of fourteen (14) inches (from front of bow to back of string in the cocked position) and a positive safety mechanism. Crossbow bolts must be and a crossbow bolt of at least sixteen (16) inches longin length. The broadhead of arrows or bolts shall be of sharp steel withhave a minimum cutting width of one (1) inch.
  - (b) "Bull" means any male wild bison older than one (1) year of age.
  - (c) "Calf" means young of the year wild bison.
- (d) "Edible portions" means the meat of the front quarters as far down as the knees, the meat of the hindquarters as far down as the hocks, and the meat along the backbone between the neck and hindquarters including the loins and tenderloins, excluding meat on the ribs and neck.

## (e) "Female" means any female wild bison older than one (1) year of age.

- (ef) "Firearm" means any firearm which has a barrel bore diameter of at least twenty-seven hundredths (27/100) of an inch and is chambered to fire a center-fire cartridge not less than two (2) inches in overall length, including a soft or expanding point bullet of a minimum of one hundred fifty (150) grains, seated to a normal depth.
- $(\mathbf{fg})$  "Hunter Information Card" means a survey form used by the Department to collect wild bison hunting and harvest information.
- (gh) "Muzzle-loading Firearm" means a muzzle-loading rifle having a barrel bore diameter of at least 50/100 of an inch and a charge of at least one hundred (100) grains of black powder or equivalent.

- $(\underline{hi})$  "National Elk Refuge Permit" means a permit that allows a properly licensed wild bison hunter to access the National Elk Refuge to take a wild bison.
  - (ij) "Site of kill" means the location where the harvested animal died.
- $(j\underline{k})$  "Type" means a limitation on a wild bison license in a particular hunt area for the sex of animal, the length of season, the type of weapon or a portion of a hunt area in which the license shall be valid.
- (k) "Wild Bison Priority List" means random lists generated from all wild bison applicants for the current harvest year.

Section 4. Recreational Hunting Season Established and Effective Date. When the Department determines a wild bison recreational hunting opportunity exists, there shall be a wild bison recreational hunting season as established in accordance with Section 5 through Section 19 of this regulation.

Section 5. Supervisor of Licensees. Wild bison recreational hunting may be done under the supervision or direction of Department personnel.

Section 6. Notification.

(a) Applicants shall be notified by mail of their placement on the wild bison priority list by the Department.

- (b) Applicants on the wild bison priority list shall be notified by mail or by telephone, in order of their priority ranking, when the Department determines a wild bison recreational hunting opportunity may exist. The notification shall be mailed a minimum of five (5) days immediately prior to the scheduled wild-bison hunting season.
- (c) At the Department's discretion, additional notifications may be made by mail or by telephone. If telephone calls are made, the calls shall be done by the Department during the evening hours between 4:00 p.m. and 10:00 p.m. Mountain Time. If telephone calls are made, a minimum of three (3) attempts by telephone shall be made that evening and the subsequent evening to contact and notify any individual applicant. Notification attempts shall be spaced at a minimum of one half (1/2) hour intervals. Department personnel must speak directly to the applicant during the notification call. If an individual cannot be contacted, the next individual on the list shall be notified and those who could not be contacted shall retain their positions on the wild bison priority list.

Section 7. Selection of Wild Bison to be Harvested.

(a) Hunters may be directed by Department personnel to take a specific age class of wild bison in a specific geographic portion of a hunt area, during a specific time period or by a specific method of take in order to meet the Department's management objectives. Numbers and age classes of wild bison available when the applicant arrives may differ from those available at the time of the notification call or letter. Issuance of a wild bison license provides the licensee an opportunity to hunt a wild bison; it does not guarantee that a licensee shall harvest a wild bison.

Section 8. Wild Bison Hunting Orientation Information.

- (a) Applicants selected to participate in the wild bison recreational hunting season shall be-provided wild bison hunting orientation information in a manner determined by the Department.
- **Section 93. Legal Methods of Take.** Wild bison shall be taken by the use of legal firearms, archery equipment and muzzle-loading firearms.
- Section 10. Licensing. Licenses shall be issued upon payment by the applicant of the proper-license fee at the Department Regional Office administering the wild bison recreational hunt. A license-must be purchased prior to participating in the wild bison recreational hunt. A conservation stamp shall be in possession of the licensee while exercising the privileges under the wild bison license.
- **Section 114. National Elk Refuge Permits.** A National Elk Refuge permit is required prior to hunting wild bison on the National Elk Refuge and shall be in possession of the hunter while hunting wild bison on the National Elk Refuge. A limited number of permits shall be available to hunt wild bison on the National Elk Refuge. Permits shall be issued by the Department to licensed wild bison hunters in the order of their placement on the wild bison priority list **by random drawing** and shall be valid only for specified dates. Alternate permits may become available throughout the hunting season depending upon harvest and management objectives.
- **Section 125.** Tagging Requirements. When any wild bison is killed under a license, the licensee shall detach, sign and date the carcass coupon and attach the coupon to the carcass before leaving the site of the kill. The coupon shall remain on the wild bison carcass at all times until the meat undergoes processing, except that during transportation of the carcass the coupon may be removed to prevent its loss. If the coupon is removed for transportation of the carcass, it shall be in the possession of the person accompanying the carcass at all times.
- **Section 136. Retrieval of Edible Portions**. No person shall take and leave, abandon, or allow any wild bison, or edible portion to intentionally or needlessly go to waste. The failure of any person to properly dress and care for any wild bison killed by that person and if the carcass is reasonably accessible, within forty-eight (48) hours to take or transport the carcass to the camp of that person, and to properly care for the carcass is prima facie evidence of a violation of this section. The Department may require substantive proof from any person who fails to retrieve from the site of kill all edible portions of a wild bison as to why the edible portions were not removed from the field.
- **Section 147.** Wearing of Fluorescent Orange Clothing. No person shall hunt any wild bison without wearing in a visible manner one (1) or more exterior garments, which shall include a hat, shirt, jacket, coat, vest or sweater of a fluorescent orange color.
- **Section 158. Retention of Evidence To Identify Sex of Wild Bison Harvested.** Any person who takes any wild bison in a hunt area where the taking of either sex is controlled or prohibited shall comply with this section while said animal is in transportation from the site of the kill to the residence of the person taking the wild bison, or delivered to a processor for processing.
- (a) In hunt areas where the taking of any wild bison is restricted to a specific sex of animal, the visible external sex organs shall accompany the animal as a whole, or edible portion thereof.

#### Section 169. Transportation and Exportation.

(a) No person shall ship, transport, or receive for shipment or transportation within Wyoming, any wild bison or part thereof, unless tagged with a Wyoming interstate game tag, or unless:

- (i) The transportation is by a person accompanying the carcass of a wild bison who is in possession of a proper coupon.
- (b) No wild bison or any part thereof shall be shipped or transported from the State unless accompanied by the licensee who harvested the animal, in possession of a proper coupon, or unless:
- (i) The part to be exported from the State is of a nonedible trophy or hidelike nature and properly tagged with a Wyoming interstate game tag.
- (ii) The wild bison was legally harvested by a nonresident and is tagged with a Wyoming interstate game tag.

#### Section 1710. Hunting Regulations.

- (a) Shooting Hours. Shooting hours for the hunting of wild bison shall be from one-half (1/2) hour before sunrise to one-half (1/2) hour after sunset.
- (b) Bag and Possession Limits. The bag and possession limit for wild bison shall be one (1) wild bison per license.
  - (c) Open Areas, Season Dates and Limitations.

Hunt		Dates of	f Seasons		
Area	Type	Opens	Closes	<u>Quota</u>	Limitations
2	1	Aug.	Jan.	90	Any wild bison; also valid in Area 1 within the
		15	<del>12</del> 18		Clark's Fork River and Soda Butte Creek drainages.
					Valid in other portions of Area 1 upon notification
					and authorization by the Department; other
					limitations specified during notification
2	4	Aug.	Jan.	<u>225</u>	Any female or calf wild bison; also valid in Area 1
		15	<del>12</del> 18		within the Clark's Fork River and Soda Butte Creek
					drainages. Valid in other portions of Area 1 upon
					notification and authorization by the department;
					other limitations specified during notification

# (d) Wild bison hunting seasons may be closed because of an emergency upon forty-eight (48) hours notice.

Section 1811. Mandatory Reporting. Within three (3) consecutive days (seventy-two (72) hours) after taking a wild bison, or after the hunter concludes hunting wild bison for the season, the licensee shall submit a completed hunter information card to the Department Jackson Regional Officewhere the wild bison was harvested. All unsuccessful wild bison hunters shall submit a completed hunter information card to the Department's Jackson Regional Office within three (3) consecutive days (seventy-two (72) hours) after the season closes.

(a) For successful hunters, the hunter information card shall include the licensee's name, license number, date of harvest, total number of days hunted, the sex and age class (adult, yearling, calf) of the wild bison harvested, the drainage and the legal description of where the wild bison was harvested to include section, range and township or UTM coordinates. Successful hunters shall also supply biological samples as required by the Department.

- (b) For unsuccessful hunters, the hunter information card shall include licensee's name, license number and total number of days hunted.
- (c) Any person who makes a false statement on the hunter information card shall be in violation of this regulation and, such violation shall be punishable as provided by Title 23, Wyoming Statutes for violation of Commission regulations.

Section 1912. Hunt Area Descriptions.

(a) Area and Number.

- **Area 1. Absaroka.** All lands within Park, Hot Springs and Fremont counties and Teton County east of the Continental Divide, excluding lands administered by the Wind River Reservation and Yellowstone National Park.
- **Area 2. Jackson.** All lands within Lincoln and Sublette counties and Teton County west of the Continental Divide, excluding Grand Teton National Park, John D. Rockefeller Jr. Memorial Parkway and Yellowstone National Park.

Section 20. Violation of Commission Regulations. Failure to abide by the provisions of this regulation shall be punishable as provided by Wyoming statutes for violation of Commission regulations.

Section 21. Savings Clause. If any provision of this regulation shall be held to be illegal or unconstitutional, such a ruling shall not affect other provisions of this regulation which can be given effect-without the illegal or unconstitutional provision; and, to this end, the provisions of this regulation shall be severable.

WYOMING GAME AND FISH COMMISSION

By:		
•	Mike HealyRichard Klouda, President	

Date: November 12, 2013 April 22, 2014

## **CHAPTER 17**

## **SMALL GAME HUNTING SEASONS**

The Wyoming Game and Fish Commission hereby repeals this regulation.

WYOMING GAME AND FISH COMMISSION

BY:

Richard Klouda, President

Dated: April 22, 2014

## **DRAFT 1-7-14.1**

## WYOMING GAME AND FISH COMMISSION

## **CHAPTER 17**

## **SMALL GAME HUNTING SEASONS**

Section 1. Authority. These rules are promulgated by authority of W.S. §23 1 302 and §23 2 105(d).
Section 2. Hunting Seasons Established. There shall be open seasons for the hunting of small-game as set forth in this Chapter, and in accordance with Chapter 2, General Hunting Regulation. This regulation shall remain in effect until modified or repealed by the Commission.
Section 3. Definitions. For the purpose of this regulation, definitions shall be as set forth in Title 23, Wyoming Statutes, and the Commission also adopts the following definitions:
(a) "Daily bag limit" means the maximum number of small game that may be legally taken in a single day.
(b) "Nontoxic shot" means steel or any other federally approved nontoxic shot.
(c) "Possession limit" means the maximum number of small game animals that may be legally in possession. Small game animals in transit or storage shall be considered in possession.
Section 4. Hunting Regulations.
(a) Shooting Hours. Shooting hours for the hunting of small game shall be from one half (1/2) hour before sunrise to one half (1/2) hour after sunset.
(b) Nontoxic shot shall be required when using a shotgun to take small game on all of the lands included in the Springer and Table Mountain Wildlife Habitat Areas and on all national wildlife refuges open to hunting. No person shall possess shot shells loaded with shot other than nontoxic shot while hunting small game on all lands in the Springer and Table Mountain Wildlife Habitat Management Areas and on national wildlife refuges.
(c) Species, Hunt Areas, Season Dates, Bag Limit and Limitations.

		Dates of Seasons		Bag Limit		
Species	Hunt Area	<del>Opens</del>	Closes	<del>Daily</del>	Possession	<b>Limitations</b>
Cottontail Rabbit	1	Sep. 1	Mar. 1	<del>10</del>	<del>20</del>	Any cottontail
						rabbit
Showshoe Hare	1	Sep. 1	Mar. 1	4	8	Any snowshoe hare
Red, Gray and Fox	1	Sep. 1	Mar. 1	<del>10</del>	<del>20</del>	Any red, gray or
Squirrel						fox squirrel

## Section 5. Archery Regulations.

(a) General Seasons. Small game animals may be taken with archery equipment in accordance with Section 4 of this Chapter.

Section 6	Folconry	Pagulations
occuon o.	T aicom y	<del>regulations</del>

(a) Small game animals may be taken with falcons in accordance with the open seasons in the table below.

		Dates of Seasons		Bag Limit		
Species	Hunt Area	<del>Opens</del>	Closes	<del>Daily</del>	Possession	<b>Limitations</b>
Cottontail Rabbit	1	Sep. 1	Mar. 1	<del>10</del>	<del>20</del>	Any cottontail
						rabbit
		Mar. 2	Aug.31	1	2	Any cottontail
						rabbit
Showshoe Hare	1	Sep. 1	Mar. 1	10	<del>20</del>	Any snowshoe hare
		Mar. 2	Aug. 31	1	2	Any snowshoe hare
Red, Gray and Fox	1	Sep. 1	Mar. 1	10	<del>20</del>	Any red, gray or
<del>Squirrel</del>						fox squirrel
		Mar. 2	Aug. 31	1	2	Any red, gray or
						fox squirrel

Section 7. Hunt Area Descriptions.

(a) Area and Number.

Area 1. The entire state of Wyoming.

Section 8. Savings Clause. If any provision of this regulation shall be held to be illegal or unconstitutional, such a ruling shall not affect other provisions of this regulation which can be given effect-without the illegal or unconstitutional provision; and, to this end, the provisions of this regulation shall be severable.

WYOMING GAME AND FISH COMMISS	HON
Mike Healy, President	

Dated: April 25, 2013

## **CHAPTER 18**

## PHEASANT HUNTING SEASONS

The Wyoming Game and Fish Commission hereby repeals this regulation.

WYOMING GAME AND FISH COMMISSION

BY:

Richard Klouda, Presiden

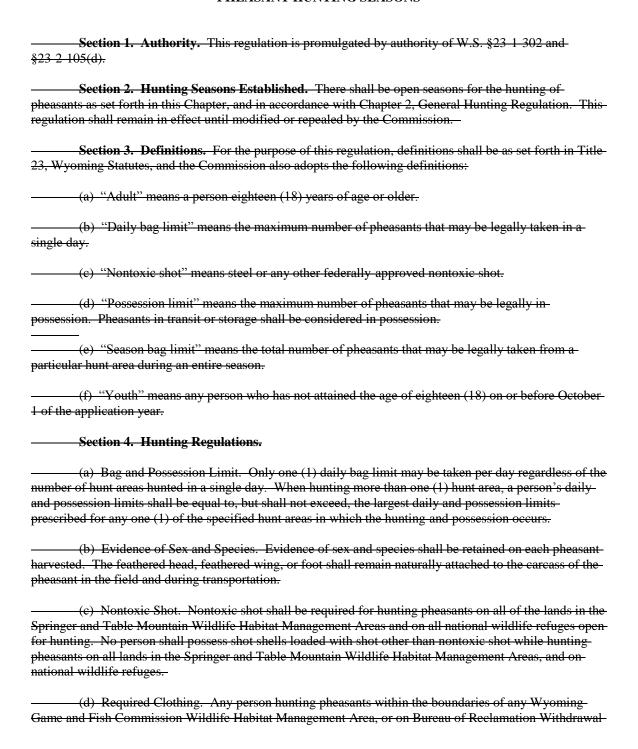
Dated: April 22, 2014

#### **DRAFT 1-7-14.1**

#### WYOMING GAME AND FISH COMMISSION

#### CHAPTER 18

#### PHEASANT HUNTING SEASONS



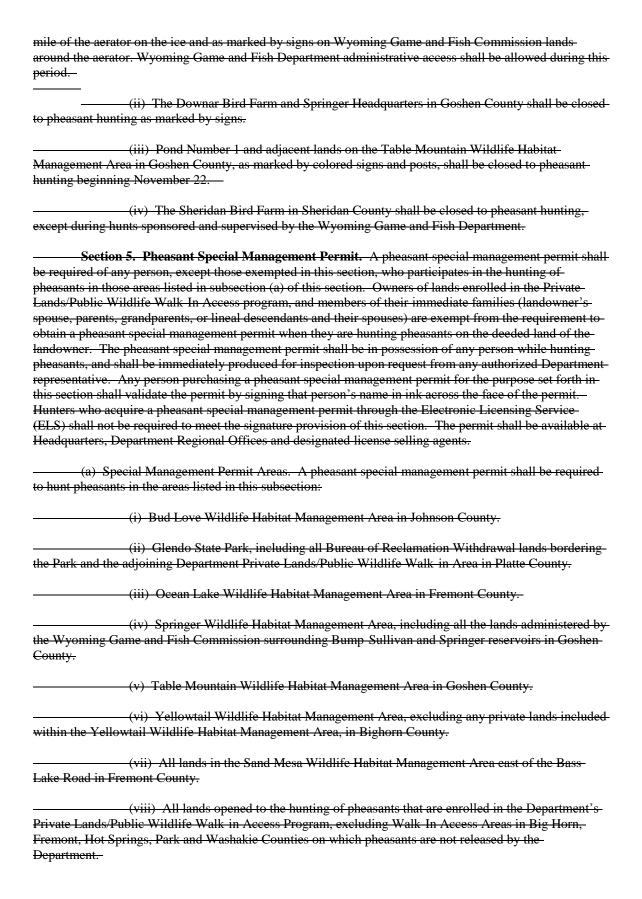
lands bordering and including Glendo State Park, shall wear in a visible manner at least one (1) outergarment of fluorescent orange color which shall include a hat, shirt, jacket, coat, vest, or sweater.

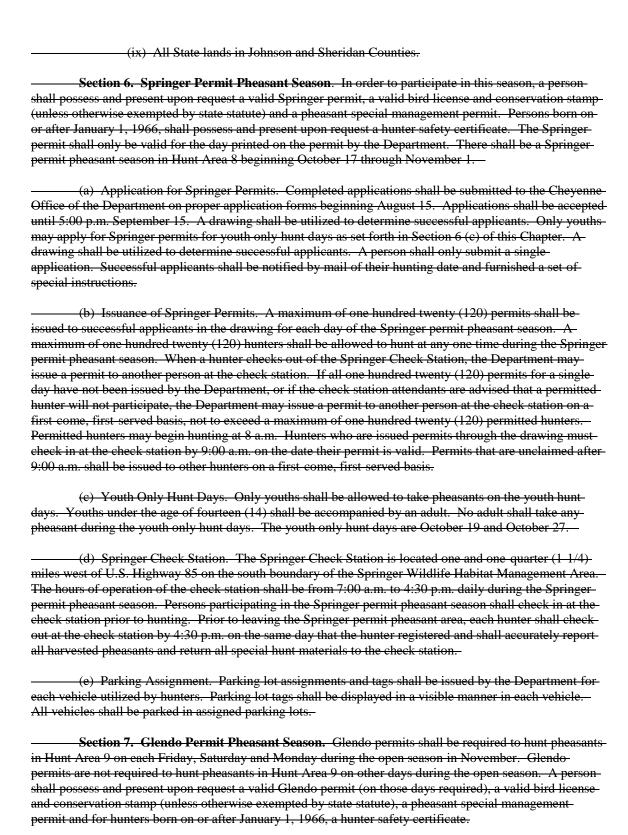
(e) Hunt Areas, Season Dates, Bag Limit, Limitations and Shooting Hours.

Hunt	Dates of	Seasons	Bí	ng Limit		Shooting	Hours
Area	<del>Opens</del>	Closes	<b>Daily</b>	-Possession	<b>Limitations</b>	<del>-Start</del>	End
1	Nov. 2	Dec. 31	3	9	Male pheasant only	½ hour before Sunrise	Sunset
2	Nov. 2	Dec. 1	2	6	Any pheasant (Youth- Hunt Refer to Section- 8)	8:00 a.m.	4:00 p.m.
	Dec. 2	Dec. 31	2	6	Male pheasant only	8:00 a.m.	4:00 p.m.
5	Nov. 2	Dec. 31	3	9	Male pheasant only except that portion of Area 5 north of the Shoshone River and west of the Yellowtail Reservoir shall be open for any pheasant (Youth Hunt Refer to Section 8)	Veterans Day (State Observed Holiday), Thanksgiving Day, Christmas Day, and Weekend Days 1/2 hour before Sunrise Week Days	Sunset Sunset
7	Nov. 2	Dec. 31	3	9	Male pheasant only- except that portion of Area 7 in Platte and Laramie Counties- shall be open for any	11:00 a.m.  1/2 hour before  Sunrise	Sunset
					<del>pheasant</del>	Table Mountai  1/2 hour before- Sunrise	-4:00 p.m.
8	Oct. 17	Nov. 1	3	Season Limit 3	Any pheasant (Springer permits) Refer to Section 6	8:00 a.m.	-4:00 p.m.
	Nov. 2	Nov. 21	3	9	Any pheasant	8:00 a.m.	4:00 p.m.
9	Nov. 2	Dec. 31	3	9	Any pheasant (Glendo permits) Refer to Section 7	8:00 a.m.	4:00 p.m.
11	Nov. 2	Dec. 31	3	9	Any pheasant	1/2 hour- before- Sunrise	Sunset

<sup>(</sup>f) Closed Areas.

<sup>(</sup>i) The Ocean Lake Wildlife Habitat Management Area in Fremont County shall be closed during the period of December 15 through March 10 to all human presence within one half (1/2)





	ly Hunt Days. Youth only hunt days shall be November 3, 10, 17 and 24. Only
	to take pheasants on youth hunt days. Youths under the age of fourteen (14) shall
	adult. No adult shall take any pheasant during the youth only hunt days. No Glendo
permit is required for y	ouths to hunt on youth only hunt days.
Office of the Departme until 5:00 p.m. September shall only submit a sing	on for Glendo Permits. Completed applications shall be submitted to the Cheyennent on proper application forms beginning August 15. Applications shall be accepted ber 15. A drawing shall be utilized to determine successful applicants. A persongle application. No person shall apply for and receive more than one (1) Glendo
permit in a calendar yea	ar. Successful applicants shall be notified by mail of their hunting date and
furnished a set of speci-	
	of Glendo Permits. A maximum of sixty (60) permits shall be issued in the drawing required. The Glendo permit shall only be valid for the day printed on the permit
Section 8. Sa	nd Mesa and Yellowtail Wildlife Habitat Areas Youth Hunt. The youth only-
hunt day is November age of fourteen (14) sho only hunt day, except a the Sand Mesa Wildlife	16. Only youths shall be allowed to take pheasants on this date. Youths under the all be accompanied by an adult. No adults shall take any pheasant during the youths provided in this section. The youth hunt shall take place on all lands included in the Habitat Area east of the Bass Lake Road, and all lands included in the Yellowtail porth of the Shoshone River.
WHUTTE Habitat Alea i	torm of the shoshone river.
Section 9. Ar	chery Regulations.
(a) General Set 4 of this Chapter.	easons. Pheasants may be taken with archery equipment in accordance with Section
Section 10. F	alconry Seasons.
(a) Pheasants	may be taken with falcons in accordance with Section 4 of this Chapter. Persons-
hunting with falcons m	ay take any pheasant.
(b) The falcor	ary season shall open September 1 and close March 1 in those hunt areas listed in
Section 4 of this Chapter.	er, except as otherwise provided in subsection 4(f) and subsection 10(c) of this
——————————————————————————————————————	eas.
Hunt Area	Limitations
8,9	Closed to falconry hunting
-,-	
Section 11. I	Iunt Area Descriptions.
(a) Area and I	Number.
Area 1. All o	f Fremont County, excluding the Ocean Lake Wildlife Habitat Management Area
surrounding Ocean Lak	te and excluding the Sand Mesa Wildlife Habitat Management Area east of the Bass-
Lake Road. All of She	ridan, Johnson, Park, Washakie and Hot Springs Counties, and all of Big Horn-
	s in the Yellowtail Wildlife Habitat Management Area north of U.S. Highway 14A.
	ands included in the Ocean Lake Wildlife Habitat Management Area surrounding
Ocean Lake and all lan	ds included in the Sand Mesa Wildlife Habitat Management Area east of the Bass-

Lake Road.

— Area 5. All of the lands included in the Yellowtail Wildlife Habitat Management Area north of U.S. Highway 14A.	£
Area 7. All of Goshen and Platte Counties and that portion of Laramie County east of U.S. Highway 85, excluding Hunt Areas 8 and 9.	
Area 8. All of the lands included in the Springer/Bump Sullivan Wildlife Habitat Managemer Area.	ı <del>t-</del>
Area 9. All Bureau of Reclamation Withdrawal lands bordering and including Glendo State P and the adjoining Department Private Lands/Public Wildlife Walk in Area.	<del>ark-</del>
Area 11. The entire State of Wyoming excluding the lands described in Areas 1, 2, 5, 7, 8 and	<del>. 9.</del>
Section 12. Savings Clause. If any provision of this regulation shall be held to be illegal or unconstitutional, such a ruling shall not affect other provisions of this regulation which can be given eff without the illegal or unconstitutional provision; and, to this end, the provisions of this regulation shall severable.	
WYOMING GAME AND FISH COMMISSION	
— By: Mike Healy, President	

Dated: April 25, 2013

## **CHAPTER 19**

## **SHARP-TAILED GROUSE HUNTING SEASONS**

The Wyoming Game and Fish Commission hereby repeals this regulation.

WYOMING GAME AND FISH COMMISSION

BY

Richard Klouda, President

Dated: April 22, 2014

# **DRAFT 1-7-14.1**

# WYOMING GAME AND FISH COMMISSION

## CHAPTER 19

# SHARP-TAILED GROUSE HUNTING SEASONS

Section 1. Authority. This regulation is promulgated by authority of W.S. §23 1 302 and §23 2 105(d).
Section 2. Hunting Seasons Established. There shall be open seasons for the hunting of sharp tailed grouse as set forth in this Chapter, and in accordance with Chapter 2, General Hunting Regulation. This regulation shall remain in effect until modified or repealed by the Commission.
Section 3. Definitions. For the purpose of this regulation, definitions shall be as set forth in Title 23, Wyoming Statutes, and the Commission also adopts the following definitions:
(a) "Daily bag limit" means the maximum number of sharp tailed grouse that may be legally taken in a single day.
(b) "Nontoxic shot" means steel or any other federally approved nontoxic shot.
(c) "Possession limit" means the maximum number of sharp tailed grouse that may be legally inpossession. Sharp tailed grouse in transit or storage shall be considered in possession.
Section 4. Hunting Regulations.
(a) Shooting Hours. Shooting hours for the hunting of sharp tailed grouse shall be one half (1/2) hour before sunrise to sunset.
(b) Evidence of Species. One fully feathered wing or the feathered head shall remain naturally attached to the carcass as a means of identification in the field and while sharp tailed grouse are being transported.
(c) Nontoxic Shot. Nontoxic shot shall be required for hunting sharp tailed grouse on all of the lands in the Springer and Table Mountain Wildlife Habitat Management Areas and on all national wildlife refuges open to hunting. No person shall possess shot shells loaded with shot other than nontoxic shot while hunting sharp tailed grouse on all lands in the Springer and Table Mountain Wildlife Habitat Management Areas, and on national wildlife refuges.
(d) Open Areas, Season Dates, Bag Limit and Limitations.

		Dates of Seasons		Bag Limit		
Hunt	Area	<del>Opens</del>	Closes	Daily Possession		<b>Limitations</b>
1		Sep. 1	Dec. 31	3	9	Any sharp tailed grouse

19-1

Section 5. Archery Regulations.
(a) Sharp tailed grouse may be taken with archery equipment in accordance with Section 4 of th Chapter.
Section 6. Falconry Seasons.
(a) Sharp tailed grouse may be taken with falcons in accordance with Section 4 of this Chapter.
(b) The falconry season shall open September 1 and close March 1 in those hunt areas listed in Section 4 of this Chapter.
Section 7. Hunt Area Descriptions.
(a) Area and Number.
Area 1. That portion of Wyoming east of the Continental Divide.
Section 8. Savings Clause. If any provision of this regulation shall be held to be illegal or unconstitutional, such a ruling shall not affect other provisions of this regulation which can be given effect without the illegal or unconstitutional provision; and, to this end, the provisions of this regulation shall be severable.
WYOMING GAME AND FISH COMMISSION
By: Mike Healy, President

Dated: April 25, 2013

#### **CHAPTER 20**

#### WILD TURKEY FALL AND SPRING HUNTING SEASONS

Section 1. Authority. This regulation is promulgated by authority of W.S. §23-1-302.

#### Section 2. Hunting Regulations.

- (a) No person shall apply for or receive more than one (1) license for a wild turkey during any one (1) season, except as otherwise provided in this regulation. The maximum bag limit for wild turkey for any person with the proper license shall not exceed one (1) wild turkey per license.
- (b) Issuance of Licenses. No person shall apply for or receive more than one (1) fall wild turkey license and one (1) spring wild turkey license in any calendar year. After the initial drawing is completed, a person may apply for and receive up to three (3) wild turkey licenses valid for each season, provided that at least two (2) of those licenses are Limited Quota Type 3 licenses. However, no person shall apply for and receive more than a total of three (3) wild turkey licenses valid for the fall season and no more than a total of three (3) wild turkey licenses valid for the spring season.
- (c) Nontoxic Shot. Nontoxic shot shall be required for hunting wild turkeys on all of the lands in the Springer and Table Mountain Wildlife Habitat Management Areas and on all national wildlife refuges open for hunting. No person shall possess shot shells loaded with shot other than nontoxic shot while hunting wild turkey on all lands in the Springer and Table Mountain Wildlife Habitat Management Areas, and on national wildlife refuges.
- (d) Evidence of Sex. During the spring season in those hunt areas limited to the taking of male wild turkeys or any wild turkey with a visible beard, a visible beard shall remain naturally attached to the carcass as a means of identification in the field and while the wild turkey is being transported.
  - (e) 2014 Fall Season. Hunt Areas, Season Dates and Limitations.

Annual Section

Hunt Area	Туре	Dates of Opens	Seasons Closes	Quota	License	Limitations
I		Nov. I	Nov. 30		General	Any wild turkey
2		Oct. I	Dec. 31	100	General	Any wild turkey
2	3	Oct. 1	Dec. 31	100	Limited quota	Any wild turkey valid in Natrona County
3	İ	Oct. I	Dec. 31		General	Any wild turkey
3	3	Oct. 1	Dec. 31	250	Limited quota	Any wild turkey
4						CLOSED
5		Oct. I	Dec. 31		General	Any wild turkey

(f) 2015 Spring Season. Hunt Areas, Season Dates and Limitations.

Hunt		Dates of Seasons				
Area	Туре	Opens	Closes	Quota	License	Limitations
I		Apr. II	May 20		General	Any male wild turkey or any wild turkey with a visible beard
2		Apr. I	May 20		General	Any male wild turkey or any wild turkey with a visible beard
2	3	Apr. I	May 20	100	Limited quota	Any male wild turkey or any wild turkey with a visible beard valid in Natrona County
3		Apr. I	May 20		General	Any male wild turkey or any wild turkey with a visible beard
3	3	Apr. I	May 20	300	Limited quota	Any male wild turkey or any wild turkey with a visible beard
4		Apr. II	May 20		General	Any male wild turkey or any wild turkey with a visible beard, except the lands of the Wyoming Game and Fish Commission's Yellowtail Wildlife Habitat Management Area shall be closed
4	I	Apr. I I	May 20	50	Limited quota	Any male wild turkey or any wild turkey with a visible beard
5		Apr. I	May 20		General	Any male wild turkey or any wild turkey with a visible beard

## Section 3. Archery Regulations.

Wild turkey may be taken with archery equipment in accordance with Section 2 of this Chapter.

Section 4. Hunt Area Descriptions.

Area and Number.

Area 1. Black Hills. All of Crook County and that portion of Weston County north of U.S. Highway 16 or east of U.S. Highway 85.

Area 2. Central. That portion of Weston County south of U.S. Highway 16 and west of U.S. Highway 85; and all of Converse, Natrona and Niobrara counties.

Area 3. Powder River. All of Campbell, Johnson and Sheridan counties.

Area 4. Bighorn Basin. All of Big Horn, Hot Springs, Park and Washakie counties.

Area 5. South Central. All of Albany, Carbon, Fremont, Goshen, Laramie and Platte counties.

WYOMING GAME AND FISH COMMISSION

By: Kelm Klouda Richard Klouda, President

Dated: April 22, 2014

### **DRAFT 4-3-14.5**

#### WYOMING GAME AND FISH COMMISSION

#### **CHAPTER 20**

#### WILD TURKEY FALL AND SPRING HUNTING SEASONS

**Section 1. Authority.** This regulation is promulgated by authority of W.S. §23-1-302.

Section 2. Hunting Seasons Established. There shall be open seasons for the hunting of wild turkey for fall, 2013 and spring, 2014, as set forth in this Chapter, and in accordance with Chapter 2, General Hunting Regulation. This regulation shall remain in effect until modified or repealed by the Commission.

Section 3. Definitions. For the purpose of this regulation, definitions shall be as set forth in Title 23, Wyoming Statutes, and the Commission also adopts the following definitions:

(a) "General Wild Turkey Licenses" mean wild turkey licenses that are unlimited in number and valid in any hunt area with a general license hunting season for a specified sex of wild turkey during specified season dates.

(b) "Limited Quota Wild Turkey Licenses" mean wild turkey licenses that are limited in number and valid only in a specified hunt area or portion of a hunt area for a specified sex of wild turkey during specified season dates.

(c) "Nontoxic shot" means steel or any other federally approved nontoxic shot.

Section 42. Hunting Regulations.

- (a) No person shall apply for or receive more than one (1) license for a wild turkey during any one (1) season, except as otherwise provided in this regulation. The maximum bag limit for wild turkey for any person with the proper license shall not exceed one (1) wild turkey per license.
- (b) Issuance of Licenses. No person shall apply for or receive more than one (1) fall wild turkey license and one (1) spring wild turkey license in any calendar year. After the initial drawing is completed, a person may apply for and receive up to three (3) wild turkey licenses valid for each season, provided that at least two (2) of those licenses are Limited Quota Type 3 licenses. However, no person shall apply for and receive more than a total of three (3) wild turkey licenses valid for the fall season and no more than a total of three (3) wild turkey licenses valid for the spring season.
- (c) Shooting Hours. Shooting hours for the hunting of wild turkey shall be one half (1/2) hour before sunrise to sunset.
- (dc) Nontoxic Shot. Nontoxic shot shall be required for hunting wild turkeys on all of the lands in the Springer and Table Mountain Wildlife Habitat Management Areas and on all national wildlife refuges open for hunting. No person shall possess shot shells loaded with shot other than nontoxic shot while hunting wild turkey on all lands in the Springer and Table Mountain Wildlife Habitat Management Areas, and on national wildlife refuges.
  - (ed) Evidence of Sex. During the spring season in those hunt areas limited to the taking of male

wild turkeys or any wild turkey with a visible beard, a visible beard shall remain naturally attached to the carcass as a means of identification in the field and while the wild turkey is being transported.

 $(\underline{fe})$  20132014 Fall Season. Hunt Areas, Season Dates and Limitations.

Hunt		Dates of	Seasons	Limited			
Area	Type	Opens	Closes	Quota	<u>License</u>	Limitations	
1		Nov. 1	Nov. 30		General	General license; any Any wild turkey	
2		Oct. 1	Dec. 31		<u>General</u>	General license; any Any wild turkey	
2	3	Oct. 1	<u>Dec. 31</u>	<u>100</u>	Limited quota	Any wild turkey valid in Natrona County	
3		Oct. 1	Dec. 31		<u>General</u>	General license; any Any wild turkey	
3	3	Oct. 1	Dec. 31	250	Limited quota	Limited quota licenses; any Any wild turkey	
4		Oct. 1	<del>Dec. 31</del>			General license; any wild turkey CLOSED	
6 <u>5</u>	1	Oct. 1	Nov. 30 <b>Dec.</b> 31	<del>50</del>	General	Limited quota licenses; any Any wild turkey	
8		Oct. 1	Dec. 31			General license; any wild turkey	
9		Oct. 1	Dec. 31			General license; any wild turkey	
	3	Oct. 1	<del>Dec. 31</del>	100		Limited quota licenses; any wild turkey	
10	1	Oct. 1	Nov. 30	<del>50</del>		Limited quota licenses; any wild turkey	
11		Oct. 1	Nov. 30			General license; any wild turkey	
13		Oct. 1	Dec. 31			General license; any wild turkey	
14		Oct. 1	Oct. 31			General license; any wild turkey	

 $(\underline{gf})$  20142015 Spring Season. Hunt Areas, Season Dates and Limitations.

Hunt		Dates of	Seasons	Limited		
Area	Type	Opens	Closes	Quota	<u>License</u>	Limitations
1		Apr. 12 <u>11</u>	May 20		General	General license; any Any male wild turkey or any wild turkey with a visible beard
2		Apr. 1	May 20		General	General license; any Any male wild turkey or any wild turkey with a visible beard
2	<u>3</u>	<u>Apr. 1</u>	<u>May 20</u>	<u>100</u>	<u>Limited</u> <u>quota</u>	Any male wild turkey or any wild turkey with a visible beard valid in Natrona County
3		Apr. 1	May 20		General	General license; any Any male wild turkey or any wild turkey with a visible beard
3	3	Apr. 1	May 20	300	Limited quota	Limited quota licenses; any Any male wild turkey or any wild turkey with a visible beard
4		Apr. <b>11</b>	May 20		General	General license; any Any male wild turkey or any wild turkey with a visible beard, except the lands of the Wyoming Game and Fish Commission's Yellowtail Wildlife Habitat Management Area shall be closed
4	1	<u>Apr. 11</u>	<u>May 20</u>	<u>50</u>	<u>Limited</u> quota	Any male wild turkey or any wild turkey with a visible beard
<u>5</u>		<u>Apr. 1</u>	<u>May 20</u>		<u>General</u>	Any male wild turkey or any wild turkey with a visible beard

6	1	Apr. 12	May 20	200	Limited quota licenses; any male wild turkey or any wild turkey with a visible beard
8		Apr. 1	May 20		General license; any male wild turkey or any wild turkey with a visible beard
9		Apr. 1	May 20		General license; any male wild turkey or any wild turkey with a visible beard
	3	Apr. 1	May 20	100	Limited quota licenses; any male wild turkey or any wild turkey with a visible beard
10	1	Apr. 12	May 20	200	Limited quota licenses; any male wild turkey or any wild turkey with a visible beard
11		Apr. 1	May 20		General license; any male wild turkey or any wild turkey with a visible beard
13		Apr. 1	May 20		General license; any male wild turkey or any wild turkey with a visible beard
14		Apr. 1	May 20		General license; any male wild turkey or any wild turkey with a visible beard

# Section <u>53</u>. Archery Regulations.

(a)—Wild turkey may be taken with archery equipment in accordance with Section  $4\underline{2}$  of this Chapter.

# Section 64. Hunt Area Descriptions.

(a) Area and Number.

**Area 1. Black Hills.** All of Crook County and that portion of Weston County north of U.S. Highway 16 or east of U.S. Highway 85.

Area 2. Laramie Peak. That portion of Converse County south of the North Platte River, that portion of Platte County west of Interstate Highway 25, that portion of Laramie County west of Interstate Highway 25, north of Wyoming Highway 211 and north of the Fisher Canyon/Rogers Canyon Road, and that portion of Albany County north of U.S. Highway 30 and the Ninth Street Rogers Canyon Road.

# Area 2. Central. That portion of Weston County south of U.S. Highway 16 and west of U.S.

### Highway 85; and all of Converse, Natrona and Niobrara counties.

Area 3. Powder River. All of Campbell, Johnson and Sheridan Countiescounties.

## Area 4. Bighorn Basin. All of Big Horn, Hot Springs, Park and Washakie counties.

Area 45. Goshen South Central. All of Albany, Carbon, Fremont, Goshen, Laramie and Platte Countycounties and that portion of Platte County east of Interstate Highway 25. Area 6. Shoshone. All of the Clark's Fork River drainage, all of the Shoshone River drainage in Big Horn County, all of the Shoshone River drainage in Park County north of U.S. Highway 14 16 20, and that portion of the Big Horn River drainage in Bighorn County north of Sheep Mountain Canyon and the Bear Creek Shell Creek divide. Area 8. Laramie County. That portion of Laramie County east of Interstate Highway 25. Area 9. Natrona County. All of Natrona County. Area 10. Bighorn. All of the Bighorn River drainage in Bighorn County south of Sheep Mountain Canyon and the Bear Creek Shell Creek divide, all of Washakie County, all of Hot Springs County, and that portion of the Bighorn River drainage in Park County south and east of the Shoshone River drainage. Area 11. Chevenne River. That portion of Weston County south of U.S. Highway 16 and west of U.S. Highway 85, all of Niobrara County, and that portion of Converse County north of the North Platte River. Area 13. Pole Mountain. Beginning in the city of Laramie and the Rogers Canyon Ninth Street Road (Albany County Road 17 Laramie County Road 228); northeasterly along said road to Wyoming Highway 211; southeasterly along said highway to Interstate Highway 25; southerly along said highway to Interstate Highway 80; westerly along said highway to the city of Laramie. Area 14. Wind River. All non Indian owned fee title lands, Boysen State Park lands and Bureau of Reclamation lands within the following described area: Beginning where Wyoming Highway 789 crosses the Wind River Reservation Boundary east of Boysen Reservoir; southerly, then westerly along said boundary to Wyoming Highway 135; northwesterly along said highway to Wyoming Highway 789; northeasterly along said highway to the Wind River Reservation Boundary east of Boysen Reservoir. Section 7. Savings Clause. If any provision of this regulation shall be held to be illegal or unconstitutional, such a ruling shall not affect other provisions of this regulation which can be given effect without the illegal or unconstitutional provision; and, to this end, the provisions of this regulation shall be severable. WYOMING GAME AND FISH COMMISSION Mike Healy Richard Klouda, President

Dated: April 25, 201322, 2014

# WYOMING GAME AND FISH COMMISSION

### **CHAPTER 24**

# **MOUNTAIN GOAT HUNTING SEASONS**

The Wyoming Game and Fish Commission hereby repeals this regulation.

WYOMING GAME AND FISH COMMISSION

RV.

Richard Klouda, President

Dated: April 22, 2014

# **DRAFT 12-22-13.1**

#### WYOMING GAME AND FISH COMMISSION

#### CHAPTER 24

# **MOUNTAIN GOAT HUNTING SEASONS**

and §23	Section 1. Authority. This regulation is promulgated by authority of W.S. §23-1-302, §23-1-703-2-104.
hunting Regulati	Section 2. Hunting Seasons Established. There shall be open seasons during 2013 for the of mountain goat as set forth in this Chapter and in accordance with Chapter 2, General Hunting on.
	Section 3. Regular Hunting Seasons.

(a) Hunt areas, season dates and limitations.

		Dates of Seasons		Limited			
Hunt Area	<del>Type</del>	Opens Closes		<del>Quota</del>	<b>Limitations</b>		
1	1	Sep. 1 Oct. 31		14	Limited quota licenses; any mountain goat		
					(10 resident, 4 nonresident)		
2	1	Sep. 1	Oct. 31	-8	Limited quota licenses; any mountain goat		
3	1	Sep. 1 Oct. 31		-6	Limited quota licenses; any mountain goat		
		_			(5 resident, 1 nonresident)		

Section 4. Special Archery Seasons. Hunt areas listed in this section shall have special archery hunting seasons during the dates and with limitations as specified in this section. Archers shall possess a limited quota mountain goat license in addition to an archery license in order to hunt mountain goat during any special archery season. Archers shall hunt only in the hunt area(s) and for the type of mountain goat as set forth by the limitations for their license as specified in Section 3 of this Chapter.

	Dates o	f Seasons	
Hunt Area	<del>Opens</del>	Closes	<del>Limitations</del>
1, 2, 3	Aug. 15	Aug. 31	Refer to Section 3 of this Chapter

# Section 5. Registration of Mountain Goat.

(a) Any person harvesting a mountain goat in Wyoming shall within fifteen (15) consecutive days
(a) They person harvesting a mountain goat in wyoning shan within inteen (15) consecutive days
following the harvest present the skull plate and horns for registration. Any person harvesting a mountain-
goat shall register the harvested mountain goat in person at one of the following Game and Fish-
Department Offices Monday through Friday, excluding legal holidays, 8:00 a.m. 5:00 p.m.

Game and Fish Department:		
Headquarters Casper Region	Cheyenne Casper	- <del>1(800) 842 1934</del> <del>1(800) 233 8544</del> 1(800) 654 1178
Cody Region Green River Region Jackson Region	<del>Cody</del> <del>Green River</del> <del>Jackson</del>	1(800) 654 1178 1(800) 843 8096 1(800) 423 4113
Lander Region Laramie Region	<del>Lander</del> <del>Laramie</del>	1(800) 654-7862 1(800) 843-2352
Pinedale Region Sheridan Region	<del>Pinedale</del> <del>Sheridan</del>	1(800) 452 9107 1(800) 331 9834

(b) Any person who makes a false statement on the registration form regarding the date the mountain goat was taken or the hunt area in which it was taken shall be in violation of this regulation.  Such violation shall be punishable as provided by Title 23, Wyoming Statutes, for violation of Commission regulations.
Section 6. Hunt Area Descriptions.
(a) Area and Number.
Area 1. Beartooth. Beginning where Wyoming Highway 120 crosses the Wyoming Montana state line; southerly along said highway to Wyoming Highway 296; northwesterly along said highway to the junction with U.S. Highway 212; northwesterly along said highway to the Wyoming Montana state line; easterly along said line to Wyoming Highway 120.
Area 2. Palisades. Beginning where Wyoming Highway 22 crosses the Snake River; southerly and westerly down said river to the Wyoming Idaho state line; northerly along said line to Wyoming Highway 22; easterly along said highway to the Snake River.
Area 3. North Absaroka. Beginning at the junction of U.S. Highway 14-16-20 and Wyoming Highway 120; westerly along U.S. Highway 14-16-20 to the Yellowstone National Park boundary; northerly along said boundary to the Wyoming Montana state line; easterly along said line to U.S. Highway 212; southeasterly along said highway to the junction with Wyoming Highway 296; southeasterly along said highway to Wyoming Highway 120; southerly along said highway to the junction of Wyoming Highway 120 and U.S. Highway 14-16-20.
Section 7. Savings Clause. If any provision of this regulation shall be held to be illegal or unconstitutional, such a ruling shall not affect other provisions of this regulation which can be given effect without the illegal or unconstitutional provision; and, to this end, the provisions of this regulation shall be severable.
WYOMING GAME AND FISH COMMISSION
— By:
Mike Healy, President

Dated: April 25, 2013

#### WYOMING GAME AND FISH COMMISSION

### **CHAPTER 39**

### EARLY MIGRATORY GAME BIRD HUNTING SEASONS

**Section 1. Authority.** This regulation is promulgated by authority of W.S. §23-1-302 and §23-2-105(d).

# Section 2. Hunting Regulations.

- (a) Federal Regulations. 16 USC 703-711 and 718a; 50 CFR 10, 50 CFR 20 revised as of October 1, 2013, which do not include any later amendments or editions of the incorporated matter, governing the hunting, taking and possession of migratory birds and migratory game birds, the requirement for a valid migratory bird hunting and conservation stamp and the requirement for state participation in the National Harvest Information Program are adopted as regulations of the Wyoming Game and Fish Commission. Violations of these federal statutes and regulations shall be violations of the Commission regulations. A copy of Title 50 of the Code of Federal Regulations can be viewed at Department Regional Offices.
- (i) Automatic loading, pump, or repeating shotguns shall be plugged to admit no more than one (1) shell in the chamber and two (2) shells in the magazine.
- (ii) Federal Migratory Bird Hunting and Conservation Stamp. A federal duck stamp is required for persons sixteen (16) years of age and older to hunt ducks, geese and mergansers, but a federal duck stamp is not required to hunt coots, sandhill cranes, crows, mourning doves, rail or snipe.
- (iii) National Migratory Bird Harvest Information Program. Each licensed hunter who hunts migratory game birds shall complete a current Wyoming validation for the National Harvest Information Program (HIP) and shall obtain a Wyoming HIP permit. This requirement also applies to holders of pioneer and lifetime hunting licenses. Each licensed hunter engaged in the act of hunting doves, ducks, geese, mergansers, coots, rails, cranes or snipe shall be in possession of a Wyoming HIP permit. Each person obtaining a HIP permit for the purpose set forth in this section shall validate the permit by signing the person's name in ink across the face of the permit. HIP permits expire on June 30 each year. HIP permits are not transferrable to other states. A separate validation is required from each state in which you hunt. Wyoming HIP permits shall be available only on the Department's website at <a href="http://wgfd.wyo.gov">http://wgfd.wyo.gov</a>.
- (b) Evidence of Species. One fully-feathered wing or the feathered head shall remain naturally attached to the carcass as a means of identification of migratory game birds, except mourning doves, in the field and while the birds are being transported.

### (c) Nontoxic Shot Restrictions.

- (i) No person shall hunt cranes, ducks, geese, mergansers or coots while possessing shot shells loaded with shot other than nontoxic shot. Nontoxic shot shall also be required when hunting any game with a shotgun on all of the lands in the Springer and Table Mountain Wildlife Habitat Management Areas and on all national wildlife refuges open for hunting.
- (d) Limited Quota Sandhill Crane Permits. Persons may apply for limited quota sandhill crane permits on the Department's website at <a href="http://wgfd.wyo.gov">http://wgfd.wyo.gov</a> between 8:00 a.m. July 1 and 12:00 midnight July 31, 2014. Party applications shall be accepted. Maximum party size shall be two (2). Party applications shall specify the same hunt area preference.

- (e) General Sandhill Crane Permits. Beginning in 2014, permits to hunt in the general sandhill crane season (Hunt Area 7) shall be available only on the Department's website at <a href="http://wgfd.wyo.gov">http://wgfd.wyo.gov</a>.
- (f) Species, Hunt Areas and Limitations, Season Dates, Shooting Hours, Closed Areas, and Bag Limit.
  - (i) Mourning Dove, Rail and Snipe Statewide

Species, Hunt Areas	Dates of Season		Shooting	Closed Areas Section 3	Bag Limit	
and Limitations	Opens	Closes	Hours	Subsections	Daily	Possession
MOURNING DOVE - STATEWIDE	Sep. 1	Nov. 9	See Sec. 4	b, d, e	15	45
SORA AND VIRGINIA RAIL - STATEWIDE	Sep. I	Nov. 9	See Sec. 4	b, d, e	25	75
SNIPE – STATEWIDE	Sep. I	Dec. 16	See Sec. 4	b, d, e a - after Nov. 21 c - after Nov. 14	8	24

(ii) Sandhill Crane – Central and Pacific Flyways (see Section 6 for hunt area descriptions)

Species, Hunt Areas	Permit Quota		f Season	Shooting Hours	Closed Areas Section 3 Subsections	Season Bag Limit
Hunt Area I – Limited quota permits; any sandhill crane	10	Opens Sep. I	Closes Sep. 8	See Sec. 4	Subsections	l l
Hunt Area 2 – Limited quota permits; any sandhill crane	10	Sep. 1	Sep. 8	See Sec. 4	е	1
Hunt Area 3 – Limited quota permits; any sandhill crane	35	Sep. 1	Sep. 8	See Sec. 4	d	1
Hunt Area 4 – Limited quota permits; any sandhill crane	50	Sep. 13	Oct. 5	See Sec. 4		1
Hunt Area 5 – Limited quota permits; any sandhill crane	5	Sep. 1	Sep. 8	See Sec. 4		1
Hunt Area 6 – Limited quota permits; any sandhill crane	50	Sep. 13	Oct. 5	See Sec. 4		1

GENERAL SANDHILL CRANE SEASON									
Species, Hunt Areas Dates of Se and Limitations Opens		f Season Closes	Shooting Hours	Closed Areas Section 3 Subsections	Ba; Daily	g Limits Possession			
Hunt Area 7 – Permit required, any sandhill crane	Sep. 13	Nov. 9	See Sec. 4	b	3	9			

# (iii) Early Canada Goose - Pacific Flyway

EARLY CANADA GO	OSE – ANY	CANADA	GOOSE OR	CACKLING GO	OSE	
Hunt Areas	Dates of Season Opens   Closes		Shooting Hours	Closed Areas Section 3 Subsections	Ba Daily	g Limit   Possession
Pacific Flyway – All counties except Teton County	Sep. 1	Sep. 8	See Sec. 4	d, e	2	6
Teton County	Sep. I	Sep. 8	See Sec. 4		3	9

- (g) Permits. All persons, regardless of age, hunting sandhill cranes shall possess a permit valid for the area in which they are hunting. No person shall apply for or receive more than one (1) limited quota permit to hunt sandhill cranes. A person may also obtain a permit valid for the general sandhill crane season in Hunt Area 7.
- (h) Tagging Sandhill Cranes. When a sandhill crane is killed under a limited quota permit, the permittee shall detach, sign and date the proper coupon and attach the coupon to the carcass before leaving the site of kill. The coupon shall remain on the crane carcass at all times until the meat undergoes processing, except that during transportation of the carcass the coupon may be removed to prevent its loss. If the coupon is removed for transportation of the carcass, it must be in possession of the person accompanying the carcass at all times. When dating a carcass coupon, the entire wedge or block shall be cut out for the date and the month of kill. The carcass coupon shall be attached to the carcass of a crane in such a manner as to be plainly visible. Sandhill cranes killed during the general crane season in Hunt Area 7 are not required to be tagged.

Section 3. Description of Closed Areas. The areas described in this Section shall be closed for the species and dates specified in the tables in Section 2.

# (a) Goshen County

- (i) Hawk Springs Reservoir. Beginning where the east fence of the Union Pacific Railroad right-of-way meets the south fence enclosing Hawk Springs Reservoir; due east along said fence to Goshen County Road 51; northerly along said road to the access road to the northeast dam of the reservoir; southwesterly along said road to the northeast dam and the fence enclosing the reservoir; northwesterly along said fence to the second gate; southwesterly from said gate to the northwest corner of the fence enclosing the reservoir; southerly along said fence to the beginning point.
- (ii) Springer Reservoir. Beginning on U.S. Highway 85 at the George Marlatt farmhouse; westerly along the fence between the farm land and the pasture land to the west end of the west pump lake and Bump-Sullivan ditch; southerly along said ditch to the Wyoming Game and Fish Department's Springer Wildlife Habitat Management Area (WHMA); westerly then southerly along the Springer WHMA boundary to Parking Area 3; southeasterly along the reservoir access road to the Game and Fish Department buildings; due south from said buildings across the Whispering Wings LLC property

to the Fulmer family trust pasture fence; westerly along said fence to Goshen County Road 37; southerly along said road to Goshen County Road 42; easterly along said road to U.S. Highway 85; northerly along said highway to the George Marlatt farmhouse. Also that portion of the Springer WHMA south of Goshen County Road 42.

- (iii) Pond No. I Table Mountain Wildlife Habitat Management Area. Pond No. I and adjacent lands as marked by colored signs and posts.
- (iv) Miller Lake (Glomill Reservoir). Miller Lake and all lands within three hundred (300) yards of the normal high water line.
- (v) North Platte River. That portion of the North Platte River and all lands within three hundred (300) yards of each bank of said river located between the two river crossings of Wyoming Highway 157.

### (b) Platte County

- (i) Festo Lake. Festo Lake and all lands within three hundred (300) yards of the normal high water line shall be closed to all migratory game bird hunting.
- (ii) Wheatland Reservoir No. I. Wheatland Reservoir No. I and all lands within three hundred (300) yards of the normal high water line and all Wheatland Irrigation District lands adjacent to the reservoir, in addition to those included in the three hundred (300) yard closure, shall be closed to hunting.

### (c) Fremont County

(i) Ocean Lake. The waters of Ocean Lake and the Wyoming Game and Fish Commission lands within approximately one-half (1/2) mile of the aeration system on the north side of the lake shall be closed to migratory game bird hunting beginning November 15 through December 31 and January I through March 10 of each year. Beginning December 15 through March 10, the area shall be closed to all human presence, except for Wyoming Game and Fish Department administrative access, within one-half (1/2) mile of the aerator on the ice and as marked by signs on Commisson lands around the aerator.

### (d) Sweetwater County

- (i) Eden Reservoir. Eden Reservoir and all lands within three hundred (300) yards of the normal high water line shall be closed to all migratory game bird hunting.
- (ii) Seedskadee National Wildlife Refuge. All lands within Seedskadee National Wildlife Refuge shall be closed to goose hunting during the early Canada goose season.

### (e) Lincoln County

- (i) Palisades Reservoir. Beginning at the junction of the McCoy Creek Road and U.S. Highway 89; northerly on U.S. Highway 89 for 1.6 miles to the Palisades Reservoir high water line; westerly along said high water line to the Wyoming-Idaho state line; southerly along said state line to the McCoy Creek Road; southeasterly along the McCoy Creek Road to U.S. Highway 89 shall be closed to all migratory game bird hunting.
- Section 4. Shooting Hours. Shooting hours for the hunting of all migratory game birds shall be from one-half (1/2) hour before sunrise to sunset as determined from the shooting hours table in this section.

(a) 2014 Shooting Hours Table. This table (including adjustments for daylight savings time) lists the official shooting hours (one-half (1/2) hour before sunrise to sunset) adopted by the Wyoming Game and Fish Commission for the taking of migratory game birds. (Do not use tables from other sources.)

ST = Starting Time QT = Quitting Time

	4.70	2	1 22					
		EA A	-	EA B		CA C	ARI	EA D
	ST	QT	ST	QT	ST	QT	ST	QT
<u>September</u>								
1-7	6:17	7:48	6:11	7:42	6:03	7:34	5:57	7:28
8-14	6:25	7:36	6:19	7:30	6:11	7:22	6:05	7:16
15-21	6:32	7:24	6:26	7:18	6:18	7:10	6:12	7:04
22-30	6:41	7:09	6:35	7:03	6:27	6:55	6:21	6:49
October		·		-				
1-7	6:50	6:55	6:44	6:49	6:36	6:41	6:30	6:35
8-14	6:58	6:43	6:52	6:37	6:44	6:29	6:38	6:23
15-21	7:06	6:32	7:00	6:26	6:52	6:18	6:46	6:12
22-31	7:17	6:19	7:11	6:13	7:03	6:05	6:57	5:59
November	11 to 100				iii	1		
1	7:24	6:12	7:18	6:06	7:10	5:58	7:04	5:52
*2-7	6:28	5:07	6:22	5:01	6:14	4:53	6:08	4:47
8-14	6:36	5:00	6:30	4:54	6:22	4:46	6:16	4:40
15-21	6:45	4:53	6:39	4:47	6:31	4:39	6:25	4:33
22-30	6:55	4:48	6:49	4:42	6:41	4:34	6:35	4:28
December	i ac	Det Titt	•					
1-7	7:03	4:45	6:57	4:39	6:49	4:31	6:43	4:25
8-16	7:11	4:45	7:03	4:39	6:57	4:31	6:51	4:25

<sup>\*</sup>Start Mountain Standard Time

AREA A - Lincoln, Sublette, Sweetwater, Teton, Uinta counties

AREA B - Big Horn, Fremont, Hot Springs, Park, Washakie counties

AREA C - Albany, Campbell, Carbon, Converse, Johnson, Natrona, Sheridan counties

AREA D - Crook, Goshen, Laramie, Niobrara, Platte, Weston counties

Section 5. Falconry Seasons. Migratory game birds may be taken by the use of falcons during the regular hunting season and special extended seasons in accordance with the limitations in this Section, 4, Section 3 and Section 2 (a), (b) and (g) and the closures identified in Section 2 (f). No person shall be in possession of any firearm while hunting with a falcon.

(a) Falconry Bag and Possession Limits. The daily bag limit shall not exceed three (3) migratory game birds in the aggregate nor shall the possession limit exceed nine (9) migratory game birds in the aggregate for falconry during the open hunting season or special extended falconry season. The falconry bag and possession limits are not in addition to the bag and possession limits listed in Section 2, Hunting Regulations.

FALCONRY					1400	
Species and Hunt Areas	Dates o	f Season   Closes	Open Hours	Closed Areas Section 3 Subsections		REGATE g Limit Possession
Mouming Doves - Statewide	Sep. I	Nov. 9	See Sec. 4	Limitations in effect in	3**	9**
Sora Rail, Virginia Rail and Snipe - Statewide	Sep. 1	Dec. 16		Sections 2 and 3 shall apply		
Dark Geese - Pacific Flyway	Sep. I	Sep. 8				

<sup>\*\*</sup>The daily bag and possession limits, singly or in the aggregate, may include any species and sex of ducks, geese, coots, mergansers, rail, snipe and mourning doves when seasons for those species are open.

# Section 6. Hunt Area Descriptions.

General and Limited Quota Sandhill Crane Areas.

- (i) Area I. All of the Bear River and Ham's Fork River drainages in Lincoln County.
- (ii) Area 2. All of the Salt River drainage in Lincoln County south of the McCoy Creek Road.
- (iii) Area 3. All lands within the Bureau of Reclamation's Eden Project in Sweetwater County.
- (iv) Area 4. All lands within the Bureau of Reclamation's Riverton and Boysen Unit boundaries; those lands within Boysen State Park south of Cottonwood Creek, west of Boysen Reservoir, and south of U.S. Highway 20-26; and all non-Indian owned fee title lands within the exterior boundaries of the Wind River Reservation, excluding those lands within Hot Springs County.
  - (v) Area 5. All of Uinta County.
  - (vi) Area 6. All of Big Horn, Hot Springs, Park and Washakie counties.
- (vii) Area 7. All of Campbell, Converse, Crook, Goshen, Laramie, Niobrara, Platte and Weston counties.

WYOMING GAME AND FISH COMMISSION

Richard Klouda, President

Dated: April 22, 2014

## **DRAFT 4-22-14.7**

#### WYOMING GAME AND FISH COMMISSION

#### **CHAPTER 39**

#### EARLY MIGRATORY GAME BIRD HUNTING SEASONS

Section 1. Authority. This regulation is promulgated by authority of W.S. §23-1-302 and §23-2-105(d). Section 2. Hunting Seasons Established. There shall be open seasons for the hunting of migratory game birds as set forth in this Chapter, and in accordance with Chapter 2, General Hunting-Regulation. This regulation shall remain in effect until modified or repealed by the Commission. Section 3. Definitions. For the purpose of this regulation, definitions shall be as set forth in Title-23, Wyoming Statutes and the Commission also adopts the following definitions: (a) "Central Flyway" means that portion of Wyoming east of the Continental Divide, excludingthe Great Divide Basin. (b) "Daily bag limit" means the maximum number of migratory game birds or waterfowl that may be legally taken in a single day. (c) "Federal Duck Stamp" means Federal Migratory Bird Hunting and Conservation Stamp. (d) "Migratory game bird" means all migratory game birds defined under federal law. (e) "Nontoxic shot" means steel or any other federally approved nontoxic shot. (f) "Pacific Flyway" means that portion of Wyoming west of the Continental Divide, including the Great Divide Basin. (g) "Possession limit" means the maximum number of migratory game birds or waterfowl that may be legally in possession. Migratory game birds in transit or storage shall be considered in possession. When a person hunts in more than one (1) state flyway or zone, the person's total possession limit shall not exceed the largest possession limit prescribed for any one of the states, flyways or zones in which the hunting takes place. (h) "Season limit" means the maximum number of migratory game birds or waterfowl that maybe legally taken during the entire season. (i) "Waterfowl" means ducks, geese, coots and mergansers. Section 42. Hunting Regulations. (a) Wounding and Retrieving. No person shall wound or kill any migratory game bird without making a reasonable effort to retrieve it and reduce it to possession. (ba) Federal Regulations. 16 USC 703-711 and 718a; 50 CFR 10, 50 CFR 20 revised as of October 1, 20122013, which do not include any later amendments or editions of the incorporated matter,

governing the hunting, taking and possession of migratory birds and migratory game birds, the requirement for a valid migratory bird hunting and conservation stamp and the requirement for state participation in the

National Harvest Information Program are adopted as regulations of the Wyoming Game and Fish Commission. Violations of these federal statutes and regulations shall be violations of the Commission regulations. A copy of Title 50 of the Code of Federal Regulations can be viewed at Department Regional Offices.

- (i) Automatic loading, pump, or repeating shotguns shall be plugged to admit no more than one (1) shell in the chamber and two (2) shells in the magazine.
- (ii) Federal Migratory Bird Hunting and Conservation Stamp. A federal duck stamp is required for persons sixteen (16) years of age and older to hunt ducks, geese and mergansers, but a federal duck stamp is not required to hunt coots, sandhill cranes, crows, mourning doves, rail or snipe.
- (iii) National Migratory Bird Harvest Information Program. Each licensed hunter who hunts migratory game birds shall complete a current Wyoming validation for the National Harvest Information Program (HIP) and shall obtain a Wyoming HIP permit. This requirement also applies to holders of pioneer and lifetime hunting licenses. Each licensed hunter engaged in the act of hunting doves, ducks, geese, mergansers, coots, rails, cranes or snipe shall be in possession of a Wyoming HIP permit. Each person obtaining a HIP permit for the purpose set forth in this section shall validate the permit by signing the person's name in ink across the face of the permit. HIP permits expire on June 30 each year. HIP permits are not transferrable to other states. A separate validation is required from each state in which you hunt. Beginning July 1, 2013, Wyoming HIP permits shall be available only on the Department's website at <a href="http://wgfd.wyo.gov">http://wgfd.wyo.gov</a>.
- $(e\underline{\mathbf{b}})$  Evidence of Species. One fully-feathered wing or the feathered head shall remain naturally attached to the carcass as a means of identification of migratory game birds, except mourning doves, in the field and while the birds are being transported.
  - (dc) Nontoxic Shot Restrictions.
- (i) Nontoxic Shot.—No person shall hunt cranes, ducks, geese, mergansers or coots while possessing shot shells loaded with shot other than nontoxic shot. Nontoxic shot shall also be required when hunting any game with a shotgun on all of the lands in the Springer and Table Mountain Wildlife Habitat Management Areas and on all national wildlife refuges open for hunting.
- (ed) Limited Quota Sandhill Crane Permits. Applications Persons may apply for limited quota sandhill crane permits shall be available at Wyoming Game and Fish Department Regional Offices and selected license selling agents in Bighorn, Fremont, Hot Springs, Lincoln, Park, Sublette, Sweetwater, and Washakie Counties. Application forms may also be downloaded from on the Department's website at <a href="http://wgfd.wyo.gov">http://wgfd.wyo.gov</a> between 8:00 a.m. July 1 and 12:00 midnight July 31, 2014. Party applications shall be accepted. Maximum party size shall be two (2). Party applications shall be in the same envelope and shall specify the same hunt area preference. Permit applications shall be submitted to: Wyoming Game and Fish Department, License Draw, 5400 Bishop Boulevard, Cheyenne, Wyoming 82006, between 8:00 a.m. July 1 and 5:00 p.m. July 31, 2013.
- (fe) General Sandhill Crane Permits. Applications for federal Beginning in 2014, permits to hunt in the general sandhill crane season (Hunt Area 7) shall be available at Wyoming Game and Fish-Department Regional Offices and selected license selling agents in Campbell, Converse, Crook, Goshen, Johnson, Laramie, Niobrara, Platte, Sheridan and Weston counties. Application forms may also bedownloaded from only on the Department's website at <a href="http://wgfd.wyo.gov.">http://wgfd.wyo.gov.</a>
- $(\underline{\mathfrak{s}}\underline{\mathbf{f}})$  Species, Hunt Areas and Limitations, Season Dates, Shooting Hours, Closed Areas, and Bag Limit.
  - (i) Mourning Doves, Rails and Snipe Statewide

MOURNING DOVES, 1	RAIL <del>S</del> ANI	SNIPE				
Species, Hunt Areas and Limitations	Dates of Season Opens   Closes		Shooting Hours	Closed Areas Section <u>53</u> Subsections	Bag Limit Daily   Possession	
MOURNING DOVE - STATEWIDE	Sep. 1	Nov. 9	See Sec. 64	b, d, e	15	<del>30<u>45</u></del>
SORA AND VIRGINIA RAIL - STATEWIDE	Sep. 1	Nov. 9	See Sec. 64	b, d, e	25	<del>25</del> 75
SNIPE – STATEWIDE	Sep. 1	Dec. 16	See Sec. 64	b, d, e a - after Nov. 21 c - after Nov. 14	8	<del>16<u>24</u></del>

(ii) Sandhill Crane – Central and Pacific Flyways (see Section  $\$\underline{6}$  for hunt area descriptions)

LIMITED QUOTA SAI	NDHILL	CRANE SI	EASONS			
Species, Hunt Areas and Limitations	Permit Quota	Dates of Opens	f Season Closes	Shooting Hours	Closed Areas Section 53 Subsections	Season Bag Limit
Hunt Area 1 – Limited quota permits; any sandhill crane	15 <u>10</u>	Sep. 1	Sep. 8	See Sec. <u>64</u>		1
Hunt Area 2 – Limited quota permits; any sandhill crane	10	Sep. 1	Sep. 8	See Sec. <u>64</u>	e	1
Hunt Area 3 – Limited quota permits; any sandhill crane	40 <u>35</u>	Sep. 1	Sep. 8	See Sec. <u>64</u>	d	1
Hunt Area 4 – Limited quota permits; any sandhill crane	55 <u>50</u>	Sep. 14 <u>13</u>	Oct. 6 <u>5</u>	See Sec. <u>64</u>		1
Hunt Area 5 – Limited quota permits; any sandhill crane	5	Sep. 1	Sep. 8	See Sec. <u>64</u>		1
Hunt Area 6 – Limited quota permits; any sandhill crane	<del>55</del> <u>50</u>	Sep. 14 <u>13</u>	Oct. 6 <u>5</u>	See Sec. <u>64</u>		1

GENERAL SANDHILI	CRANE S	EASON				
Species, Hunt Areas	Dates of	Season	Shooting	Closed Areas Section <u>53</u>	Baş	g Limits
and Limitations	Opens	Closes	Hours	Subsections	Daily	Possession
Hunt Area 7 – Permit	Sep.	Nov.	See Sec.	b	3	<u>69</u>
required, any sandhill	<u> 1413</u>	<del>10</del> 9	<u>64</u>			_
crane						

(iii) Early Canada Goose – Pacific Flyway

EARLY CANADA GO	OSE – ANY	CANADA	GOOSE OR	CACKLING GO	OSE	
	Dates of	f Season	Shooting	Closed Areas Section <u>53</u>	Ba	g Limit
Hunt Areas	Opens	Closes	Hours	Subsections	Daily	Possession
Pacific Flyway – All counties except Teton County	Sep. 1	Sep. 8	See Sec. 64	d, e	2	4 <u>6</u>
Teton County	Sep. 1	Sep. 8	See Sec. 6 <u>4</u>		3	<u>69</u>

- (hg) Permits. All persons, regardless of age, hunting sandhill cranes shall possess a permit valid for the area in which they are hunting. No person shall apply for or receive more than one (1) limited quota permit to hunt sandhill cranes. A person may also obtain a federal crane permit valid for the general sandhill crane season in Hunt Area 7.
- $(i\underline{h})$  Tagging Sandhill Cranes. When a sandhill crane is killed under a limited quota permit, the permittee shall detach, sign and date the proper coupon and attach the coupon to the carcass before leaving the site of kill. The coupon shall remain on the crane carcass at all times until the meat undergoes processing, except that during transportation of the carcass the coupon may be removed to prevent its loss. If the coupon is removed for transportation of the carcass, it must be in possession of the person accompanying the carcass at all times. When dating a carcass coupon, the entire wedge or block shall be cut out for the date and the month of kill. The carcass coupon shall be attached to the carcass of a crane in such a manner as to be plainly visible. Sandhill cranes killed during the general crane season in Hunt Area 7 are not required to be tagged.

Section 53. Description of Closed Areas. The areas described in this Section shall be closed for the species and dates specified in the tables in Section 42.

# (a) Goshen County

- (i) Hawk Springs Reservoir. Beginning where the east fence of the Union Pacific Railroad right-of-way meets the south fence enclosing Hawk Springs Reservoir; due east along said fence to Goshen County Road 51; northerly along said road to the access road to the northeast dam of the reservoir; southwesterly along said road to the northeast dam and the fence enclosing the reservoir; northwesterly along said fence to the second gate; southwesterly from said gate to the northwest corner of the fence enclosing the reservoir; southerly along said fence to the beginning point.
- (ii) Springer Reservoir. Beginning on U.S. Highway 85 at the George Marlatt farmhouse; westerly along the fence between the farm land and the pasture land to the west end of the west pump lake and Bump-Sullivan ditch; southerly along said ditch to the northwest corner of the Wyoming Game and Fish Department's Springer Wildlife Habitat Management Area (WHMA); westerly then southerly along the Springer WHMA boundary south of the to Parking Area 3; southeasterly along the reservoir access road to the Game and Fish Department buildings; due south from said buildings across the Whispering Wings LLC property to the Craig and Roberta-Fulmer family trust pasture fence; southerly and-westerly along said fence to the Yoder Bump Sullivan Road (Goshen County Road 37); southerly along said road to the county road (Goshen County Road 42); on the south boundary of the Springer WHMA; easterly along said road to U.S. Highway 85; northerly along said highway to the George Marlatt farmhouse. Also that portion of the Springer WHMA south of Goshen County Road 42.
- (iii) Pond No. 1 Table Mountain Wildlife Habitat Management Area. Pond No. 1 and adjacent lands as marked by colored signs and posts.

- (iv) Miller Lake (Glomill Reservoir). Miller Lake and all lands within three hundred (300) yards of the normal high water line.
- (v) North Platte River. That portion of the North Platte River and all lands within three hundred (300) yards of each bank of said river located between the two river crossings of Wyoming Highway 157.

## (b) Platte County

- (i) Festo Lake. Festo Lake and all lands within three hundred (300) yards of the normal high water line shall be closed to all migratory game bird hunting.
- (ii) Wheatland Reservoir No. 1. Wheatland Reservoir No. 1 and all lands within three hundred (300) yards of the normal high water line and all Wheatland Irrigation District lands adjacent to the reservoir, in addition to those included in the three hundred (300) yard closure, shall be closed to hunting.

# (c) Fremont County

(i) Ocean Lake. The waters of Ocean Lake and the Wyoming Game and Fish Commission lands within approximately one-half (1/2) mile of the aeration system on the north side of the lake shall be closed to migratory game bird hunting beginning November 15 through December 31 and January 1 through March 10 of each year. Beginning December 15 through March 10, the area shall be closed to all human presence, except for Wyoming Game and Fish Department administrative access, within one-half (1/2) mile of the aerator on the ice and as marked by signs on Wyoming Game and Fish-Commisson lands around the aerator.

#### (d) Sweetwater County

- (i) Eden Reservoir. Eden Reservoir and all lands within three hundred (300) yards of the normal high water line shall be closed to all migratory game bird hunting.
- (ii) Seedskadee National Wildlife Refuge. All lands within Seedskadee National Wildlife Refuge shall be closed to goose hunting during the early Canada goose season.

#### (e) Lincoln County

- (i) Palisades Reservoir. Beginning at the junction of the McCoy Creek Road and U.S. Highway 89; northerly on U.S. Highway 89 for 1.6 miles to the Palisades Reservoir high water line; westerly along said high water line to the Wyoming-Idaho state line; southerly along said state line to the McCoy Creek Road; southeasterly along the McCoy Creek Road to U.S. Highway 89 shall be closed to all migratory game bird hunting.
- Section 64. Shooting Hours. Shooting hours for the hunting of all migratory game birds shall be from one-half (1/2) hour before sunrise to sunset as determined from the shooting hours table in this section.
- (a) 20132014 Shooting Hours Table. This table (including adjustments for daylight savings time) lists the official shooting hours (one-half (1/2) hour before sunrise to sunset) adopted by the Wyoming Game and Fish Commission for the taking of migratory game birds. (Do not use tables from other sources.)

 $ST = Starting Time \qquad QT = Quitting Time$ 

AREA A	AREA B	AREA C	AREA D

	ST	QT	ST	QT	ST	QT	ST	QT
<u>September</u>								
1-7	6:17	7:48	6:11	7:42	6:03	7:34	5:57	7:28
8-14	6:25	7:36	6:19	7:30	6:11	7:22	6:05	7:16
15-21	6: <del>33</del> <u>32</u>	7: <del>23</del> <b>24</b>	6: <del>27</del> 26	7: <del>17</del> 18	6: <del>19</del> 18	7: <del>09</del> 10	6: <del>13</del> 12	7: <del>03</del> <b>04</b>
22-30	6:41	7: <del>08</del> <b>09</b>	6:35	7: <del>02</del> 03	6:27	6: <del>54</del> <u>55</u>	6:21	6:48 <b>49</b>
<u>October</u>								
1-7	6:50	6:55	6:44	6:49	6:36	6:41	6:30	6:35
8-14	6:58	6:43	6:52	6:37	6:44	6:29	6:38	6:23
15-21	7: <del>07</del> 06	6: <del>31</del> <u>32</u>	7: <del>01</del> 00	6: <del>25</del> 26	6: <del>53</del> <b>52</b>	6: <del>17</del> 18	6:47 <u>46</u>	6: <del>11</del> 12
22-31	7:17	6: <del>18</del> 19	7:11	6: <del>12</del> 13	7:03	6: <del>04</del> 05	6:57	5: <del>58<b>59</b></del>
November								
1-2	7: <del>25</del> 24	6: <del>11</del> 12	7: <del>19</del> 18	6: <del>05</del> 06	7: <del>11</del> 10	5: <del>57</del> <b>58</b>	7: <del>05</del> 04	5: <del>51</del> 52
* <b>32</b> -7	6: <del>29</del> 28	5: <del>06</del> 07	6: <del>23</del> 22	5: <del>00</del> 01	6: <del>15</del> 14	4: <del>52</del> <u>53</u>	6: <del>09</del> 08	4: <del>46</del> 47
8-14	6: <del>37</del> <u>36</u>	5:00	6: <del>31</del> 30	4:54	6: <del>23</del> 22	4:46	6: <del>17</del> 16	4:40
15-21	6:45	4:53	6:39	4:47	6:31	4:39	6:25	4:33
22-30	6:55	4:48	6:49	4:42	6:41	4:34	6:35	4:28
December								
1-7	7: <del>04</del> 03	4:45	6: <del>58</del> <u>57</u>	4:39	6: <del>50</del> <b>49</b>	4:31	6:44 <u>43</u>	4:25
8-16	7:11	4:45	7:03	4:39	6:57	4:31	6:51	4:25

<sup>\*</sup>Start Mountain Standard Time

AREA A - Lincoln, Sublette, Sweetwater, Teton, Uinta counties

AREA B - Big Horn, Fremont, Hot Springs, Park, Washakie counties

AREA C - Albany, Campbell, Carbon, Converse, Johnson, Natrona, Sheridan counties

AREA D - Crook, Goshen, Laramie, Niobrara, Platte, Weston counties

Section 75. Falconry Seasons. Migratory game birds may be taken by the use of falcons in the possession of properly licensed falconers during the regular hunting season and special extended seasons in accordance with the limitations in this Section, Section 64, Section 53 and Section 42 (a), (b), (c) and (hg) and the closures identified in Section 42 (gf). No person shall be in possession of any firearm while hunting with a falcon.

(a) Falconry Bag and Possession Limits. The daily bag limit shall not exceed three (3) migratory game birds in the aggregate nor shall the possession limit exceed  $\frac{1}{2}$  migratory game birds in the aggregate for falconry during the open hunting season or special extended falconry season. The falconry bag and possession limits are not in addition to the bag and possession limits listed in Section 42, Hunting Regulations.

FALCONRY				
			Closed Areas	AGGREGATE
Species and	Dates of Season	Open	Section <u>53</u>	Bag Limit

Hunt Areas	Opens	Closes	Hours	Subsections	Daily	Possession
Mourning Doves -	Sep. 1	Nov. 9	See Sec.	Limitations in	3**	<del>6</del> 9**
Statewide			<u>64</u>	effect in		
Sora Rail, Virginia Rail	Sep. 1	Dec. 16		Sections 42 and		
and Snipe - Statewide				53 shall apply		
Dark Geese - Pacific	Sep. 1	Sep. 8				
Flyway						

<sup>\*\*</sup>The daily bag and possession limits, singly or in the aggregate, may include any species and sex of ducks, geese, coots, mergansers, rail, snipe and mourning doves when seasons for those species are open.

# Section 86. Hunt Area Descriptions.

General and Limited Quota Sandhill Crane Areas.

- (i) Area 1. All of the Bear River and Ham's Fork River drainages in Lincoln County.
- (ii) Area 2. All of the Salt River drainage in Lincoln County south of the McCoy Creek Road.
- (iii) Area 3. All lands within the Bureau of Reclamation's Eden Project in Sweetwater County.
- (iv) Area 4. All lands within the Bureau of Reclamation's Riverton and Boysen Unit boundaries; those lands within Boysen State Park south of Cottonwood Creek, west of Boysen Reservoir, and south of U.S. Highway 20-26; and all non-Indian owned fee title lands within the exterior boundaries of the Wind River Reservation, excluding those lands within Hot Springs County.
  - (v) Area 5. All of Uinta County.
  - (vi) Area 6. All of Big Horn, Hot Springs, Park and Washakie counties.
- (vii) Area 7. All of Campbell, Converse, Crook, Goshen, Laramie, Niobrara, Platte and Weston counties.; that portion of Johnson County east of Interstate Highway 25 from the Natrona County-line north to Interstate Highway 90 and east of Interstate Highway 90 from the intersection with Interstate Highway 25 to the Sheridan County line; and that portion of Sheridan County east of Interstate Highway 90.

Section 9. Savings Clause. If any provision of this regulation shall be held to be illegal or unconstitutional, such a ruling shall not affect other provisions of this regulation which can be given effect without the illegal or unconstitutional provision; and, to this end, the provisions of this regulation shall be severable.

WYOMING GAME AND FISH COMMISSION
By: Mike HealyRichard Klouda, President

Dated: April 25, 2013 22, 2014

### WYOMING GAME AND FISH COMMISSION

#### **CHAPTER 48**

#### LIGHT GOOSE CONSERVATION ORDER

Section 1. Authority. This regulation is promulgated by authority of W.S. §23-1-302(xxii).

Section 2. Definitions. For the purpose of this regulation, definitions shall be as set forth in Title 23, Wyoming Statutes, and the Commission also adopts the following definitions:

- (a) "Conservation Order" means an action to reduce the mid-continent population of light geese, which is promulgated in accordance with 50 CFR 20.21 and 50 CFR 21.60, revised as of October 1, 2013, which does not include any later amendments or editions of the incorporated matter. A copy of Title 50 of the Code of Federal Regulations can be viewed at Department Regional Offices.
  - (b) "Dark geese" means Canada goose, cackling goose, white-fronted goose and brant.
  - (c) "Light geese" means snow goose, blue goose and Ross' goose.

## Section 3. Licensing, Permitting and Reporting Requirements.

- (a) Wyoming Game Bird License and Conservation Stamp Requirement. Each person who takes or attempts to take any light geese under the authority of this regulation shall have in possession a valid Wyoming game bird license and a valid Wyoming conservation stamp (except as otherwise exempted by State statute).
- (b) Conservation Order Special Management Permit. A Conservation Order Special Management Permit shall be in possession of any person participating in the light goose conservation order and shall be immediately produced for inspection upon request of any authorized Department representative. The Conservation Order Special Management Permit shall be validated by signing the person's name in ink across the face of the permit. Conservation Order Special Management Permits may be purchased online from the Department's website at http://wgfd.wyo.gov.
- (c) Reporting Requirements. Any person who obtains a Conservation Order Special Management Permit shall accurately complete the online survey at the web address provided on the permit no later than April 24, 2015. The survey shall be completed whether the person participated in the conservation order or not. Persons without Internet access shall be sent a postage-paid survey card by mail to the address the person provides at the time the Conservation Order Special Management Permit is purchased. The card shall be completed and returned to the Headquarters Office in Cheyenne no later than April 24, 2015.
- (d) Persons are not required to possess a Federal Migratory Bird Hunting and Conservation Stamp (duck stamp) or Harvest Information Program (HIP) Permit in order to participate in the light goose conservation order.

### Section 4. Conservation Order Regulations.

(a) Federal Regulations. 16 U.S.C. 703-712; 16 U.C. 742 a-j; Pub. L. 106-108; Pub. L. 95-616; 92 Stat. 3112 (16 U.S.C. 712(2)); and 50 CFR 20 and 21, revised as of October 1, 2013, which do not include any later amendments or editions of the incorporated matter, governing the taking and possession of migratory birds and migratory game birds, and the conservation order for mid-continent light geese, are adopted as regulations of the Wyoming Game and Fish Commission; except, those portions of 50 CFR 20 and 21, revised as of October 1, 2013, which allow the use of unplugged shotguns during the conservation

order are not adopted as regulations of the Commission. Violations of these federal statutes and regulations shall be violations of the Commission regulations. A copy of Title 50 of the Code of Federal Regulations can be viewed at Department Regional Offices.

- (i) Shotguns shall be the only weapons that can be used to take light geese. Shotguns larger than ten (10) gauge shall not be legal for the take of light geese in Wyoming during the conservation order for mid-continent light geese. Automatic loading, pump, or repeating shotguns shall be plugged to admit no more than one (1) shell in the chamber and two (2) shells in the magazine.
- (ii) Recorded or electrically amplified bird calls or sounds, or imitations thereof may be used to take light geese during the dates of the light goose conservation order.
- (b) Evidence of Species. One fully feathered wing or the feathered head shall remain naturally attached to the carcass as a means of identification of all light geese in the field and while the birds are being transported.
  - (c) Nontoxic Shot Restrictions.
- (i) No person shall take light geese while possessing shot shells loaded with shot other than nontoxic shot. Nontoxic shot shall also be required when hunting any game with a shotgun on all of the lands in the Springer and Table Mountain Wildlife Habitat Management Areas and on all national wildlife refuges open for hunting.
- (d) Species and Hunt Areas, Conservation Order Dates, Shooting Hours, Closed Areas, Bag Limit.
- (i) The Central Flyway portion of Wyoming, excluding the closed areas listed in Section 5, is open during the conservation order for mid-continent light geese. The Central Flyway is that portion of Wyoming east of the Continental Divide, excluding the Great Divide Basin. Please refer to the Wyoming Waterfowl Flyway Areas Map in Chapter 14, Late Migratory Game Bird Hunting Seasons.

LIGHT GO	OSE CONS	<b>ERVATION</b>	ORDER, CENT	RAL FLYWAY		
Species and Hunt Areas		tes of ation Order Closes	Shooting Hours	Closed Areas Section 5 Subsections	Bag Limit Daily Possession	
LIGHT GEESE Central Flyway	Feb. 23	Apr. 12	See Sec. 6	a(i), a(ii), b, c, d a(iii) after March 20	20	Unrestricted

(ii) Those areas within the boundaries of the Bump-Sullivan Managed Goose Hunt, including Bump-Sullivan Reservoir, shall be open to the taking of light geese during the light goose conservation order. Pits/blinds shall be occupied on a first-come, first-served basis and shall not be claimed or reserved by leaving personal belongings, including decoys, unattended at the pit/blind at any time. Conservation order participants are not required to possess a Bump-Sullivan managed goose hunt permit or a goose special management registration nor are they required to hunt from a pit/blind during the light goose conservation order.

Section 5. Description of Closed Areas. Except as otherwise noted, the areas described in this Section shall be closed for the species and dates specified in the table in Section 4.

### (a) Goshen County

- (i) Springer Reservoir. Beginning on U.S. Highway 85 at the George Marlatt farmhouse; westerly along the fence between the farm land and the pasture land to the west end of the west pump lake and Bump-Sullivan ditch; southerly along said ditch to the Wyoming Game and Fish Department's Springer Wildlife Habitat Management Area (WHMA); westerly then southerly along the Springer WHMA boundary to Parking Area 3; southeasterly along the reservoir access road to the Game and Fish Department buildings; due south from said buildings across the Whispering Wings LLC property to the Fulmer family trust pasture fence; westerly along said fence to Goshen County Road 37; southerly along said road to Goshen County Road 42; easterly along said road to U.S. Highway 85; northerly along said highway to the George Marlatt farmhouse.
- (ii) Pond No. I Table Mountain Wildlife Habitat Management Area. Pond No. 1 and adjacent lands as marked by colored signs and posts.
- (iii) Table Mountain Wildlife Habitat Management Area. All of Table Mountain Wildlife Habitat Management Area shall be closed to the taking of light geese after March 20.

# (b) Platte County

- (i) Festo Lake. Festo Lake and all lands within three hundred (300) yards of the normal high water line shall be closed to all migratory game bird hunting.
- (ii) Wheatland Reservoir No. 1. Wheatland Reservoir No. 1 and all lands within three hundred (300) yards of the normal high water line. All Wheatland Irrigation District lands adjacent to the reservoir, in addition to those included in the three hundred (300) yard closure, shall be closed to hunting.

# (c) Fremont County

(i) Ocean Lake. The waters of Ocean Lake and the Wyoming Game and Fish Commission lands within approximately one-half (1/2) mile of the aeration system on the north side of the lake shall be closed to migratory game bird hunting beginning November 15 through December 31 and January I through March 10 of each year. Beginning December 15 through March 10, the area shall be closed to all human presence, except for Wyoming Game and Fish Department administrative access, within one-half (1/2) mile of the aerator on the ice and as marked by signs on Commission lands around the aerator.

# (d) Pacific Flyway

- (i) The entire Pacific Flyway portion of Wyoming shall be closed to the taking of light geese during the conservation order for light geese. The Pacific Flyway is that portion of Wyoming west of the Continental Divide, including the Great Divide Basin. Please refer to the Wyoming Waterfowl Flyway Areas Map in Chapter 14, Late Migratory Game Bird Hunting Seasons.
- Section 6. Conservation Order Shooting Hours. Shooting hours for taking light geese during the light goose conservation order shall be from one-half (1/2) hour before sunrise to one-half (1/2) hour after sunset as determined from the shooting hours table in this section.
- 2015 Conservation Order Shooting Hours Table. This table (including adjustments for daylight savings time) lists the official shooting hours (one-half (1/2) hour before sunrise to one-half (1/2) hour after sunset) adopted by the Wyoming Game and Fish Commission for taking light geese during the light goose conservation order. (Do not use tables from other sources.)

ST = Starting Time QT = Quitting Time

1	AREA B		AREA C		AREA D	
	ST	QT	ST	QT	ST	QT
February						
23-28	6:25	6:28	6:17	6:20	6:11	6:14
March						
1-7	6:14	6:36	6:06	6:28	6:00	6:22
*8-14	7:03	7:45	6:55	7:37	6:49	7:31
15-21	6:50	7:53	6:42	7:45	6:36	7:39
22-31	6:35	8:03	6:27	7:55	6:21	7:49
April						
1-7	6:21	8:13	6:13	8:05	6:07	7:59
8-12	6:10	8:20	6:02	8:12	5:56	8:06

<sup>\*</sup>Start Daylight Savings Time

AREA B - Big Horn, Fremont, Hot Springs, Park, Washakie Counties

AREA C - Albany, Campbell, Carbon, Converse, Johnson, Natrona, Sheridan Counties

AREA D - Crook, Goshen, Laramie, Niobrara, Platte, Weston Counties

WYOMING GAME AND FISH COMMISSION

By:

Richard Klouda, Presiden

Dated: April 22, 2014

### **DRAFT 4-22-14.7**

#### WYOMING GAME AND FISH COMMISSION

#### **CHAPTER 48**

#### LIGHT GOOSE CONSERVATION ORDER

Section 1. Authority. This regulation is promulgated by authority of W.S. §23-1-302(xxii).

Section 2. Hunting Seasons Established. There shall be an open season for the take of light geese as set forth in this Chapter, and in accordance with Chapter 2, General Hunting Regulation. This regulation shall remain in effect until modified or repealed by the Commission.

Title 23, Wyoming Statutes, and the Commission also adopts the following definitions:

- Section 32. Definitions. For the purpose of this regulation, definitions shall be as set forth in (a) "Adult" means a person eighteen (18) years of age or older. (b) "Central Flyway" means that portion of Wyoming east of the Continental Divide, excluding the Great Divide Basin. (ea) "Conservation Order" means an action to reduce the mid-continent population of light geese, which is promulgated in accordance with 50 CFR 20.21 and 50 CFR 21.60, revised as of October 1, 20122013, which does not include any later amendments or editions of the incorporated matter. A copy of Title 50 of the Code of Federal Regulations can be viewed at Department Regional Offices. (d) "Daily bag limit" means the maximum number of migratory game birds or waterfowl that may be legally taken in a single day. (eb) "Dark geese" means Canada goose, cackling goose, white-fronted goose and brant. (f) "Federal Duck Stamp" means Federal Migratory Bird Hunting and Conservation Stamp. (£c) "Light geese" means snow goose, blue goose and Ross' goose. (h) "Migratory game bird" means all migratory game birds defined under federal law. (i) "Nontoxic shot" means steel or any other federally approved nontoxic shot.
- (i) "Pacific Flyway" means that portion of Wyoming west of the Continental Divide, including the Great Divide Basin.
- (k) "Possession limit" means the maximum number of migratory game birds or waterfowl that may be legally in possession. Migratory birds in transit or storage shall be considered in possession. When a person hunts in more than one (1) state, flyway or zone, the person's total possession limit shall not exceed the largest possession limit prescribed for any one of the states, flyways or zones in which the hunting takes place.
- (1) "Waterfowl" means ducks, geese, coots and mergansers.

Section 43. Licensing, Permitting and Reporting Requirements.

- (a) Wyoming Game Bird License and Conservation Stamp Requirement. Each person who takes or attempts to take any light geese under the authority of this regulation shall have in possession a valid Wyoming game bird license and a valid Wyoming conservation stamp (except as otherwise exempted by State statute).
- (b) Conservation Order Special Management Permit. A Conservation Order Special Management Permit shall be in possession of any person participating in the light goose conservation order and shall be immediately produced for inspection upon request of any authorized Department representative. The Conservation Order Special Management Permit shall be validated by signing the person's name in ink across the face of the permit. Conservation Order Special Management Permits may be purchased online from the Department's website at <a href="http://wgfd.wyo.gov">http://wgfd.wyo.gov</a>. Conservation Order Permits shall also be available from the Laramie and Casper Regional Offices, the Department's Headquarters Office in Cheyenne and at designated license selling agents.

Persons without Internet access can request an application to purchase a Conservation Order Permit by mail by calling 1-800-842-1934 from in state, 1-307-777-4600 from out-of-state.

- (c) Reporting Requirements. Any person who obtains a Conservation Order Special Management Permit shall accurately complete the online survey at the web address provided on the permit no later than April 18, 201324, 2015. The survey shall be completed whether the person participated in the conservation order or not. Persons without Internet access shall be sent a postage-paid survey card by mail to the address the person provides at the time the Conservation Order Special Management Permit is purchased. The card shall be completed and returned to the Cheyenne-Headquarters Office in Cheyenne no later than April 18, 201324, 2015.
- (d) Persons are not required to possess a Federal Migratory Bird Hunting and Conservation Stamp (duck stamp) or Harvest Information Program (HIP) Permit in order to participate in the light goose conservation order.

#### Section 54. Conservation Order Regulations.

- (a) Wounding and Retrieving. No person shall wound or kill any migratory game bird without making a reasonable effort to retrieve it and reduce it to possession.
- (ba) Federal Regulations. 16 U.S.C. 703-712; 16 U.C. 742 a-j; Pub. L. 106-108; Pub. L. 95-616; 92 Stat. 3112 (16 U.S.C. 712(2)); and 50 CFR 20 and 21, revised as of October 1, 20112013, which do not include any later amendments or editions of the incorporated matter, governing the taking and possession of migratory birds and migratory game birds, and the conservation order for mid-continent light geese, are adopted as regulations of the Wyoming Game and Fish Commission; except, those portions of 50 CFR 20 and 21, revised as of October 1, 20112013, which allow the use of unplugged shotguns during the conservation order are not adopted as regulations of the Commission. Violations of these federal statutes and regulations shall be violations of the Commission regulations. A copy of Title 50 of the Code of Federal Regulations can be viewed at Department Regional Offices.
- (i) Shotguns shall be the only weapons that can be used to take light geese. Shotguns larger than ten (10) gauge shall not be legal for the take of light geese in Wyoming during the conservation order for mid-continent light geese. Automatic loading, pump, or repeating shotguns shall be plugged to admit no more than one (1) shell in the chamber and two (2) shells in the magazine.
- (ii) Recorded or electrically amplified bird calls or sounds, or imitations thereof may be used to take light geese during the dates of the light goose conservation order.

(e<u>b</u>) Evidence of Species. One fully feathered wing or the feathered head shall remain naturally attached to the carcass as a means of identification of all light geese in the field and while the birds are being transported.

## (dc) Nontoxic Shot Restrictions.

- (i) Nontoxic Shot.—No person shall take light geese while possessing shot shells loaded with shot other than nontoxic shot. Nontoxic shot shall also be required when hunting any game with a shotgun on all of the lands in the Springer and Table Mountain Wildlife Habitat Management Areas and on all national wildlife refuges open for hunting.
- $(\underline{e}\underline{d})$  Species and Hunt Areas, Conservation Order Dates, Shooting Hours, Closed Areas, Bag Limit.
- (i) The Central Flyway portion of Wyoming, excluding the closed areas listed in Section 65, is open during the conservation order for mid-continent light geese. The Central Flyway is that portion of Wyoming east of the Continental Divide, excluding the Great Divide Basin. Please refer to the Wyoming Waterfowl Flyway Areas Map in Chapter 14, Late Migratory Game Bird Hunting Seasons.

LIGHT GOOSE CONSERVATION ORDER, CENTRAL FLYWAY						
Species	Dates of			Closed Areas		
and Hunt	<b>Conservation Order</b>		Shooting	Section 65	Bag Limit	
Areas	Opens	Closes	Hours	Subsections	Daily	Possession
LIGHT	Feb. 2423	Apr. 6 <u>12</u>	See Sec. 7 <u>6</u>	a(i), a(ii), b, c, d	20	Unrestricted
GEESE				a(iii) after March		
Central				20		
Flyway						

(ii) Those areas within the boundaries of the Bump-Sullivan Managed Goose Hunt, including Bump-Sullivan Reservoir, shall be open to the taking of light geese during the light goose conservation order. Pits/blinds shall be occupied on a first-come, first-served basis and shall not be claimed or reserved by leaving personal belongings, including decoys, unattended at the pit/blind at any time. Conservation order participants are not required to possess a Bump-Sullivan managed goose hunt permit or a goose special management registration nor are they required to hunt from a pit/blind during the light goose conservation order.

**Section 65. Description of Closed Areas.** Except as otherwise noted, the areas described in this Section shall be closed for the species and dates specified in the table in Section 54.

# (a) Goshen County

(i) Springer Reservoir. Beginning on U.S. Highway 85 at the George Marlatt farmhouse; westerly along the fence between the farm land and the pasture land to the west end of the west pump lake and Bump-Sullivan ditch; southerly along said ditch to the northwest corner of the Wyoming Game and Fish Department's Springer Wildlife Habitat Management Area (WHMA); westerly then southerly along the Springer WHMA boundary to Parking Area 3; south of southeasterly along the reservoir access road to the Game and Fish Department buildings; due south from said buildings across the Whispering Wings LLC property to the Craig and Roberta-Fulmer family trust pasture fence; southerly and westerly along said fence to the Yoder Bump Sullivan Road (Goshen County Road 37); southerly along said road to the county road (Goshen County Road 42); on the south boundary of the Springer WHMA; easterly along said road to U.S. Highway 85; northerly along said highway to the George Marlatt farmhouse.

- (ii) Pond No. 1 Table Mountain Wildlife Habitat Management Area. Pond No. 1 and adjacent lands as marked by colored signs and posts.
- (iii) Table Mountain Wildlife Habitat Management Area. All of Table Mountain Wildlife Habitat Management Area shall be closed to the taking of light geese after March 20.

### (b) Platte County

- (i) Festo Lake. Festo Lake and all lands within three hundred (300) yards of the normal high water line shall be closed to all migratory game bird hunting.
- (ii) Wheatland Reservoir No. 1. Wheatland Reservoir No. 1 and all lands within three hundred (300) yards of the normal high water line. All Wheatland Irrigation District lands adjacent to the reservoir, in addition to those included in the three hundred (300) yard closure, shall be closed to hunting.

### (c) Fremont County

(i) Ocean Lake. The waters of Ocean Lake and the Wyoming Game and Fish Department Commission lands within approximately one-half (1/2) mile of the aeration system on the north side of the lake shall be closed to migratory game bird hunting beginning November 15 through December 31 and January 1 through March 10 of each year. Beginning December 15 through March 10, the area shall be closed to all human presence, except for Wyoming Game and Fish Department administrative access, within one-half (1/2) mile of the aerator on the ice and as marked by signs on Wyoming Game and Fish Commission lands around the aerator.

### (d) Pacific Flyway

(i) The entire Pacific Flyway portion of Wyoming shall be closed to the taking of light geese during the conservation order for light geese. The Pacific Flyway is that portion of Wyoming west of the Continental Divide, including the Great Divide Basin. Please refer to the Wyoming Waterfowl Flyway Areas Map in Chapter 14, Late Migratory Game Bird Hunting Seasons.

Section 76. Conservation Order Shooting Hours. Shooting hours for taking light geese during the light goose conservation order shall be from one-half (1/2) hour before sunrise to one-half (1/2) hour after sunset as determined from the shooting hours table in this section.

20132015 Conservation Order Shooting Hours Table. This table (including adjustments for daylight savings time) lists the official shooting hours (one-half (1/2) hour before sunrise to one-half (1/2) hour after sunset) adopted by the Wyoming Game and Fish Commission for taking light geese during the light goose conservation order. (Do not use tables from other sources.)

ST = Starting Time	QT = Quitting Time
--------------------	--------------------

	AREA B		AREA C		AREA D	
	ST	QT	ST	QT	ST	QT
<b>February</b>						
<del>24</del> <b>23</b> -28	6: <del>24</del> 25	6: <del>29</del> 28	6: <del>16</del> 17	6: <del>21</del> 20	6: <del>10</del> 11	6: <del>15</del> 14
March						
1- <del>8</del> 7	6: <del>13</del> 14	6: <del>37</del> <u>36</u>	6: <del>05</del> 06	6: <del>29</del> 28	<del>5:59</del> 6:00	6: <del>23</del> 22
* <del>9</del> <b>8</b> -14	7: <del>01</del> 03	7:46 <u>45</u>	6: <del>53</del> <u>55</u>	7: <del>38</del> <b>37</b>	6:4 <b>749</b>	7: <del>32</del> 31
15-21	6:50	7:53	6:42	7:45	6:36	7:39
22-31	6:35	8:03	6:27	7:55	6:21	7:49
April						
1- <del>6</del> <u>7</u>	6:21	8:13	6:13	8:05	6:07	7:59

<sup>\*</sup>Start Daylight Savings Time

AREA B – Big Horn, Fremont, Hot Springs, Park, Washakie Counties

AREA C - Albany, Campbell, Carbon, Converse, Johnson, Natrona, Sheridan Counties

AREA D – Crook, Goshen, Laramie, Niobrara, Platte, Weston Counties

Section 8. Savings Clause. If any provision of this regulation shall be held to be illegal or unconstitutional, such a ruling shall not affect other provisions of this regulation which can be given effect without the illegal or unconstitutional provision; and, to this end, the provisions of this regulation shall be severable.

WYOMING GAME AND FISH COMMISSION

By:	
•	Mike HealyRichard Klouda, President

Dated: April 25, 201322, 2014